District.1
1625 N. French Dr., Hobbs, NM 88240
Phone: (575) 393-6161 Fax: (575) 393-0720
District.11
811 S. Fist St., Artesia, NM 88210
Phone: (575) 748-1283, Fax: (575) 748-9720
District.11
1000 Rio Brazos Road, Artee, NM 87410
Phone: (505) 334-6178 Fax: (505) 334-6170
District.1V

1220 S. St. Francis Dr., Santa Fe, NM 87505 Phone: (505) 476-3460 Fax: (505) 476-3462 State of New Mexico

Energy, Minerals & Natural Resources Department OIL CONSERVATION DIVISION

1220 South St. Francis Dr. Santa Fe, NM 87505

HOBBS OCD

Form C-102

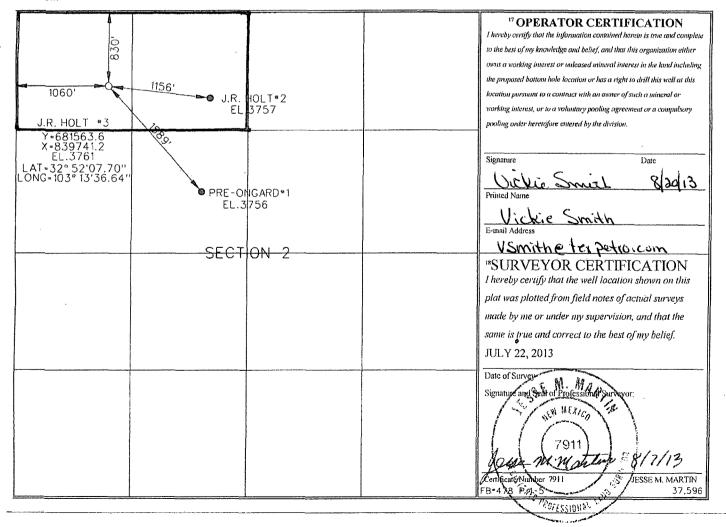
Revised August 1, 2011

SEP 17 District Office

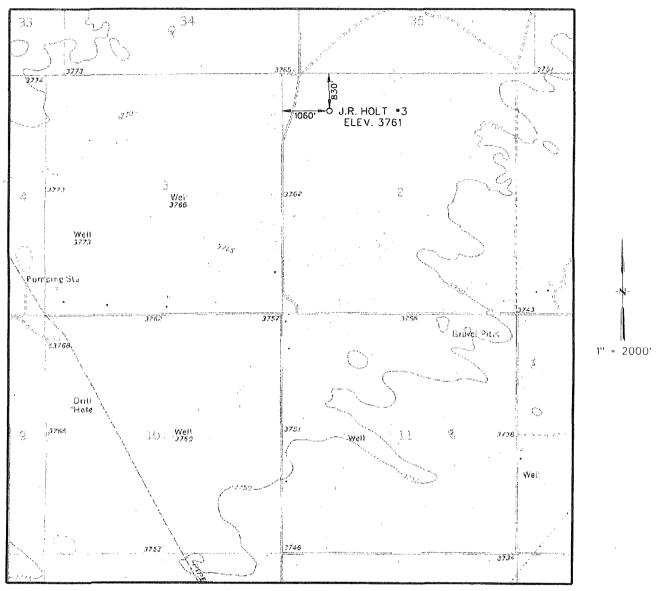
RECEIVED AMENDED REPORT

¹⁰ Surface Location Feet from the North/South line Feet from the East/West line UL or lot no. Section Township Range Lot Idn County **NORTH** 1060 2 17-S 37-E 4 830 WEST LEA D "Bottom Hole Location If Different From Surface UL or lot no. Lot Idn Feet from the North/South line Feet from the East/West line Section Township Range County ² Dedicated Acres Joint or Infill Consolidation Code ¹⁵ Order No. 15L-6885 なり

No allowable will be assigned to this completion until all interests have been consolidated or a non-standard unit has been approved by the division.



LOCATION VERIFICATION MAP

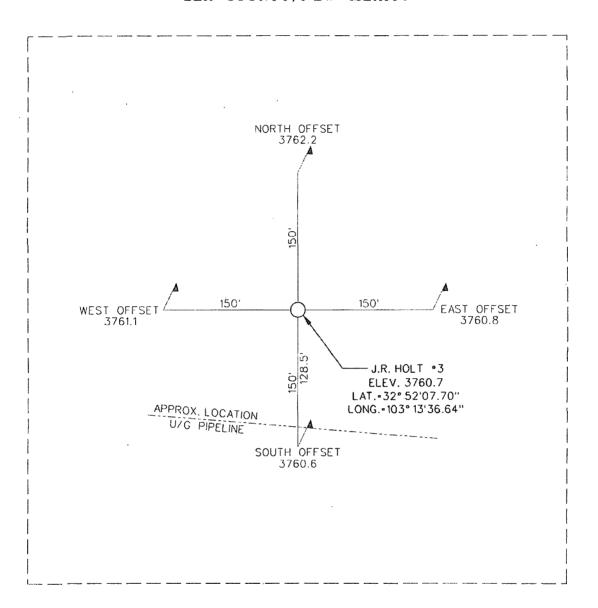


U.S.G.S. TOPOGRAPHIC MAP - HUMBLE CITY, N.M.

Operator: TEXLAND PETROLUEM, L.P. Lease: J.R. HOLT														
Description_	830	FEET	FROM	THE	NORTH	LINE	AND	1060	FEET	FROM	THE	WEST	LINE	
2		17-S				37-E			N.M.P.M.				LEA	
Section		Township				Ronge			Survey				County	



SECTION 2, TOWNSHIP 17 SOUTH, RANGE 37 EAST, N.M.P.M. LEA COUNTY, NEW MEXICO



DIRECTIONS TO LOCATION

FROM THE CENTER OF LOVINGTON, NEW MEXICO TRAVEL SOUTHEAST ALONG STATE HWY. 18 APPROX. 6.55 MILES. TURN LEFT ON W. STILES ROAD AND GO EAST APPROX. 2.6 MILES TO A LEASE ROAD, TURN LEFT AND GO 0.85 MILES, LOCATION IS 1060 FEET EAST.

J.R. HOLT *3

LOCATED 830 FEET FROM THE NORTH LINE
AND 1060 FEET FROM THE WEST LINE OF
SECTION 2, TOWNSHIP 17 SOUTH, RANGE
37 EAST, N.M.P.M.,
LEA COUNTY, NEW MEXICO

 SCALE: 1" = 100' REVISION:
 PLAT DATE: 7-29-13

 CLIENT: TEXLAND PETROLEUM, LP

 DRAWN BY: B. BURROW
 SURVEY DATE: 7-22-13

 SURVEYED BY: J.M. MARTIN
 FIELD BOOK: 478, PG. 4-5

 FILE: 37596.dgn
 FILE NO.37,596
 SHEET NO. 1

