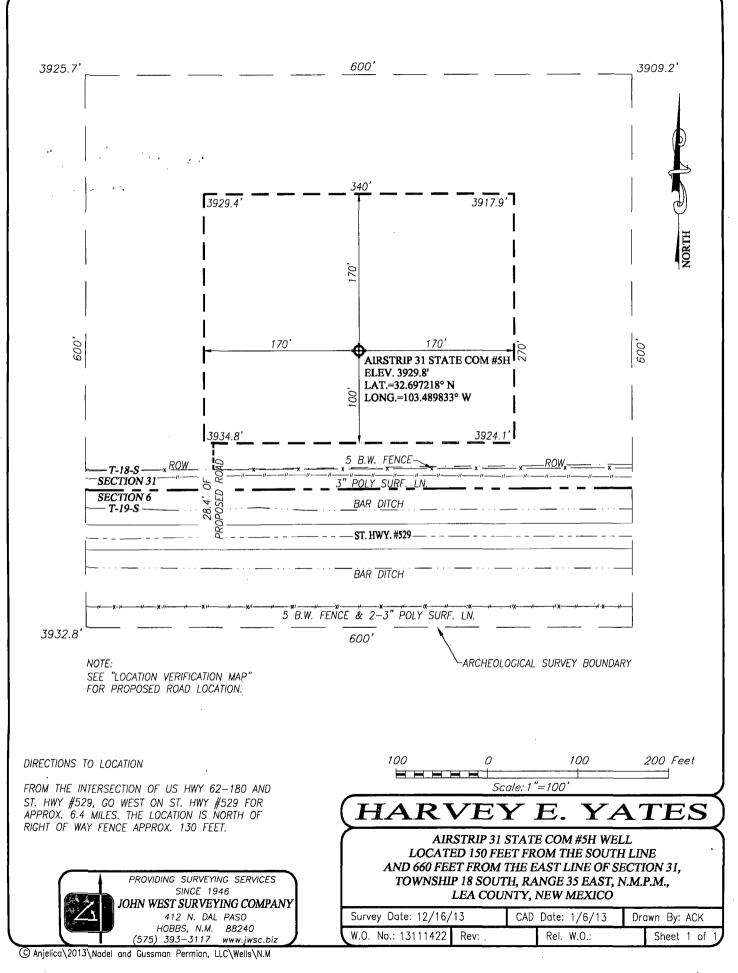
DISTRICT I 1625 N. French Dr., Hob Phone: (575) 393-6161 DISTRICT IJ 811 S. First St., Artesia, Phone: (575) 748-1283 F DISTRICT III 1000 Rio Brazos Road, / Phone: (505) 334-6178 F DISTRICT IV 1220 S. St. Francis Dr., Phone: (505) 476-3460 f	NM 88210 P ax: (575) 748-9 Aztec, NM 8741	EB Z O	2014 (Minerals DIL CON 1220		Resources De DN DIVISION rancis Dr.	•	Submit on	Form C-102 vised August 1, 2011 e copy to appropriate District Office ENDED REPORT
		WEL	L LOCA		ND ACRE	AGE DEDIC/	······		
AI ろの_ への	PI Number	11.09	Ģ	Pool Code		Airstrie		Sacha	
Property C	ode	lett			Property Nam	ie V	, Danc		ll Number
LO3 OGRID N	40385			AIRS	· · · ·	5H Elevation			
10179	™. ? ```	u.		H		3930'			
		I			Surface Locat	ion	·····		
UL or lot No.	Section	Township Range		Lot Idn Feet from the		North/South line	Feet from the	East/West line	County
Р	P 31 18-S		35-E	150		SOUTH	660	EAST	LEA
				Bottom Hol	e Location If Diffe	erent From Surface			
UL or lot No.	Section	Township	Range	Lot Idn	Feet from the	North/South line	Feet from the	East/West line	County
A Dedicated Acres	31 Joint or	18-S	35-E	ode Ord	330 er No.	NORTH	660	EAST	LEA
160									
LOT 	A <u>C.</u>	COR A - Y= B - Y= C - Y=	GEODETIC C NAD 2 SURFACE Y=6183 X=7594 LAT.=32.6 LONG.=103. BOTTOM HOL Y=6231 X=7594 PNER COORE =623526.5 =623530.1 =618238.3	7 NME LOCATION 90.6 N 86.5 E 97218" N 489833" W LE LOCATION 98.4 N 41.9 E 1000000000000000000000000000000000000	LE 76.9 E 78.8 E 77.9 E 28.2 E	$\frac{GRID}{HORiZ} \frac{AZ}{DIST} = 4809.1 + $	I hereby cent complete to that this org unleased mit proposed bo well at this i of such min pooling agen heretofore e Signature Renail Ad E-mail Ad SURV I hereby cent was plotted me or under and correct i	EYOR CERTIFI tify that the well location from field notes of actual my supervision, and that to the best of my belief. DECEMBER 16,	erein is true and and belief, and orking interest or necluding the a right to drill this tract with an owner r to a voluntary pooling order
38.59 A	 			3925.7	ETAIL 3909.2' 0 8		TAIL Certificate	N MEX 12641 12641 Number Gary G Ropeld	₩.0.: 13.11.1422

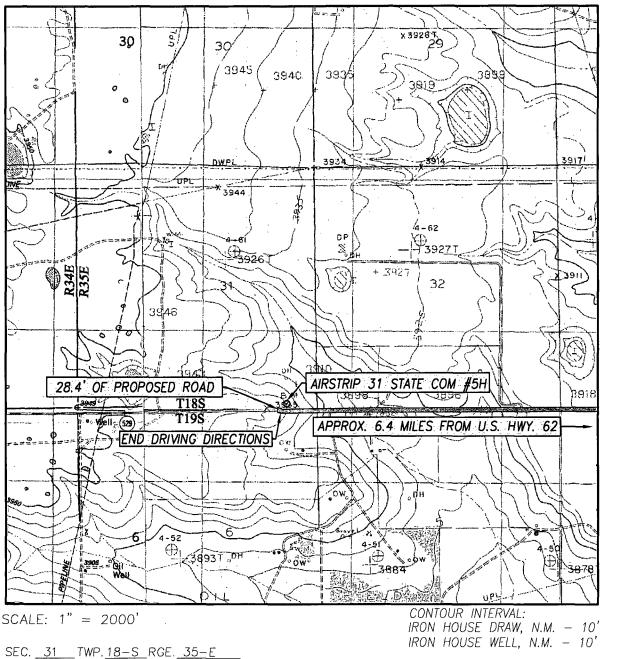
MAK 0 3 2014

Su



MAR 0 3 2014 *

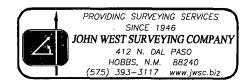
LOCATION VERIFICATION MAP



DIRECTIONS TO AIRSTRIP 31 STATE COM #5H:

FROM THE INTERSECTION OF US HWY 62-180 AND ST. HWY #529, GO WEST ON ST. HWY #529 FOR APPROX. 6.4 MILES. THE LOCATION IS NORTH OF RIGHT OF WAY FENCE APPROX. 130 FEET.

NORTH



SURVEY N.M.P.M.

COUNTY LEA STATE NEW MEXICO

DESCRIPTION 150' FSL & 660' FEL

ELEVATION <u>3930'</u>

OPERATOR____ HARVEY E. YATES

LEASE _____AIRSTRIP 31 STATE COM

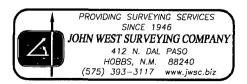
U.S.G.S. TOPOGRAPHIC MAP IRON HOUSE DRAW, N.M.

VICINITY MAP

	16			R 3	18	.,,				35	36		
₽-		- ME	SCALERO	<u> </u>	<u>~</u>				}	<u>a</u>	2		
	\$/ ₂₁	22	L125 23	24	19	20	21	22	23	24	19	20 L50 BUC	21 (EYE
	28	27 E	²⁶ BUCK	²⁵ EYE	30 BUCKEY	29 E	28	27	26	25 ^{SWAMD}	30	RANCH B-150	28
.51	TEXAS 33	CANAD CANAD	35	JDD JB JB	150 31	32	³³ T 17 S	34	RD LEE ⁶⁵³	36	31	32, 32,	33
	4	3	L51 2	1	S. 2. 2. 2. 2. 2. 2. 2. 2. 2. 2. 2. 2. 2.	5	T 18 S ₄	3	2	1	5	5	4
	9	10	11	12	7	♪	9	10	11	12	7	8	87 9 5
	16	15	14	13	18	17	16	15	14	13	18	17	16
00	21	22	23	₅ R 34 E	R 35 E	20	21	22	23	⁵ ₹	R 36 E ₅	20	21 SQUIRE:
	28	27	26	25	30	29	28	27	26	25	, 30	29	28 M 0 5
	AIRS 33	34 34	STATE	COM #	5H- 	32	33	34 T 18 S	5, 35 7230	36 ST.	31 529	32	33
	4	3	2	ST. 529 1	6	5	VALLEY *	T 19 S ³	2		6	2 H47	4
	9	10		IVING R	ουτε -/	BRUTON	기 위 임 위 임 H43	10 U.S	.62-180	12	7	8 8	9
	16	15	14	¹² R 34 E	R 35 E	17	16		P 14 VALL	EY H	R 36 E	17	16
					-10		40	14 J 22				1'' = 2	

SCALE: 1'' = 2 MILES DRIVING ROUTE: SEE LOCATION VERIFICATION MAP

SEC. <u>31</u> TWP. <u>18–S</u> RGE. <u>35–E</u>
SURVEY N.M.P.M.
COUNTY STATENEW_MEXICO
DESCRIPTION 150' FSL & 660' FEL
ELEVATION 3930'
OPERATOR
LEASE AIRSTRIP 31 STATE COM



t

NORTH