District I

3

1625 N, French Dr., Hobbs, NM 88240 Phone: (575) 393-6161 Fax: (575) 393-0720 District II

STES First St., Artesia, NM 88210 Phone: (575) 748-1283 Fax: (575) 748-9720 District III

1000 Rio Brazos Road, Aztec, NM \$7410 Phone: (505) 334-6178 Fax: (505) 334-6170 District IV

1220 S. St. Francis Dr., Santa Fe, NM 87505 Phone: (505) 476-3460 Fax: (505) 476-3462

HOBBS OCD

State of New Mexico

Energy, Minerals & Natural Resources Department 2820 L CONSERVATION DIVISION

1220 South St. Francis Dr.

RECEIVED

Santa Fe, NM 87505

.Form C-102 Revised August 1, 2011 Submit one copy to appropriate District Office

☐ AMENDED REPORT

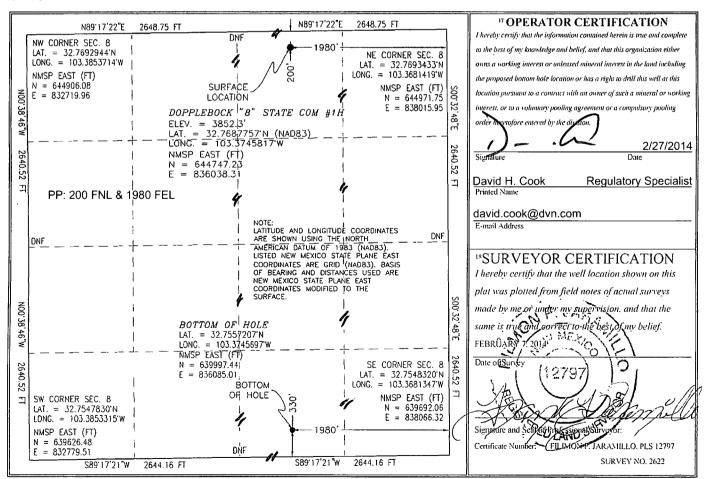
WELL LOCATION AND ACREAGE DEDICATION PLAT

30-025-	4 1694	<sup>2</sup> Pool Code 9806#	WC-025 G-06 \$183608B; BS				
Property Code		<sup>6</sup> Well Number					
40426		1H					
OGRID No.		3 Operator Name					
6137	DEVO	DEVON ENERGY PRODUCTION COMPANY, L.P.					

10 Surface Location

					Surface	Location					
UL or lot no.	Section	Township	Range	Lot Idn	Feet from the	North/South line	Feet from the	East/West line	County		
В	8	18 S	36 E		200	NORTH	1980	EAST	LEA		
" Bottom Hole Location If Different From Surface											
UL or lot no.	Section	Township	Range	Lot Idn	Feet from the	North/South line	Feet from the	East/West line	County		
О	8	18 S	36 E		330	SOUTH	1980	EAST	LEA		
12 Dedicated Acres   13 Joint or Infill   14 Consolidation Code   18 Order No.											
160											

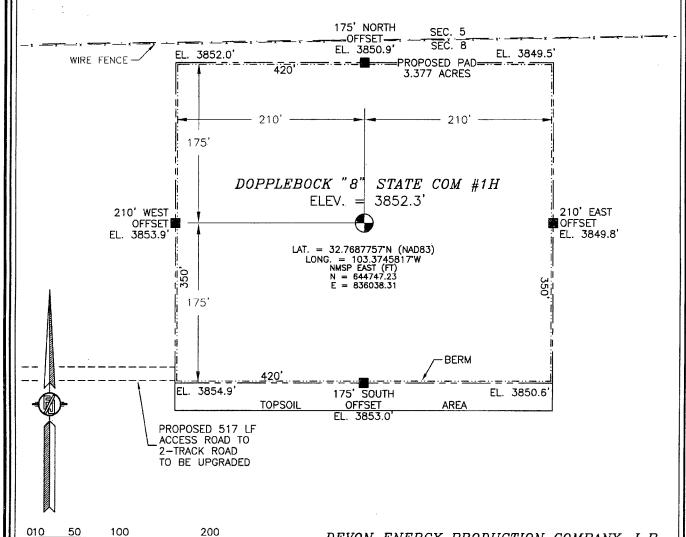
No allowable will be assigned to this completion until all interests have been consolidated or a non-standard unit has been approved by the division.



## SECTION 8, TOWNSHIP 18 SOUTH, RANGE 36 EAST, N.M.P.M. LEA COUNTY, STATE OF NEW MEXICO

SITE MAP

NOTE: LATITUDE AND LONGITUDE COORDINATES ARE SHOWN USING THE NORTH AMERICAN DATUM OF 1983 (NAD83). LISTED NEW MEXICO STATE PLANE EAST COORDINATES ARE GRID (NAD83). BASIS OF BEARING AND DISTANCES USED ARE NEW MEXICO STATE PLANE EAST COORDINATES MODIFIED TO THE SURFACE



SCALE 1" = 100'

DIRECTIONS TO LOCATION
FROM THE INTERSECTION OF US HIGHWAY 62–180 AND NM HIGHWAY
483 AT ARKANSAS JUNCTION GO NORTH ON NM HIGHWAY
483 TARKANSAS JUNCTION GO NORTH ON NM HIGHWAY
483 EURINES ROAD, YOU ARE TURNING INTO AN
EXISTING PUMP JACK WITH BATTERIES, AT SOUTHWEST CORNER OF
PAD IS A CATTLE GUARD, GO WEST ON CALICHE LEASE ROAD 2.15
MILES TO A PIPE LINE FACILITY, GO NORTH ABOUT 50' TO A CATE,
GO NORTH PAST GATE TO ROAD INTERSECTION, TAKE RIGHT FORK
FOLLOW CALICHE LEASE ROAD 1.4 MILES JUST PAST PIPE LINE
FACILITY THEN FOLLOW EXISTING 2-TRACK ROAD NORTH 0.49 MILES
TO PROPOSED ROAD ON RIGHT, FOLLOW FLAGS 517' EAST TO
SOUTHWEST CORNER OF PAD.

DEVON ENERGY PRODUCTION COMPANY, L.P.

DOPPLEBOCK "8" STATE COM #1H

LOCATED 200 FT. FROM THE NORTH LINE

AND 1980 FT. FROM THE EAST LINE OF

SECTION 8, TOWNSHIP 18 SOUTH,

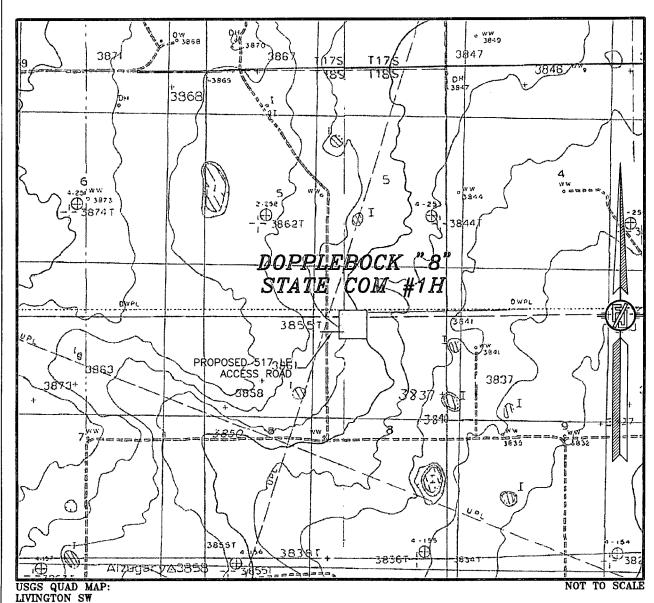
RANGE 36 EAST, N.M.P.M.

LEA COUNTY, STATE OF NEW MEXICO

FEBRUARY 7, 2014

SURVEY NO. 2622

## SECTION 8, TOWNSHIP 18 SOUTH, RANGE 36 EAST, N.M.P.M. LEA COUNTY, STATE OF NEW MEXICO LOCATION VERIFICATION MAP



DEVON ENERGY PRODUCTION COMPANY, L.P.

DOPPLEBOCK "8" STATE COM #1H

LOCATED 200 FT. FROM THE NORTH LINE

AND 1980 FT. FROM THE EAST LINE OF

SECTION 8, TOWNSHIP 18 SOUTH,

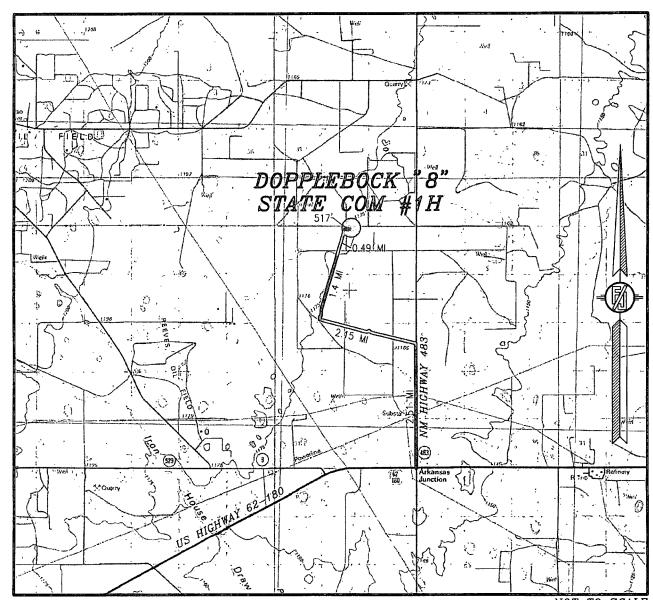
RANGE 36 EAST, N.M.P.M.

LEA COUNTY, STATE OF NEW MEXICO

FEBRUARY 7, 2014

SURVEY NO. 2622

## SECTION 8, TOWNSHIP 18 SOUTH, RANGE 36 EAST, N.M.P.M. LEA COUNTY, STATE OF NEW MEXICO VICINITY MAP



NOT TO SCALE

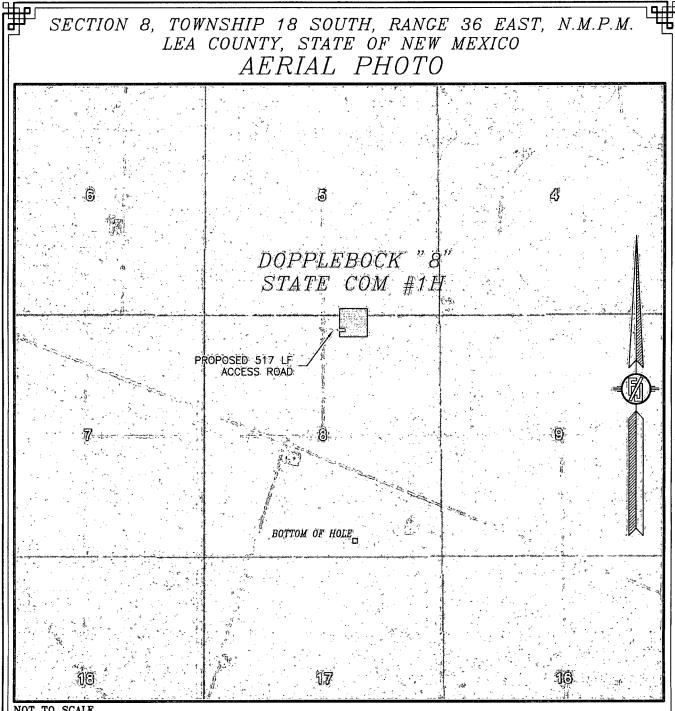
DEVON ENERGY PRODUCTION COMPANY, L.P.

DOPPLEBOCK "8" STATE COM #1H
LOCATED 200 FT. FROM THE NORTH LINE
AND 1980 FT. FROM THE EAST LINE OF
SECTION 8, TOWNSHIP 18 SOUTH,
RANGE 36 EAST, N.M.P.M.
LEA COUNTY, STATE OF NEW MEXICO

FEBRUARY 7, 2014

DIRECTIONS TO LOCATION
FROM THE INTERSECTION OF US HICHWAY 62-180 AND NM HIGHWAY
483 AT ARKANSAS JUNCTION GO NORTH ON NM HICHWAY 483 2.51
MILES JUST PAST SQUIRES ROAD, YOÙ ARE TURNING INTO AN
EXISTING PUMP JACK WITH BATTERIES, AT SOUTHWEST CORNER OF
PAD IS A CATTLE GUARD, GO WEST ON CALICHE LEASE ROAD 2.15
MILES TO A PIPE LINE FACILITY, GO NORTH ABOUT 50' TO A GATE,
GO NORTH PAST GATE TO ROAD INTERSECTION, TAKE RIGHT FORK
FOLLOW CALICHE LEASE ROAD 1.4 MILES JUST PAST PIPE LINE
FACILITY THEN FOLLOW EXISTING 2-TRACK ROAD NORTH 0.49 MILES
TO PROPOSED ROAD ON RIGHT, FOLLOW FLAGS 517' EAST TO
SOUTHWEST CORNER OF PAD.

SURVEY NO. 2622



NOT TO SCALE AERIAL PHOTO: GOOGLE EARTH MARCH 2012

DEVON ENERGY PRODUCTION COMPANY, L.P.

DOPPLEBOCK "8" STATE COM #1H

LOCATED 200 FT. FROM THE NORTH LINE
AND 1980 FT. FROM THE EAST LINE OF
SECTION 8, TOWNSHIP 18 SOUTH,
RANGE 36 EAST, N.M.P.M.
LEA COUNTY, STATE OF NEW MEXICO

FEBRUARY 7, 2014

SURVEY NO. 2622