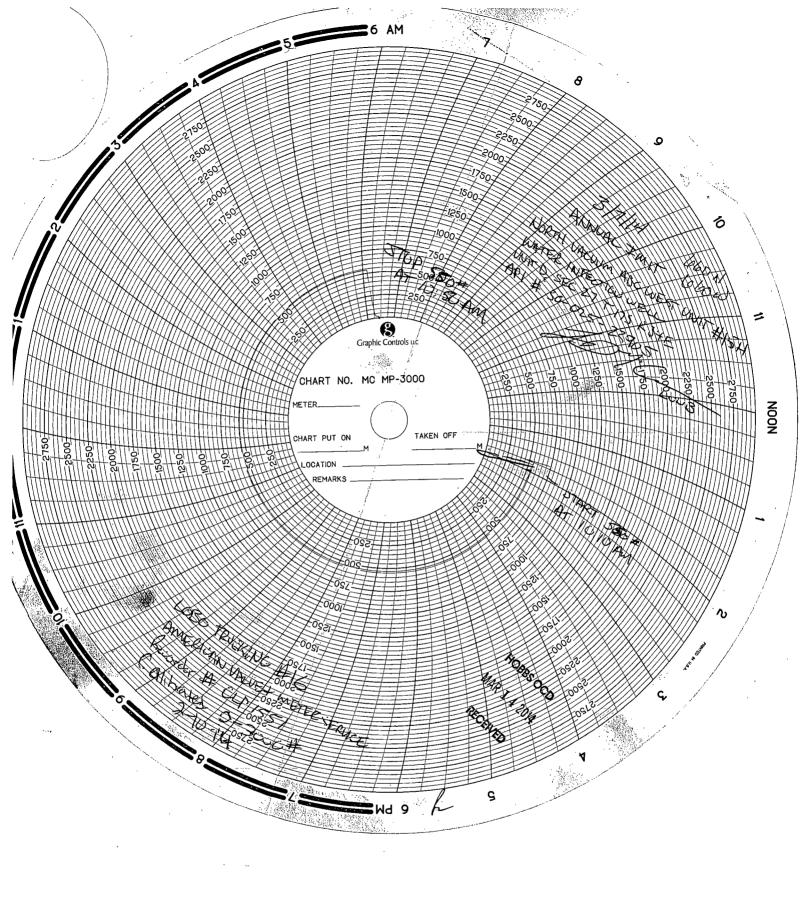

Submit 1 Copy To Appropriate District State of New Mexico	Form C-103
Office HOBBS for CONT , Minerals and Natural Resources	Revised July 18, 2013
1625 N. French Dr., Hobbs, NM 88240	WELL API NO.
District II – (575) 748-1283 811 S. First St. Artesia, NM 88210 MAR 1 @12042ONSERVATION DIVISION	30-025-23905
811 S. First St., Artesia, NM 88210MARY 1 GIAL GOINSER VALION DIVISIONDistrict III - (505) 334-61781220 South St. Francis Dr.	5. Indicate Type of Lease
1000 Bio Brazos Bd. Aztao NM 97410	STATE STATE FEE
District IV – (505) 476-3460 RECEIVED Santa Fe, NM 87505	6. State Oil & Gas Lease No.
1220 S. St. Francis Dr., Santa Fe, NM	
87505 SUNDRY NOTICES AND REPORTS ON WELLS	7. Lease Name or Unit Agreement Name
(DO NOT USE THIS FORM FOR PROPOSALS TO DRILL OR TO DEEPEN OR PLUG BACK TO A	7. Lease Name of Onit Agreement Name
DIFFERENT RESERVOIR. USE "APPLICATION FOR PERMIT" (FORM C-101) FOR SUCH	NORTH VACUUM ABO WEST UNI
PROPOSALS.)	8. Well Number 15H
1. Type of Well: Oil Well 🔲 Gas Well 🗌 Other 1/1	
2. Name of Operator	9. OGRID Number 4323
CHEVRON U.S.A. INC.	
3. Address of Operator	10. Pool name or Wildcat
15 SMITH ROAD, MIDLAND, TEXAS 79705	VACUUM
4. Well Location	
Unit Letter: D 660 feet from NORTH line and 660 feet from the WEST	line
Section 27 Township 17S Range 34E	NMPM County LEA
11. Elevation (Show whether DR, RKB, RT, GR, etc.	
11. Lievation (Snow whether DR, RRD, RT, OR, etc.	
12. Check Appropriate Box to Indicate Nature of Notice,	Report or Other Data
NOTICE OF INTENTION TO: SUB	
	SEQUENT REPORT OF:
TEMPORARILY ABANDON CHANGE PLANS COMMENCE DRI	—
PULL OR ALTER CASING DIMULTIPLE COMPL CASING/CEMEN	Т ЈОВ 🗌
CLOSED-LOOP SYSTEM	
	JUAL MIT W/CHART
13. Describe proposed or completed operations. (Clearly state all pertinent details, an	
of starting any proposed work). SEE RULE 19.15.7.14 NMAC. For Multiple Con	mpletions: Attach wellbore diagram of
proposed completion or recompletion.	
03/07/2014: NOTIFIED NMOCD. RAN CHART. PRESS TO 550 PSI FOR 30 MINUTH	ES. (ORIGINAL CHART & COPY OF
CHART ATTACHED).	
'	
Cont Data	
Spud Date: Rig Release Date:	
I hereby certify that the information above is true and complete to the best of my knowledg	e and belief.
\wedge \cap $$	
(XALING RIGHT AUG)	
SIGNATURE WWW. MUSCHOOD TITLE REGULATORY SPECIA	ALIST DATE 03/13/2014
J	
Type or print name DENISE PINKERTON E-mail address: leakejd@chevro	n.com PHONE: 432-687-7375
For State Use Only	
APPROVED BY:	DATE
Conditions of Approval (if any):	.1
	ON 1000# CHART- MUSB 3/18/2014
TEST TO BE	UN ILU CHIM
Condition of Approval: notify	le stintenul
OCD Hobbs office 24 hours NOT 3000"	MUS 3/18/2014
	, - , - , - , - , - , - , - , - , - , -
prior of running MIT Test & Chart	()
	K
	l l

. .

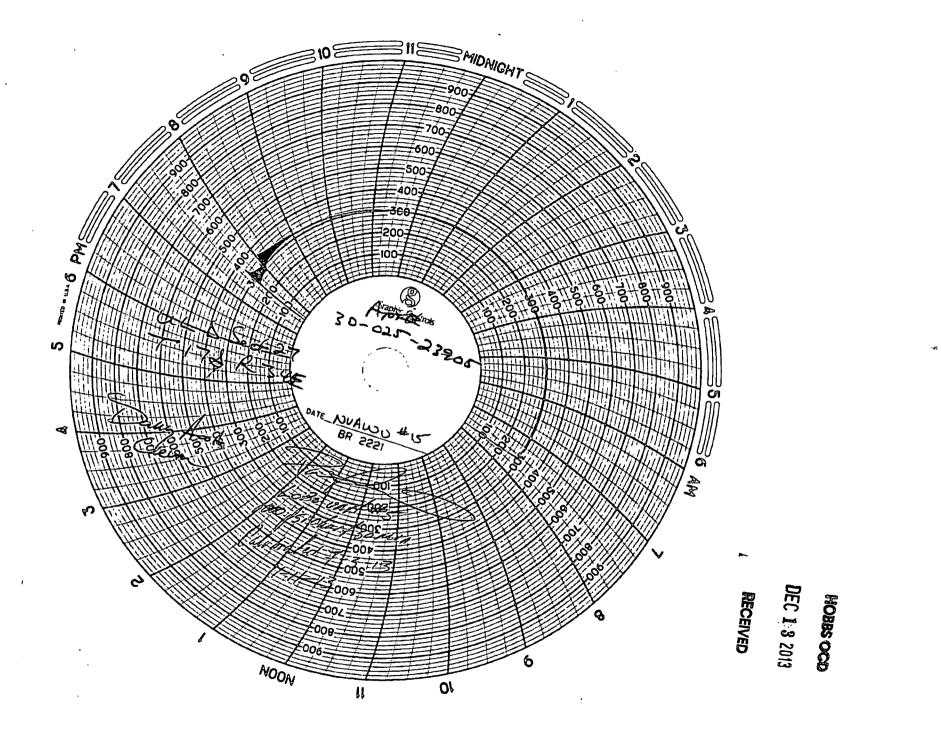
MAR 2014





	¥ .	
Submit I Copy To Appropriate District Office	State of New Mexico	Form C-103
District 1 - (575) 393-6161	Energy, Minerals and Natural Resources	Revised July 18, 2013
1625 N. French Dr., Hobbs, NM 88240 District II – (575) 748-1283		30-025-23905
811 S. First St., Artesia, NM 88210	OIL CONSERVATION DIVISION	5. Indicate Type of Lease
District III – (505) 334-6178 1000 Rio Brazos Rd., Aztec, NMBEO 1 3 2	1220 South St. Francis Dr.	STATE STATE
<u>District IV</u> – (505) 476-3460 1220 S. St. Francis Dr., Santa Fe, NM	Santa Fe, NM 87505	6. State Oil & Gas Lease No.
SUNDRY RECEIVE	AND REPORTS ON WELLS	7. Lease Name or Unit Agreement Name
(DO NOT USE THIS FORM FOR PROPOSALS	S TO DRILL OR TO DEEPEN OR PLUG BACK TO A	
DIFFERENT RESERVOIR. USE "APPLICATI PROPOSALS.)	ON FOR PERMIT" (FORM C 101) FOR SUCH	NORTH VACUUM ABO W UNIT
	Well 🗌 Other INJ	8. Well Number 15
2. Name of Operator		9. OGRID Number
CHEVRON USA INC		4323
3. Address of Operator	105	10. Pool name or Wildcat VACUUM ABO, NORTH
15 SMITH RD, MIDLAND, TX 797		
4. Well Location		
Unit Letter <u>D</u> : <u>660</u>		
	wnship 17S Range 34E	NMPM County LEA
	1. Elevation (Show whether DR, RKB, RT, GR,	elc.)
12. Check App	ropriate Box to Indicate Nature of Not	ice. Report or Other Data
	-	
NOTICE OF INTE		SUBSEQUENT REPORT OF:
	HANGE PLANS COMMENCE	
PULL OR ALTER CASING M DOWNHOLE COMMINGLE		
CLOSED-LOOP SYSTEM		
OTHER:	OTHER:	D
13. Describe proposed or complete	d operations. (Clearly state all pertinent details	s, and give pertinent dates, including estimated date
	SEE RULE 19.15.7.14 NMAC. For Multiple	e Completions: Attach wellbore diagram of
proposed completion or recomp	netion.	
ANNUAL MIT CHART		
) 7 ailed Pressure Te Turne Of Test - (505# F/TA)	D —
	Y Il and at	
) the led messarie	A Jul 10
\cap		" R 20 mint +"
		lik land
V It whatte	$(50)^{\pm} [TA)$	040 1120M
1 work and		
/0		······
Spud Date:	Rig Release Date:	
I hereby certify that the information abo	ve is true and complete to the best of my know	/ledge and belief.
\wedge \wedge		
SIGNATUREindy Honore-N	TITLE PERMITTING SPEC	DATE <u>12/12/2013</u>
	<u>A-MURILLO</u> E-mail address: <u>Cherreramur</u>	rillo@chevron.com_ PHONE:575-263-0431
For State Use Only	A LiceTITLE FOR RECOP	
APPROVED BY:	I N . KATHE FOR RECOR	BALL COBEE D
Conditions of Approval (if any):	A Charline	DATE
	J	- 6944
		JAN 27 2014 02

JAN 27 2014



÷.