State of New Mexico DISTRICT I
1625 N. FRENCH DR., HOBBS, NM 88240
Phone: (675) 393-0161 Fax: (676) 393-0162 Par: (675) 748-1263 Pax: (675) 748-9720

State of New Mexico
Natural Resources Department
& Natural Resources Department
CONSERVATION DIVISION
1301 W. GRAND AVENUE, ARTESIA, NM 88210
2001 11885 SOUTH ST. FRANCIS DR 28 2014 11885 SOUTH ST. FRANCIS DR. Santa Fe New Meridian

Form C-102 Revised August 1, 2011 Submit one copy to apprpriate

DISTRICT III 1000 RIO BRAZOS RD., AZTEC, NM 874 ROR Phone: (505) 334-6178 Fax: (505) 334-6170

☐ AMENDED REPORT

DISTRICT IV 11885 S. ST. FRANCIS DR., SANTA FE, NM 87505 Phone: (505) 476-3460 Fax: (505) 476-3462 RECEIVED
REWELL LOCATION AND ACREAGE DEDICATION PLAT API Number Pool Code 30-025-41813 97784 979 Property Code Well Number Property Name GADWALL 35 FEDERAL 38971 2H OGRID No. Operator Name Elevation 217955 COG PRODUCTION, LLC 3534.3


Surface Location

UL or lot No.	Section	Township	Range	Lot Idn	Feet from the	North/South line	Feet from the	East/West line	County
0	35	24-S	32-E		190	SOUTH	1795	EAST	LEA

Bottom Hole Location If Different From Surface

-	UL or lot No.	Section	Township	Range	Lot Idn	Feet from the	North/South line	Feet from the	East/West line	County
	В	26	24-S	32-E		330	NORTH	1795	EAST	LEA
	Dedicated Acres Joint or Infill Consolidation Code Order No.									
	320									

NO ALLOWABLE WILL BE ASSIGNED TO THIS COMPLETION UNTIL ALL INTERESTS HAVE BEEN CONSOLIDATED OR A NON-STANDARD UNIT HAS BEEN APPROVED BY THE DIVISION



SECTION 35, TOWNSHIP 24 SOUTH, RANGE 32 EAST, N.M.P.M., NEW MEXICO LEA COUNTY 600' 200' NORTH **OFFSET** 3532.9' **TOPSOIL** NW COR. NE COR. WELL PAD WELL PAD 3531.5 3536.5 GADWALL 35 FEDERAL #2H 200' EAST 200' WEST OFFSET **OFFSET** 3538.3' 3530.8 ELEV - 3534.3 $LAT.= 32.167234^{\circ} N$ LONG.= 103.642247° W 402' PROPOSED ROAD SECTION 35 SECTION 02 200' SOUTH SW COR. SE COR. WELL PAD **OFFSET** WELL PAD 3534.5' 3530.8' 3536.6'

DIRECTIONS TO LOCATION:

FROM THE INTERSECTION OF HWY 128 AND CR #1 GO SOUTH ALONG CR #1 FOR APPROX. 3.2 MILES; THEN TURN LEFT (EAST) AND GO APPROX. 1.1 MILES; THEN TURN LEFT (NORTHEAST) AND GO APPROX. 0.2 MILE; THEN TURN RIGHT (EAST) AND GO APPROX. 0.1 MILE; THEN TURN RIGHT (SOUTHEAST) AND GO APPROX. 0.1 MILE; THEN TURN RIGHT (SOUTHEWEST). ONTO A TWO TRACK RD AND GO APPROX. 0.4 MILE; THEN PROPOSED WELL IS APPROX. 595 FEET WEST. WELL PAD

ALL FEATURES ARE EXISTING UNLESS OTHERWISE NOTED

600'

3531.6'

HARCROW SURVEYING, LLC

1107 WATSON, ARTESIA, N.M. 88210 PH: (575) 513-2570 FAX: (575) 746-2158 chad_harcrow77@yahoo.com



100	0	100	200 Feet
	Sogla: 1	"=100'	

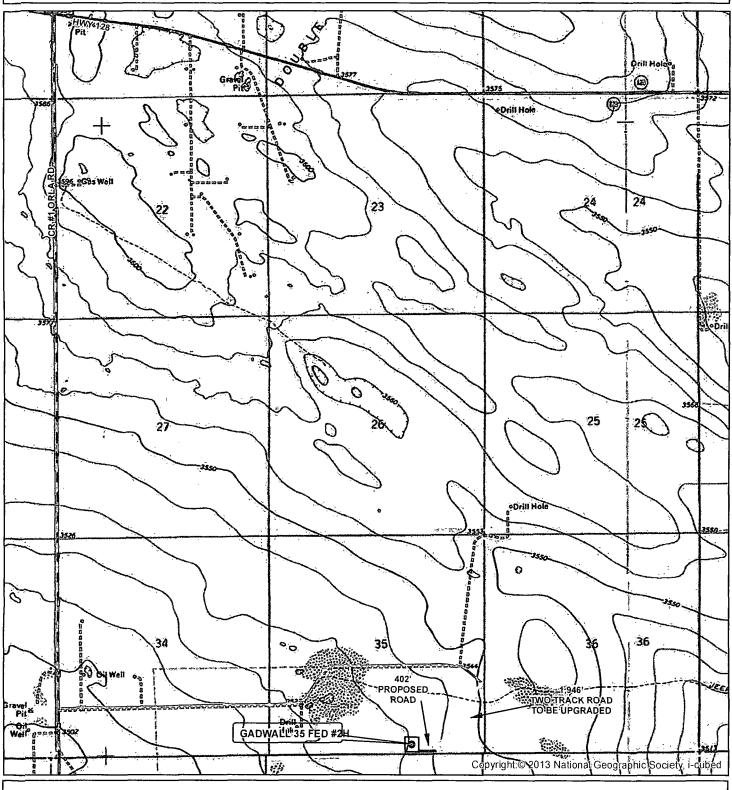
COG PRODUCTION, LLC

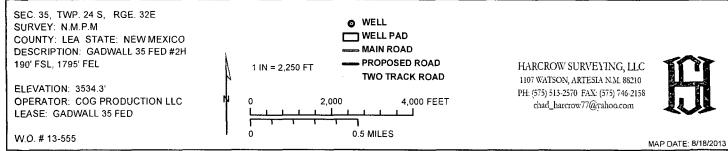
GADWALL 35 Federal #2H
LOCATED 190 FEET FROM THE SOUTH LINE
AND 1795 FEET FROM THE EAST LINE OF SECTION 35,
TOWNSHIP 24 SOUTH, RANGE 32 EAST, N.M.P.M.,
LEA COUNTY, NEW MEXICO

SURVEY DATE:	12/16/2013		PAGE:	1	OF	1
DRAFTING DATE:	12/18/2013					
APPROVED BY: CH	DRAWN BY:	SP	FILE:	13-	555	


EXHIBIT 2

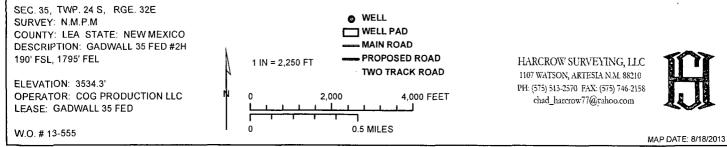
LOCATION VERIFICATION MAP



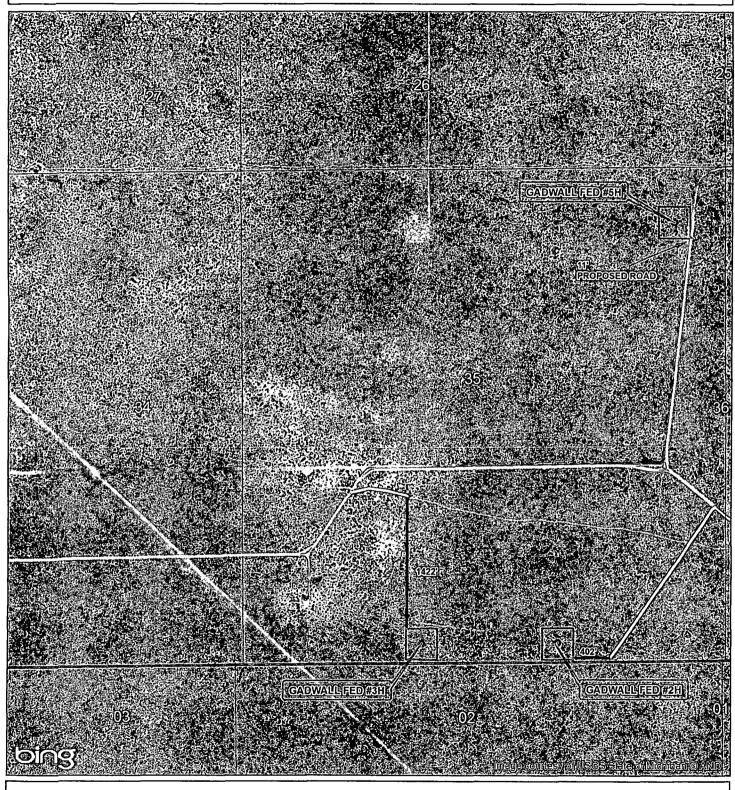


LOCATION VERIFICATION MAP





ROAD ACCESS MAP



SEC. 35, TWP. 24 S, RGE. 32E SURVEY; N.M.P.M COUNTY: LEA STATE: NEW MEXICO DESCRIPTION: GADWALL FED #2H, 3H, 5H

OPERATOR: COG PRODUCTION LLC LEASE: GADWALL FED

W.O. # 13-899

WELL

WELL PAD

MAIN ROAD

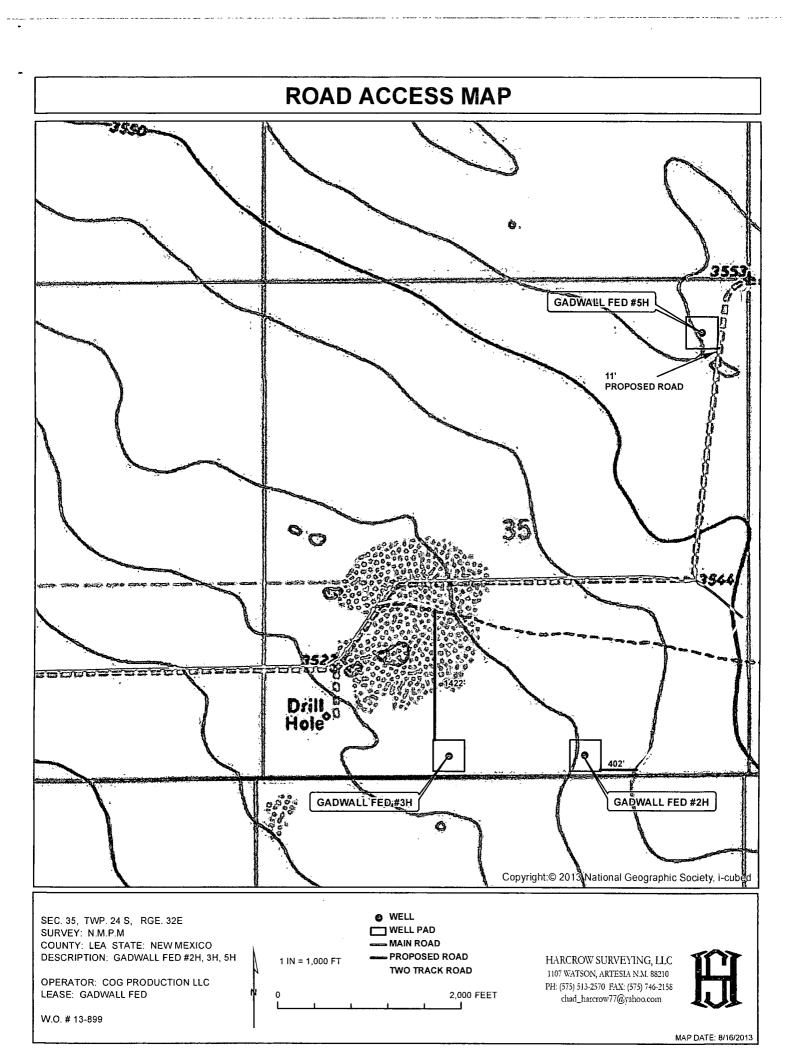
PROPOSED ROAD


TWO TRACK ROAD

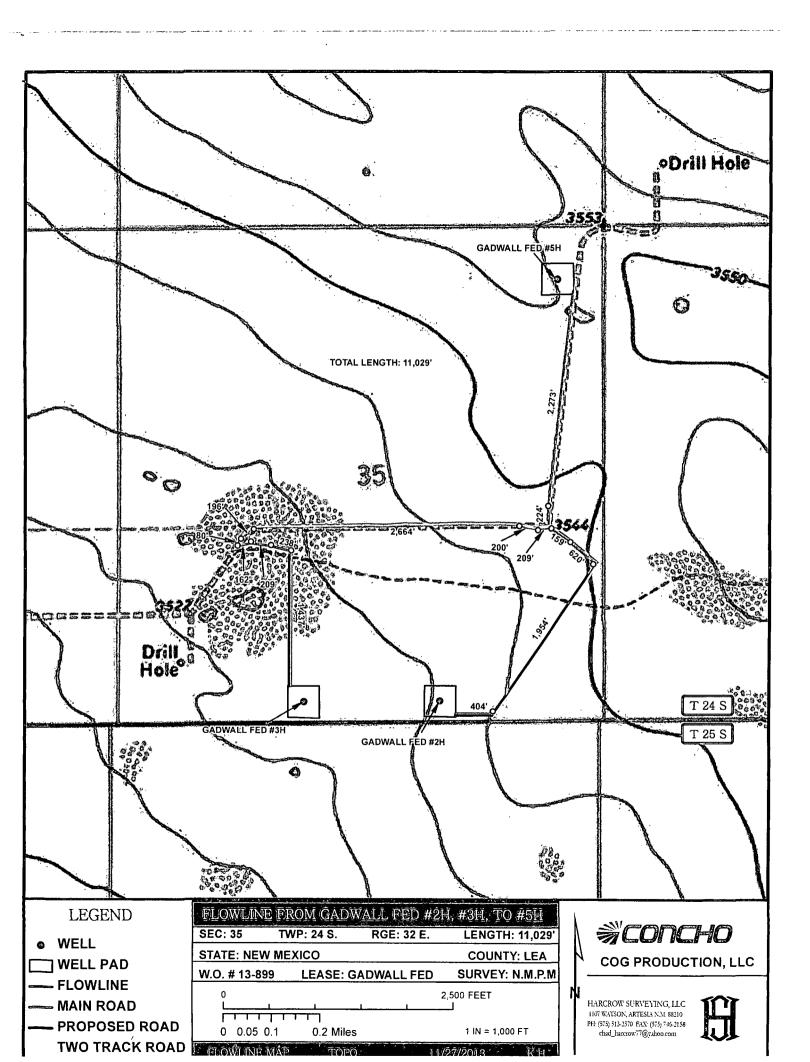
2,000 FEET

HARCROW SURVEYING, LLC 1107 WATSON, ARTESIA N.M. 88210 PH: (575) 513-2570 FAX: (575) 746-2158 chad_harcrow77@yahoo.com









VICINITY MAP -NM:128----16 -NM:428 (128)= 21 24S 32E 22 24S 33E GADWALL 35 FED #2 25S 33E 25貫 32E , 24 26 Sources; Esri, DeLorme, NAVTEQ, USGS, Intermap, iPC, NRCAN, Esri Japan METI, Esii China (Hong Kong), Esri (Thailand), TomTom, 2013

SEC. 35, TWP. 24 S, RGE. 32E

SURVEY: N.M.P.M

COUNTY: LEA STATE: NEW MEXICO DESCRIPTION: GADWALL 35 FED #2H

190' FSL, 1795' FEL

ELEVATION: 3534.3'

OPERATOR: COG PRODUCTION LLC

LEASE: GADWALL 35 FED

HON LLC



1 IN = 6,000 FT

0.5 MILES

HARCROW SURVEYING, LLC 1107 WATSON, ARTESIA N.M. 88210 PH: (575) 513-2570 FAX: (575) 746-2158 chad_harcrow77@yahoo.com



W.O. # 13-555

