District I 1625 N. French Dr., Hobbs, NM 88240 Phone: (575) 393-6161 Fas: (575) 393-0720 District II SH1 S. First St., Artesia, NM 88210 Phone: (575) 748-1283 Fax: (575) 748-9720 District III 1000 Rio Brazos Road, Aztec, NM \$7410 Phone: (505) 334-6178 Fax: (505) 334-6170 District IV 1220 S. St. Francis Dr., Santa Fe, NM \$7505 Phone: (505) 476-3460 Fax: (505) 476-3462

HOBBS OCD State of New Mexico Energy, Minerals & Natural Resources Department JUN 09 2010 OIL CONSERVATION DIVISION 1220 South St. Francis Dr. RECEIVED Santa Fe, NM 87505

Form C-102 Revised August 1, 2011 Submit one copy to appropriate District Office

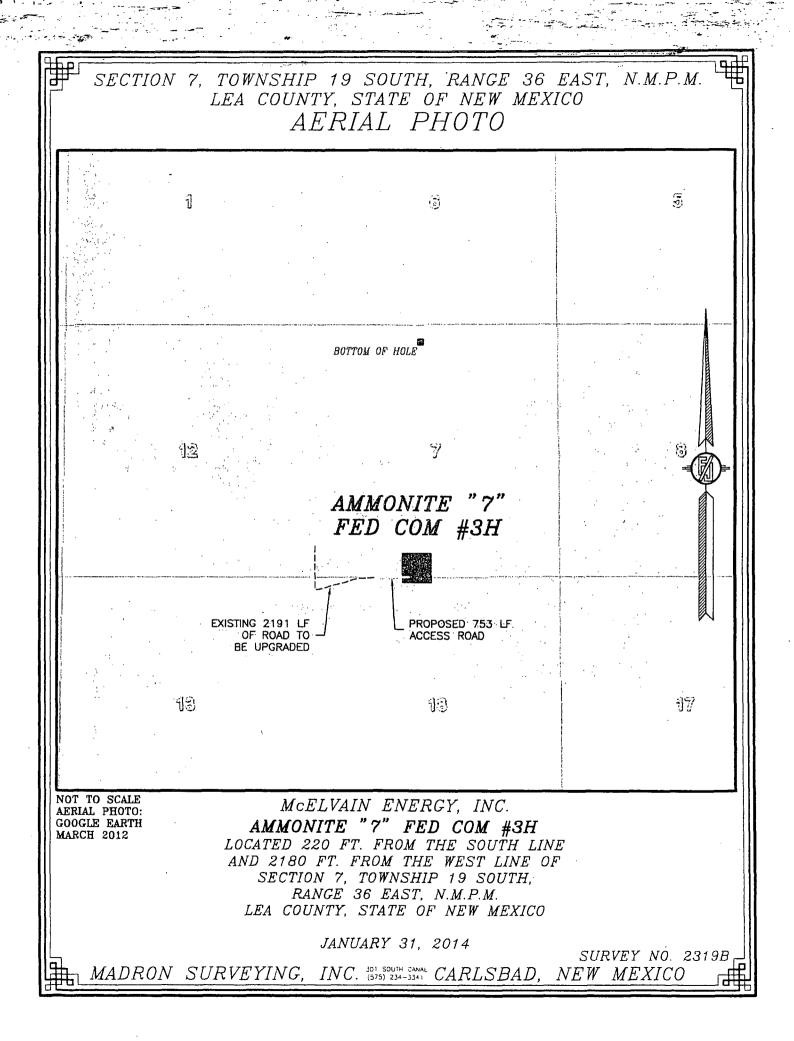
AMENDED REPORT

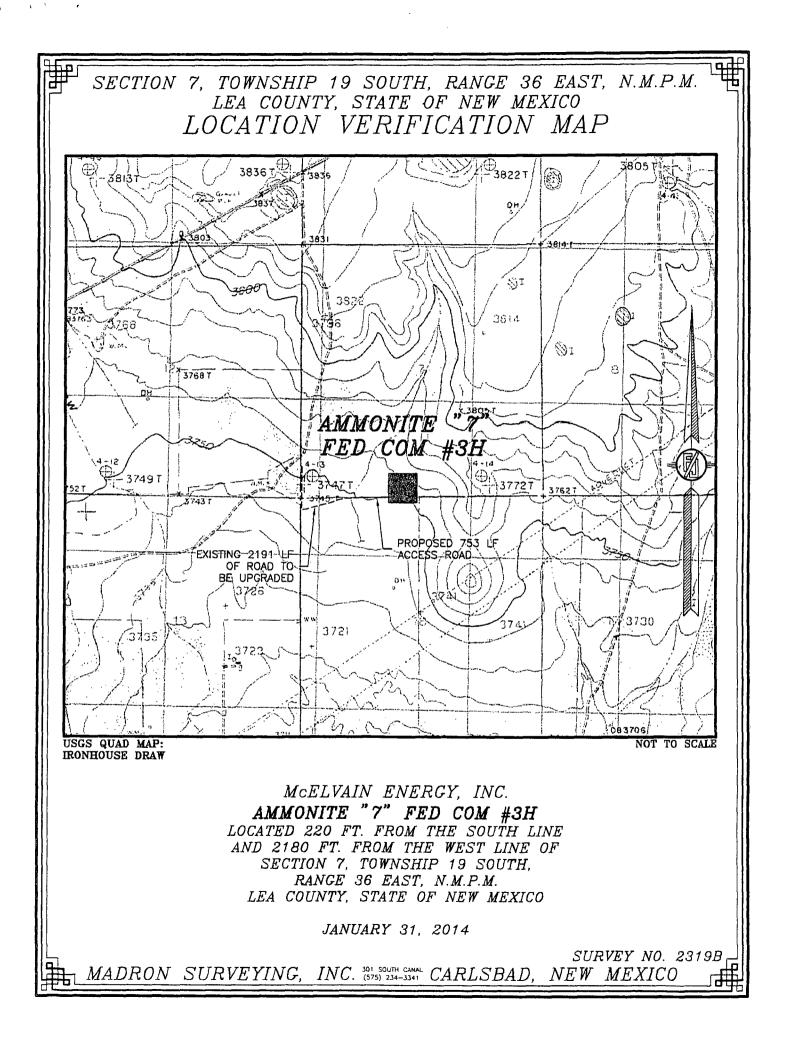
WELL LOCATION AND ACREAGE DEDICATION PLAT											
30-025-41900				2 Pool Code 77926		WC-025 6-07 5193513			B; BS		
<sup>4</sup> Property Code		<sup>3</sup> Property Name								<sup>6</sup> Well Number	
313335			AMMONITE 7 FED COM							3H	
OGRID No.		<sup>8</sup> Operator Name								<sup>9</sup> Elevation	
22044			MCELVAIN ENERGY, INC.						3759.5		
" Surface Location											
UL or lot no.	Section	Township	Range	Lot Idn	Feet from the	North/South line	Feet from the	East/West line		County	
N	7	19 S	36 E		220	SOUTH	2180	WEST		LEA	
"Bottom Hole Location If Different From Surface											
UL or lot no.	Section	Township	Range	Lot Idn	Feet from the	North/South line	Feet from the	East/West line		County	
<b>C</b> .	7	19 S	36 E		330	NORTH	2310	WES	ST	LEA	
<sup>12</sup> Dedicated Acres <sup>13</sup> Joint or Infill <sup>14</sup> Consolidation Code <sup>15</sup> Order No.											
160											

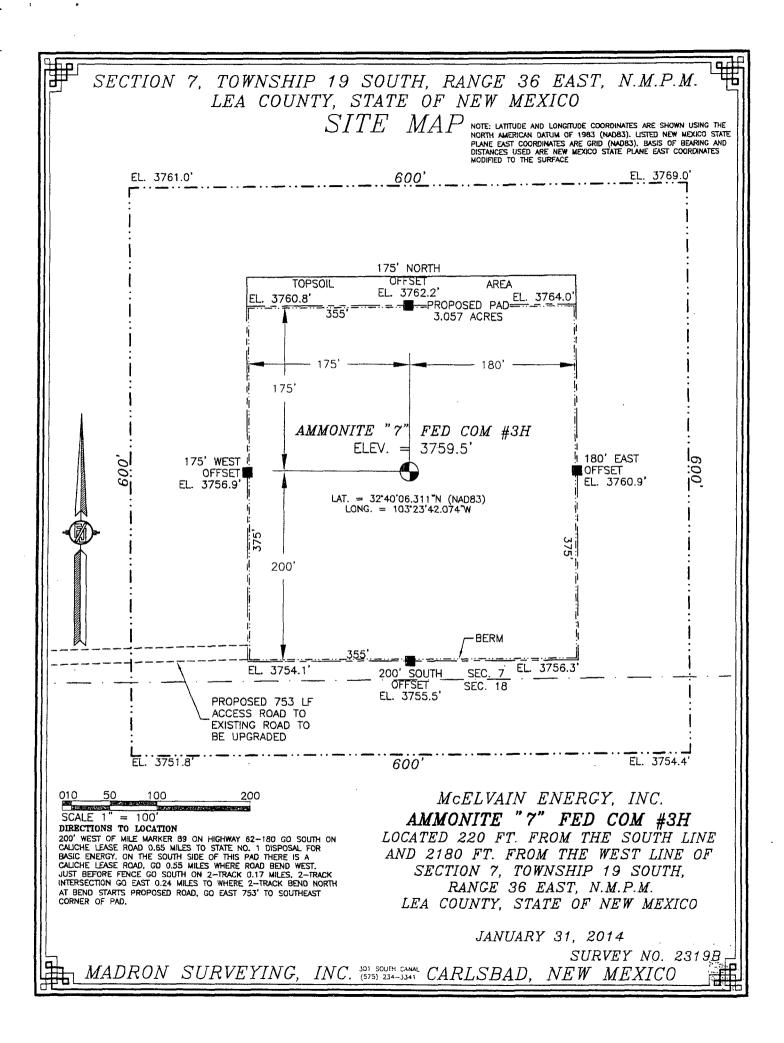
No allowable will be assigned to this completion until all interests have been consolidated or a non-standard unit has been approved by the division.

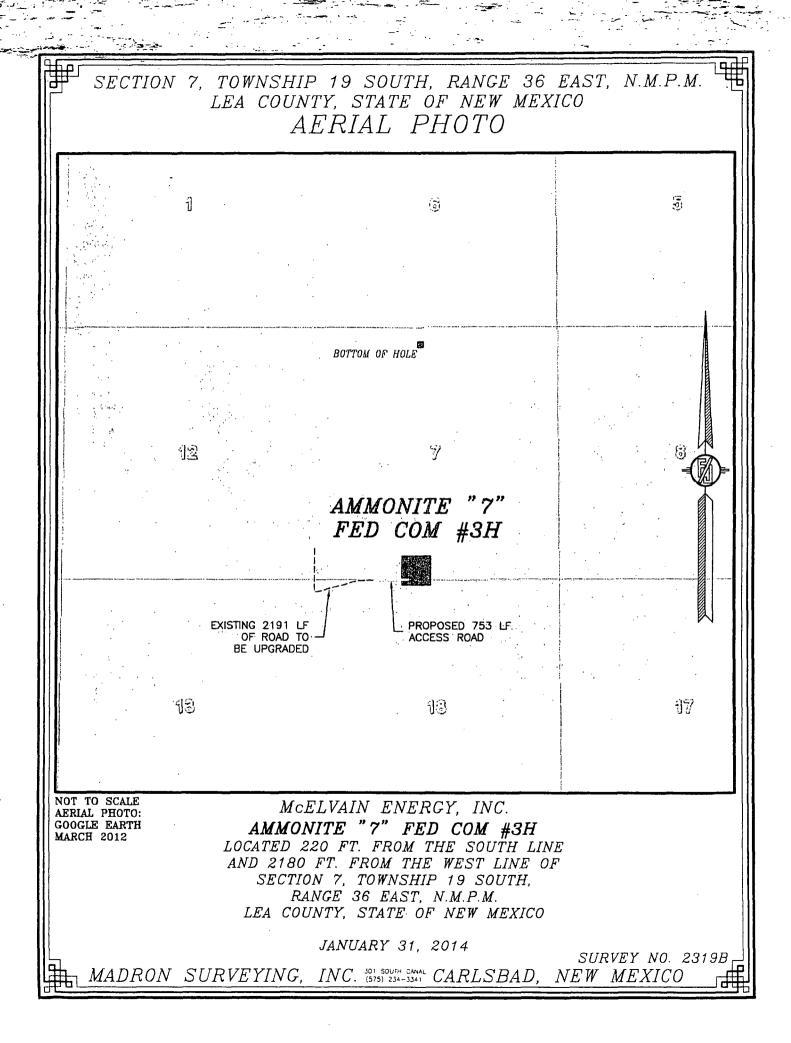
N89'09'04"E 2545.22 FT	N89'09'45"E 2647.79 FT	" OPERATOR CERTIFICATION
	N <sup>1</sup> QUARTER CORNER SEC. 7' NE CORNER SEC. 7 LAT. = 32'40'56.562"N   LAT. = 32'40'56.712"N LONC. = 103'23'77 824"N   LONC. = 103'23'06.851"W	I hereby certify that the information contained herein is are and complete to the best of my knowledge and belief, and that this organization either
NW CORNER SEC. 7	LONG. = $103^{\circ}23^{\circ}37.824^{\circ}W$   LONG. = $103^{\circ}23^{\circ}06.851^{\circ}W$	owns a working interest or unleased mineral interest in the land including
LAT. = 32'40'56.411"N		the proposed bottom hole location or has a right to drill this well at this
LONG. = 103'24'07.596"W BOFTOM LOI I BOFTOM OF HOLE BOTTOM OF FOUR		location pursuant to a contract with an owner of such a mineral or working
		interest, or 10 a voluntary pooling agreement or a compulsory pooling
		order heretofore entered by the division.
$\approx$ LAT. = <u>32;40'53.286"N</u>	+	dos TClanica 2/19/14
2646	LATITUDE AND LONGITUDE COORDINATES	Signature // Date
65	AMERICAN DATUM OF 1983 (NAD83).	
RODUCING AREA	COORDINATES ARE GRID (NAD83). BASIS	Joe T. Janica
-4 LOT 2	OF BEARING AND DISTANCES USED ARE NEW MEXICO STATE PLANE EAST	Printed Name
OJECT AREA	COORDINATES MODIFIED TO THE SURFACE.	joejanica@valornet.com
		E-mail Address
W QUARTER CORNER SEC. 7	$E_{2}$ QUARTER CORNER SEC. 7 LAT = 32'40'30.472''N	
LONG. = 103'24'07.583'W	LONG. = 103'23'06.796'W	SURVEYOR CERTIFICATION
		I hereby certify that the well location shown on this
		plat was plotted from field notes of actual surveys
S LOT 3		made by me or under my supervision, and that the
NOC 101 3		made by me of under my supervision, and that me
		計画 コンディ ふさ ホンゲン 二十二十
AMMONITE 7" FED COM	3H	JANUARY 31. 2014
ELEV. = 3759.5 LAT. = 32'40'06.111"N (NAC8)	3)	Date of Suivey
LAT. = 32'40'06.311"N (NAC23 LONG. = 103'23'2.074"W	3) 1	E 112/21
		A ANDI A
SW CORNER SEC. 7	THE REAL POL	- mart Manola
LAT. = 32 40'04.019"N	OUNDER CORNER SEC. 7 SE CORNER SEC. 7	A Car Ma grand
LONG. = 103'24'07.570'W	LAT = 32'40'04.255 LAT = 32'40'04.255	Signature and Seaf-of Protessional Surveyor:
	LONG. = 103'23'37.759'W LONG. = 103'23'06.707'W	Certificate Number: 44EIMON F. JÄRAMILLO, PLS 12797
S89'11'22'W 2548.91 FT	S89'16'06'W 2655.00 FT	SURVEY NO.23198

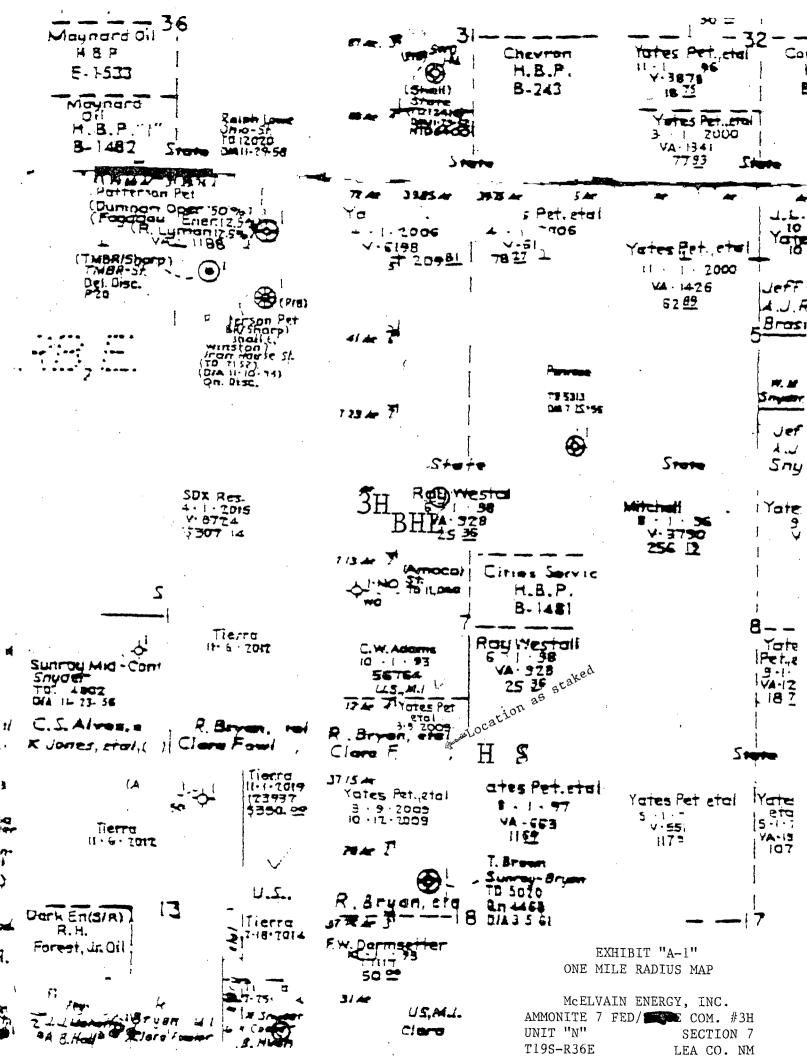
JUN 0 9 2014











. · ·				
			<b>a</b> *	*
				0 0 0
				× ×
		( , 20 \ 20 a a a a a a a a a a a a a a a a a a		
			*	× c
			S → 10CANY 3858'	
7				
and a second	······································			
		P FAP 28	36 31	
			1 m 22 67	A: A ARKANSAS 3 JUNCTION 3 C
S The second		9 10 11	12 3H 2 Existing OHL C 3H	Road 10 11.
3983' CLLQ. 4F (91)				MONUMENT
in the second se	19 20	21 22 22		21 22
•	30 -29		1ို မြ နေ့ စ	
				28 3758 & Jonument 2 Com
17. MOG		· · · · · · · · · · · · · · · · · · ·	36 • 31 • 32	33 ° ° ° ° ° ° 3 3 °
				COAR
	y milancov y De CO		EXHIBI'	
*			LOCATION & ACC	
	<b>5</b>		McELVAIN E AMMONITE 7 FED/ UNIT "N"	VERGY, INC. COM. #3H SECTION 7
			T19S-R36E	LEA CO. NM

