DISTRICT I
1625 N. French Dr., Hobbs, NM 86240 NORBS
Phone (676) 393-5161 Fax: (576) 393-0720
DISTRICT II
611 S. First St., Artesia, NM 86210 NN 16
Phone (573) 748-1203 Fax: (575) 748-9720
DISTRICT III
1000 Rio Brazos Rd., Agran

DISTRICT III 1000 Rto Brazos Rd., Aztec, NM 87410 Phone (505) 334-6178 Pax: (505) 334-6170

DISTRICT IV 1220 S. St. Francis Dr., Santa Fe, NM 87505 Phone (505) 476-3460 Pax: (505) 476-3452

State of New Mexico
Energy, Minerals and Natural Resources Department

Form C-102 Revised August 1, 2011

☐ AMENDED REPORT

Submit one copy to appropriate District Office

CONSERVATION DIVISION 1220 South St. Francis Dr.

Santa Fe, New Mexico 87505

WELL LOCATION AND ACREAGE DEDICATION PLAT

| 30-025- 16/90 2 | | Pool Code | Pool Name | Pool Name | | |
|--------------------------------|---------------|-----------|---------------------|-------------|--|--|
| 30-023- 4/9 | 22 | 44500 | Maljamar; Yeso West | | | |
| Property Code | Property Name | | | Well Number | | |
| 313362 | | GAR | 1 | | | |
| OGRID No. Operator Name 217817 | | | | Elevation | | |
| 21/81/ | | CON | 4033' | | | |

Surface Location

| UL or lot No. | Section | Township | Range | Lot Idn | Feet from the | North/South line | Feet from the | East/West line | County |
|---------------|---------|----------|-------|---------|---------------|------------------|---------------|----------------|--------|
| Р | 15 | 17 S | 32 E | | 685 | SOUTH | 140 | EAST | LEA |

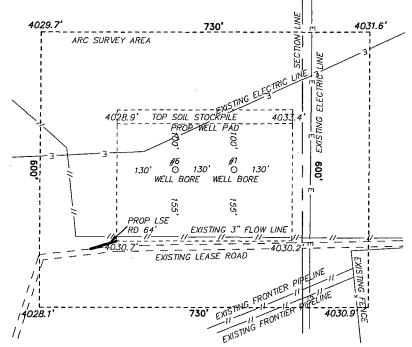
Bottom Hole Location If Different From Surface

| UL or lot No. | Section | Township | Range | Lot Idn | Feet from the | North/South line | Feet from the | East/West line | County |
|----------------|-----------|-------------|----------------|----------|---------------|------------------|---------------|----------------|--------|
| Р | 15 | 17 S | 32 E | | 354 | SOUTH | 353 | EAST | LEA |
| Dedicated Acre | s Joint o | r Infill Co | onsolidation (| Code Ore | ler No. | | | | |

NO ALLOWABLE WILL BE ASSIGNED TO THIS COMPLETION UNTIL ALL INTERESTS HAVE BEEN CONSOLIDATED OR A NON-STANDARD UNIT HAS BEEN APPROVED BY THE DIVISION

| | ON A NON-SIAN | DARD UNIT HAS BEE | | - DIVISION |
|--|--|---|--|---|
| N.: 670414.9 E.: 675366.1 NAD 27 | N.: 670429.4 E.: 678005.2 NAD 27 | | N.: 670432.9 E.: 680638.4 NAD 27 | OPERATOR CERTIFICATION I hereby certify that the information contained herein is true and complete to the best of my knowledge and belief, and that this organization either owns a working interest or unleased mineral interest in the land including the proposed bottom hole location or has a right to drill this well at this location pursuant to a contract with an owner of such a mineral or working interest, or to a voluntary pooling agreement or a compulsory pooling order heretofore entered by the division. |
| N.: 667776.5 E.: 675381.9 NAO 27 | | : | N.: 667794.3 E.: 88065.8 NAD 27 | Suppose Maunder Date Susan B. Maunder Printed Name Susan. B. Maunder @ Email Address Conocophillips. Com Surveyor Certification |
| | | PROPOSED BOTTOM HOLE LOCATION Lot - N 32*49*41.91" Long - W 103*44*48.59" NMSPCE- N 665571.9 (NAD-83) Lot - N 32*49*41.48" Long - W 103*44*46.78" NMSPCE- N 665507.5 (NAD-27) | | I hereby certify that the well location shown on this plat was plotted from field notes of actual surveys made by me or under my supervison, and that the same is true and correct to the best of my belief. Date Shrveyed the Signature & Sgal of |
| N.: 665134.5 E.: 675397.7 NAD 27 | N.: 665145.0 E.: 678028.2 NAD 27 | SURFACE LOCATION Lot - N 32'49'45.19" Long - W 103'44'46.10" NMSPCE - N 665903.6 E 721704.9 (NAD-83) Lot - N 32'49'44.75" Long - W 103'44'44.28" NMSPCE - N 665839.2 (NAD-27) | | Professional Surveys 4031.6 140 Certificate No. Gary L. Jones 7977 BASIN SURVEYS 28887 |

SECTION 15, TOWNSHIP 17 SOUTH, RANGE 32 EAST, N.M.P.M., WELL PAD LEA COUNTY, NEW MEXICO. VICINITY



CONOCO PHILLIPS GARNET FEDERAL #1 ELEV. - 4033'

Lat - N 32*49'45.19" Long - W 103*44'46.10" NMSPCE- N 665903.6 E 721704.9 (NAD-83)

Lat - N 32*49'44.75" Long - W 103*44'44.28" NMSPCE- N 665839.2 E 680526.6 (NAD-27)

Directions to Location:

FROM THE JUNCTION OF MESCALERO AND MALJAMAR, GO SOUTH 1.8 MILES TO A LEASE ROAD, GO EASTERLY 0.9 MILES TURNING NORTH 0.2 MILES TO PROPOSED LEASE ROAD.

Basin surveyS p.o. box 1786-hobbs, new mexico

W.O. Number: 28887—29074 Drawn By: J. SMALL

07-01-2013 Disk: JMS 28887 REVISED 7-31-13 Date:

200 200 400 FEET SCALE: 1" = 200

ConocoPhillips

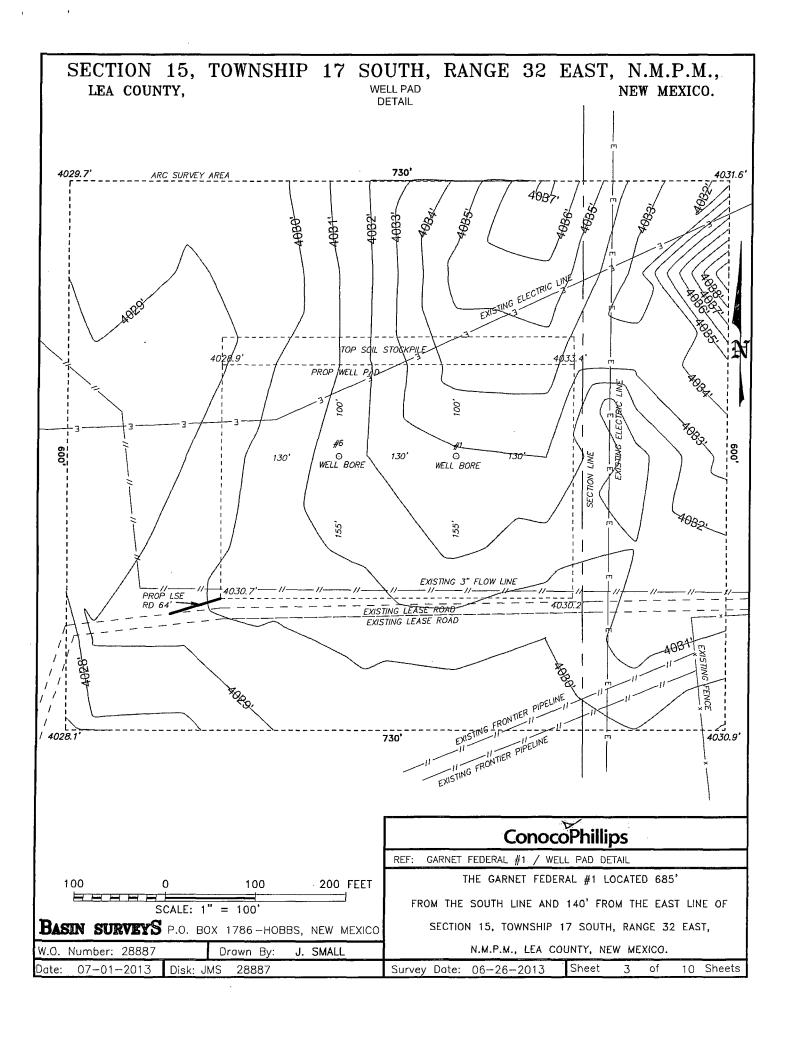
REF: GARNET FEDERAL #1 / WELL PAD VICINITY

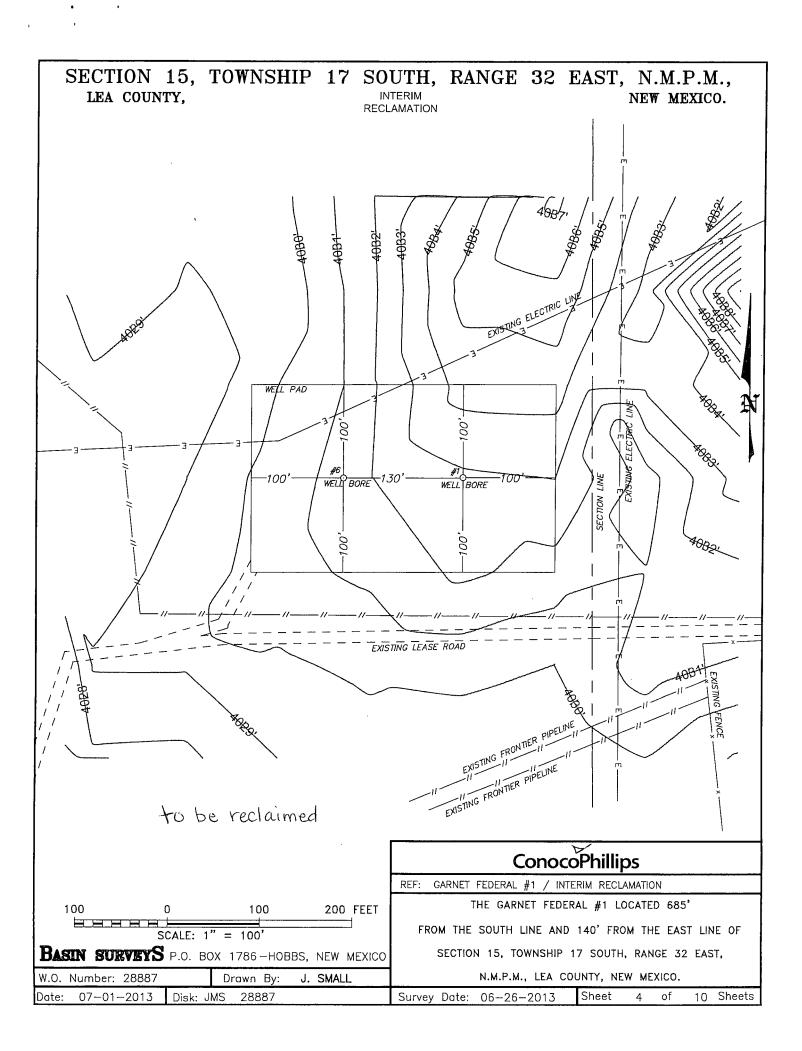
THE GARNET FEDERAL #1 LOCATED 685'

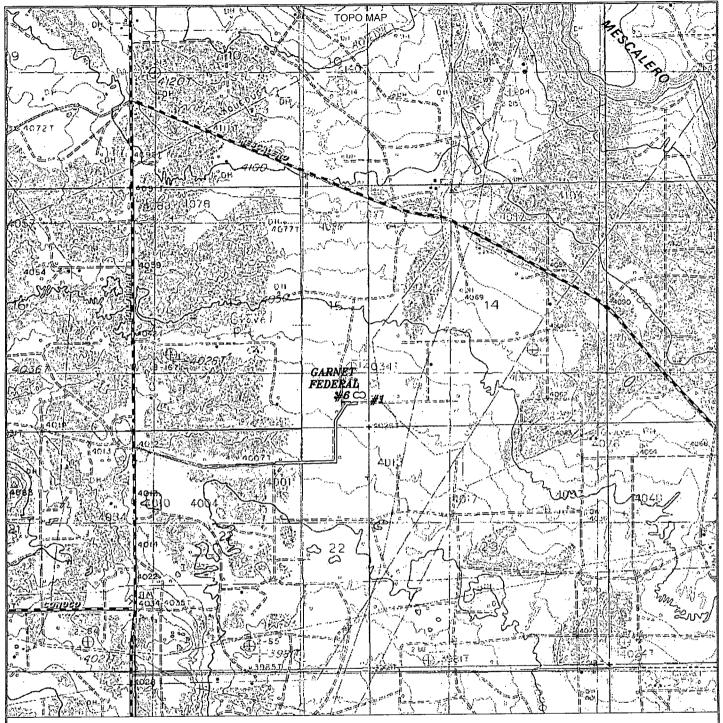
FROM THE SOUTH LINE AND 140' FROM THE EAST LINE OF SECTION 15, TOWNSHIP 17 SOUTH, RANGE 32 EAST,

N.M.P.M., LEA COUNTY, NEW MEXICO.

10 Sheets Survey Date: 06-26-2013 Sheet






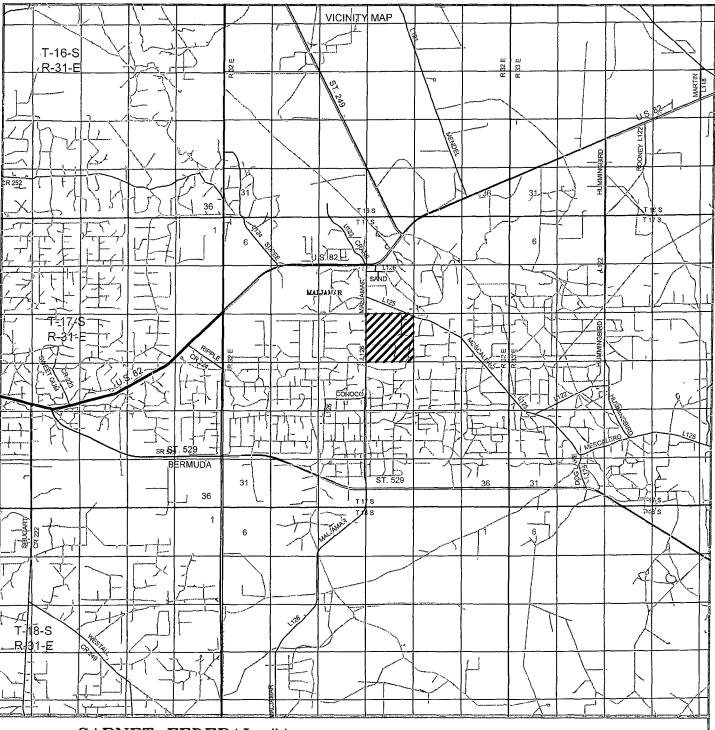




P.O. Box 1786 1120 N. West County Rd. Hobbs, New Mexico 88241 (575) 393-7316 - Office (575) 392-2206 - Fax basinsurveys.com

| W.O. Number: JMS 28887 |
|-------------------------|
| Survey Date: 06-26-2013 |
| Scale: 1" = 2000' |
| Date: 07-01-2013 |





GARNET FEDERAL #1


Located 685' FSL and 140' FEL Section 15, Township 17 South, Range 32 East, N.M.P.M., Lea County, New Mexico.



P.O. Box 1786 1120 N. West County Rd. Hobbs, New Mexico 88241 (575) 393-7316 - Office (575) 392-2206 - Fax basinsurveys.com


| W.O. Number: | JMS | 28887 |
|---------------|-------|---------|
| Survey Date: | 06-2 | 26-2013 |
| Scale: 1" = 2 | Miles | ľ |
| Date: 07-01- | -2013 | |




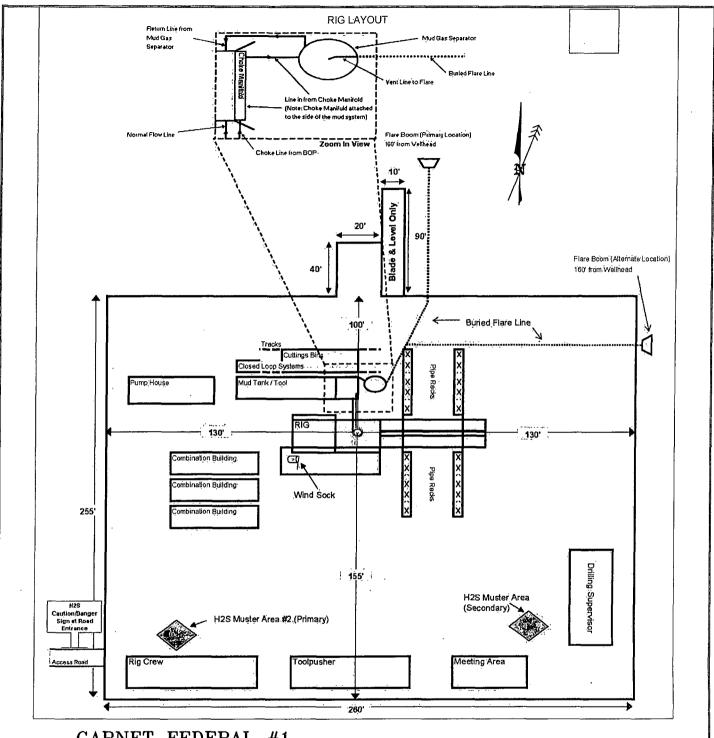


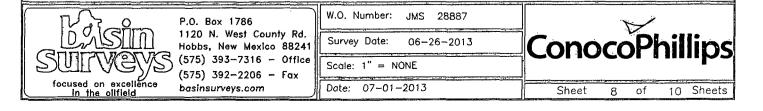



P.O. Box 1786 1120 N. West County Rd. Hobbs, New Mexico 88241 (575) 393-7316 — Office (575) 392-2206 — Fax basinsurveys.com














P.O. Box 1786 1120 N. West County Rd. Hobbs, New Mexico 88241 (575) 393-7316 - Office (575) 392-2206 - Fax basinsurveys.com

| W.O. Number: JMS 28887 | |
|-------------------------|---|
| Survey Date: 06-26-2013 | 3 |
| Scale: NONE | ľ |
| Date: 07-01-2013 | |





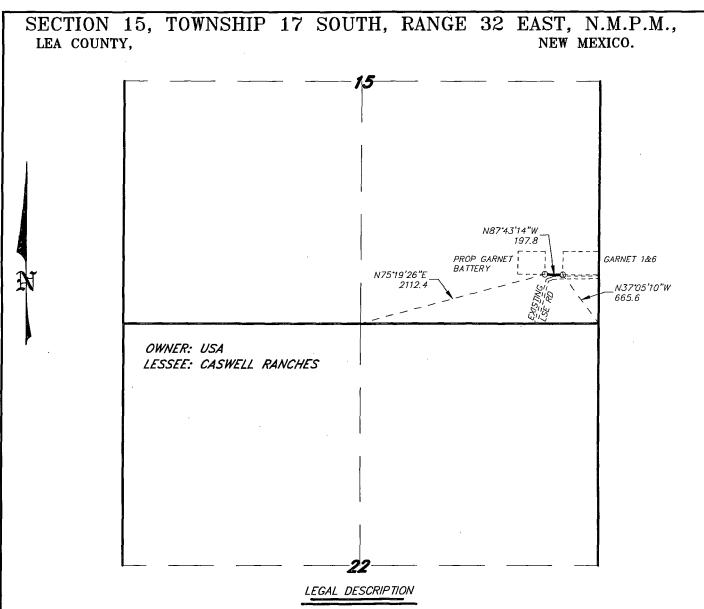


P.O. Box 1786 1120 N. West County Rd. Hobbs, New Mexico 88241 (575) 393-7316. — Office (575) 392-2206 — Fax basinsurveys.com

| | W.O. Number: JMS 28887 | |
|---|-------------------------|---|
| | Survey Date: 06-26-2013 | |
| | Scale: NONE | |
| J | Date: 07-01-2013 | ľ |

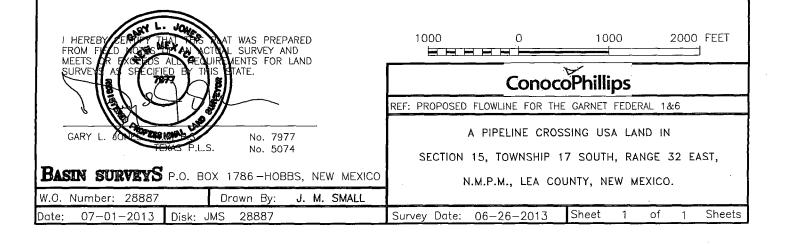


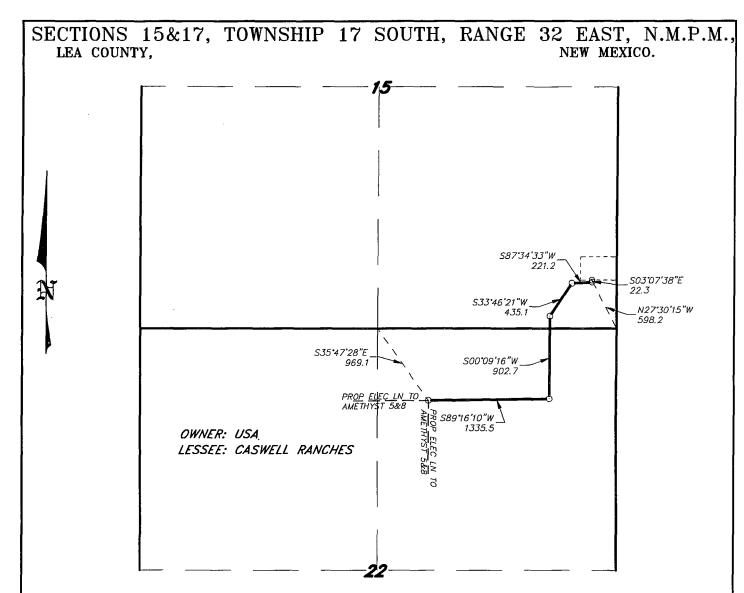
Sheet 10 of 10 Sheets



A STRIP OF LAND 30.0 FEET WIDE, LOCATED IN SECTION 15, TOWNSHIP 17 SOUTH, RANGE 32 EAST, N.M.P.M., LEA COUNTY, NEW MEXICO AND BEING 15.0 FEET LEFT AND RIGHT OF THE ABOVE PLATTED CENTERLINE SURVEY.

SECTION 15 = 197.8 FEET = 11.99 RODS = 0.04 MILES = 0.14 ACRES






LEGAL DESCRIPTION

A STRIP OF LAND 30.0 FEET WIDE, LOCATED IN SECTIONS 15&17, TOWNSHIP 17 SOUTH, RANGE 32 EAST, N.M.P.M., LEA COUNTY, NEW MEXICO AND BEING 15.0 FEET LEFT AND RIGHT OF THE ABOVE PLATTED CENTERLINE SURVEY.

SECTION 15 = 814.8 FEET = 49.38 RODS = 0.15 MILES = 0.56 ACRES SECTION 22 = 2102.0 FEET = 127.40 RODS = 0.40 MILES = 1.45 ACRES TOTAL = 2916.8 FEET = 176.78 RODS = 0.55 MILES = 2.01 ACRES



BASIN SURVEYS P.O. BOX 1786-HOBBS, NEW MEXICO

W.O. Number: 28887 Drawn By: J. M. SMALL

07-01-2013 28887

1000 1000 2000 FEET **Conoco**Phillips REF: PROPOSED ELECTRIC LINE FOR THE GARNET FEDERAL 1&6 AN ELECTRIC LINE CROSSING USA LAND IN SECTIONS 15&17, TOWNSHIP 17 SOUTH, RANGE 32 EAST,

N.M.P.M., LEA COUNTY, NEW MEXICO.

Sheet Sheets Survey Date: 06-26-2013

