DISTRICT I
1625 N. Freuch Dr., 11obbs, NM 88240
Phone: (575) 393-6161 Fax: (575) 393-0720
DISTRICT II
811 S. First St., Artesia, NM 88210
Phone: (575) 748-1283 Fax: (575) 748-9720
DISTRICT III
1000 Rio Brazos Road, Aztec, NM 87410
Phone: (505) 334-6178 Fax: (505) 334-6170

DISTRICT IV 1220 S. St. Francis Dr., Santa Fe, NM 87505 Phone: (505) 476-3460 Fax: (505) 476-3462

# State of New Mexico Energy, Minerals & Natural Resources Department OIL CONSERVATION DIVISION 1220 South St. Francis Dr. Santa Fe, New Mexico 87505

HOBBS OCD

Form C-102

Revised August 1, 2011

Submit one copy to appropriate
Onto District Office

SEP 1 1 2014

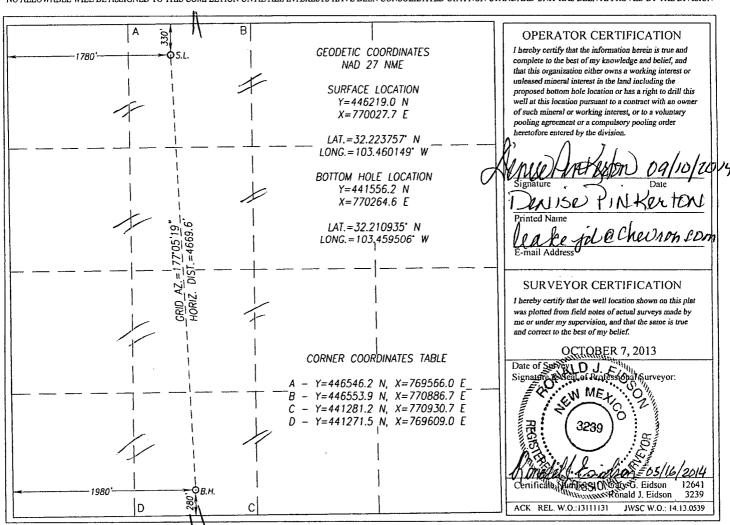
RECEIVED

□AMENDED REPORT

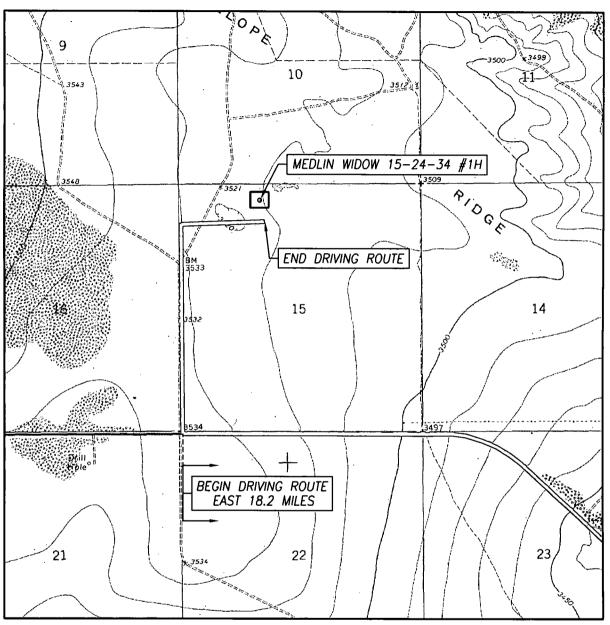
WELL LOCATION AND ACREAGE DEDICATION PLAT

API Number 70-025-42100			96 434 Radovillo: Bone Spring, N.							
Property Code		Property Name					0	Well Number		
3176930			MEDLIN WIDOW 15-24-34						1H	
OGRID No.			Operator Name						Elevation	
4323			CHEVRON USA INC.						3518'	
Surface Location										
UL or lot No.	Section	Township	Range	Lot ldn	Feet from the	North/South line	Feet from the	East/West lin	e County	
С	15	24-S	34-E		330	NORTH	1780	WEST	LEA	
Bottom Hole Location If Different From Surface										
UL or lot No.	Section	Township	Range	Lot Idn	Feet from the	North/South line	Feet from the	East/West lin	e County	
N	15	. 24-S	34-E		280	SOUTH	1980	WEST	LEA	
Dedicated Acres	Joint or	Infill C	Consolidation C	ode Ord	er No.					

NO ALLOWABLE WILL BE ASSIGNED TO THIS COMPLETION UNTIL ALL INTERESTS HAVE BEEN CONSOLIDATED OR A NON-STANDARD UNIT HAS BEEN APPROVED BY THE DIVISION



## LOCATION VERIFICATION MAP



SCALE: 1" = 2000'

WOODLEY FLAT, N.M.

CONTOUR INTERVAL: WOODLEY FLAT, N.M. - 10'

SEC. 15 TWP. 24-S RGE. 34-E

SURVEY N.M.P.M.

COUNTY LEA STATE NEW MEXICO

DESCRIPTION 330' FNL & 1780' FWL

ELEVATION 3518'

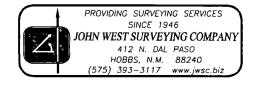
OPERATOR CHEVRON USA INC.

LEASE MEDLIN WIDOW 15-24-34

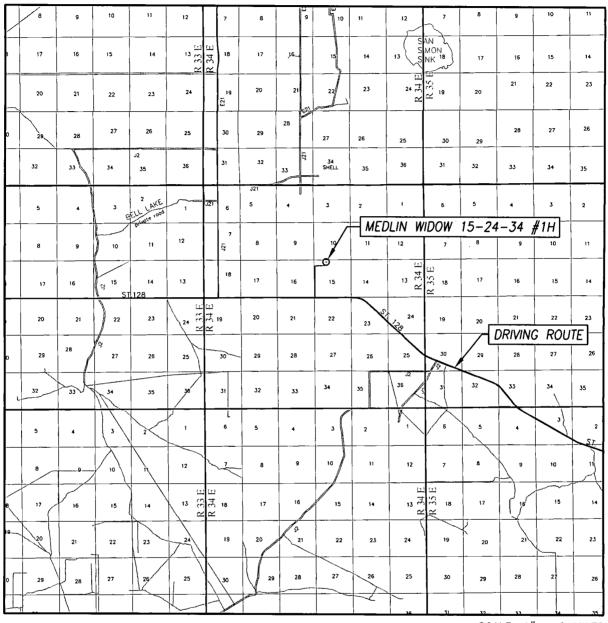
U.S.G.S. TOPOGRAPHIC MAP

#### DIRECTIONS TO LOCATION:

FROM THE INTERSECTION OF STATE HIGHWAY 18 AND STATE HIGHWAY 128, GO WEST APPROX. 18.2 MILES; TURN RIGHT AND GO NORTH APPROX. 0.9 MILES; TURN RIGHT AND GO EAST APPROX. 0.3 MILES. LOCATION IS APPROX. 400 FEET TO THE NORTH.

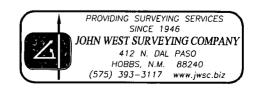


## VICINITY MAP

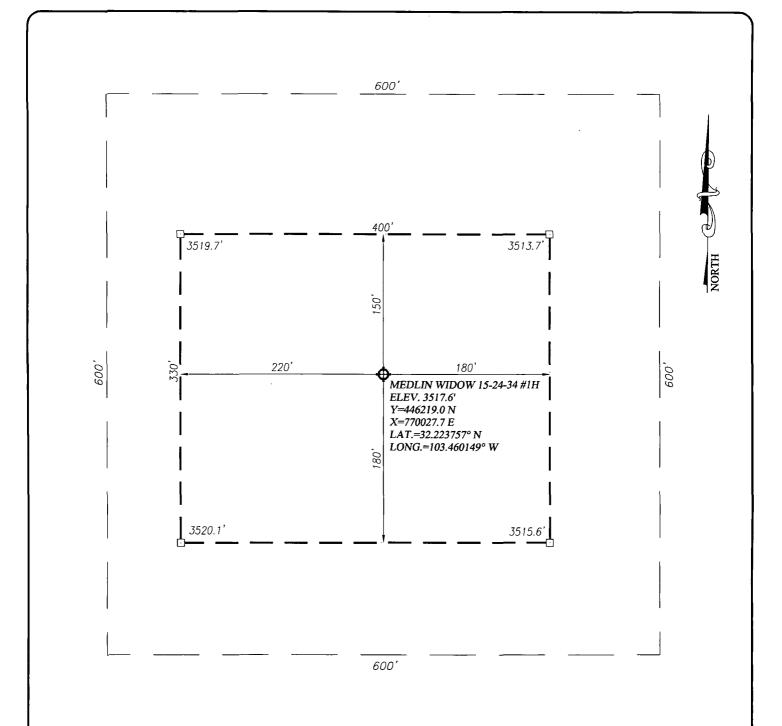


SCALE: 1" = 2 MILES

SEC. <u>15</u>	TWP. <u>24-S</u> RGE. <u>34-E</u>							
SURVEY	N.M.P.M.							
COUNTY _	LEA STATE NEW MEXICO							
DESCRIPTION	ON <u>330' FNL &amp; 1780' FWL</u>							
ELEVATION	3518'							
OPERATOR	CHEVRON USA INC.							
I FASE	MFDLIN WIDOW 15-24-34							







DIRECTIONS TO LOCATION:

FROM THE INTERSECTION OF STATE HIGHWAY 18 AND STATE HIGHWAY 128, GO WEST APPROX. 18.2 MILES; TURN RIGHT AND GO NORTH APPROX. 0.9 MILES; TURN RIGHT AND GO EAST APPROX. 0.3 MILES. LOCATION IS APPROX. 400 FEET TO THE NORTH.



PROVIDING SURVEYING SERVICES SINCE 1946

IOHN WEST SURVEYING COMPANY

412 N. DAL PASO HOBBS, N.M. 88240 (575) 393–3117 www.jwsc.biz 100 0 100 200 Feet

Scale: 1"=100'

### CHEVRON USA INC.

MEDLIN WIDOW 15-24-34 #1H WELL LOCATED 330 FEET FROM THE NORTH LINE AND 1780 FEET FROM THE WEST LINE OF SECTION 15, TOWNSHIP 24 SOUTH, RANGE 34 EAST, N.M.P.M., LEA COUNTY, NEW MEXICO

