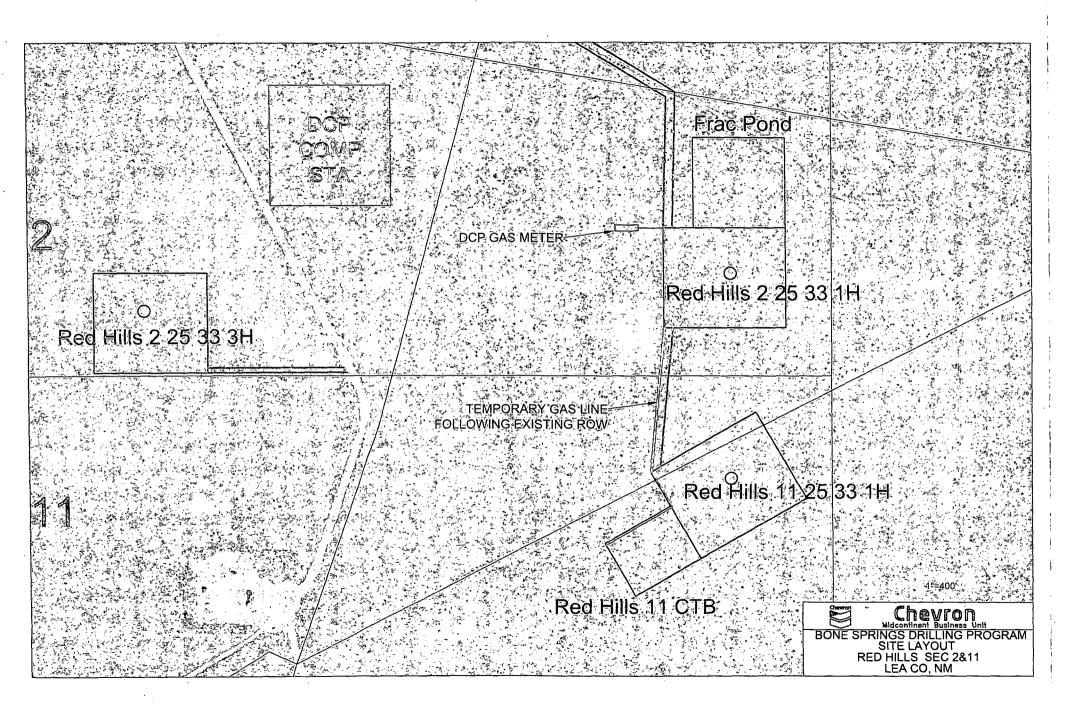
		OCD-HO	BBS		
	DEPARTMENT OF THE INTERIOR BUREAU OF LAND MANAGEMENT SUNDRY NOTICES AND REPORTS ON MELLS		FORM APPROVED OMB NO. 1004-0135 Expires: July 31, 2010		
SUMDOV			10 00B	5. Lease Serial No. NMNM19859	
Do not use the abandoned w	nis form for proposals to ell. Use form 3160-3 (AP	drill or to re-enter an HOBI D) for such proposals.	35 OCD	6. If Indian, Allottee	or Tribe Name
SUBMIT IN TR	PIPLICATE -Other instruc	ctions on reverse side, EP	y 8 2014	7. If Unit or CA/Agree	ement, Name and/or No.
Type of Well ☐ Gas Well ☐ O	ther	REC	EIVED	8. Well Name and No RED HILLS 11 2	5 33 FEDERALCOM 1H
Name of Operator CHEVRON USA INC		CINDY HMURILLO RAMURILLO@CHEVRON.COM		9. API Well No. 30-025-41848	•
3a. Address 1616 W. BENDER BLVD HOBBS, NM 88240		3b. Phone No. (include area code) Ph: 575-263-0431 Fx: 575-263-0445		10. Field and Pool, or RED HILLS/UP	Exploratory PER BS SHAIE
4. Location of Well <i>(Footage, Sec.)</i> Sec 11 T255 R33E Mer NMF 32.151120 N Lat, 103.53569	NENE 430FNL 340FEL			11. County or Parish, LEA COUNTY,	
12. CHECK APP	ROPRIATE BOX(ES) TO	O INDICATE NATURE OF N	OTICE, RE	EPORT, OR OTHE	R DATA
TYPE OF SUBMISSION	. ,	TYPE OF	ACTION		-
Notice of Intent	☐ Acidize	☐ Deepen	☐ Producti	on (Start/Resume)	☐ Water Shut-Off
	☐ Alter Casing	☐ Fracture Treat	☐ Reclama	ation	■ Well Integrity
☐ Subsequent Report	☐ Casing Repair	■ New Construction	☐ Recomp		
☐ Final Abandonment Notice	☐ Change Plans	Plug and Abandon	•	arily Abandon	t
	☐ Convert to Injection	☐ Plug Back	☐ Water D		
Attach the Bond under which the we following completion of the involve testing has been completed. Final A determined that the site is ready for CHEVRON USA INC. IS RECCHEVRON WILL LAY A FLE SECT 11 T25S R 33E TO DO	nally or recomplete horizontally, or will be performed or provide d operations. If the operation resident bandonment Notices shall be file final inspection.) QUESTINGA TEMPORAL X PIPEALONG EXISTNO CP'S SALES METER LOCA	give subsurface locations and measure the Bond No. on file with BLM/BIA sults in a multiple completion or record only after all requirements, including the completion of the	ed and true ver Required sub mpletion in a n- ng reclamation NT ON THE 1 CENTRAL E WHERE I	rical depths of all pertir sequentreports shall be ew interval, a Form 316 , have been completed, E ABOVEWELL: TANK BATTERY I T WILL BE SOLD.	ent markers and zones. filed within 30 days 0-4 shall be filed once and the operator has OCATED IN THE
TO GET THEIRROW REAP INSTALLED IN TIME FOR G LINE ON THE ROAD. IF YOU CHEVRON AT 432-687-7945	PROVED BY THE BLM. T AS SALES. NO EXISTING J SHOULD HAVE ANY AD GOR CELL AT 432-55308	LEASE MEASUREMENTIS I HEY ANTIQPATE THEY WIL DISTURBANCE WILL BE NE DDITIONAL QUESTIONSPLE 17	L NOT HAV EEDEDAS ('E THE ROW OR P CHEVRON WILLL	'IPE AY THE
Willife BJB 8/27	114	SEE ATTAC	CHED F	OR	
ARCH SKG 8/27	14	CONDITION			

WD C

KAKS -					
14. I hereby certify that the	ne foregoing is true and correct. Electronic Submission #256886 verifie For CHEVRONUSA IN Committed to AFMSS for processing	C, sen	t to the Hobbs		
Name(Printed/Typed)	CINDY HMURILLO	Title	PERMITTING SPECIALIST		
Signature	(Electronic Submission)	Date	08/13/2014		·
	THIS SPACE FOR FEDERA	AL OR	STATE OFFICE USE		
Approved By	Whatlock 2	Title	EPS		8/28/14
Conditions of approval, if ar certify that the applicant hol	ny, are attached. Approval of this notice does not warrant or ds legal or equiable title to those rights in the subject lease icant to conduct operations thereon.	Office	CFO	LA	

Title 18 U.S.C. Section 1001 and Title 43 U.S.C. Section 1212, make it a crime for any person knowingly and willfully to make to any department or agency of the United States any false, fictitious or fraudulent statements or representations as to any matter within its jurisdiction.





21/2014	DEPARTMENT OF THE INTERIOR Mail - Red Hills 11 Off Lease Measurement				
3	State of Now Masking -511-5 -511-5 -511-5 -5-11-5 -5		•		
' LEA	NMNM-19859 E 153 39 Fed 05 05 154 154 154 154 154 154 154 154 154 15		7 725S R34E		
	T25S-R33E				
15		13	18		

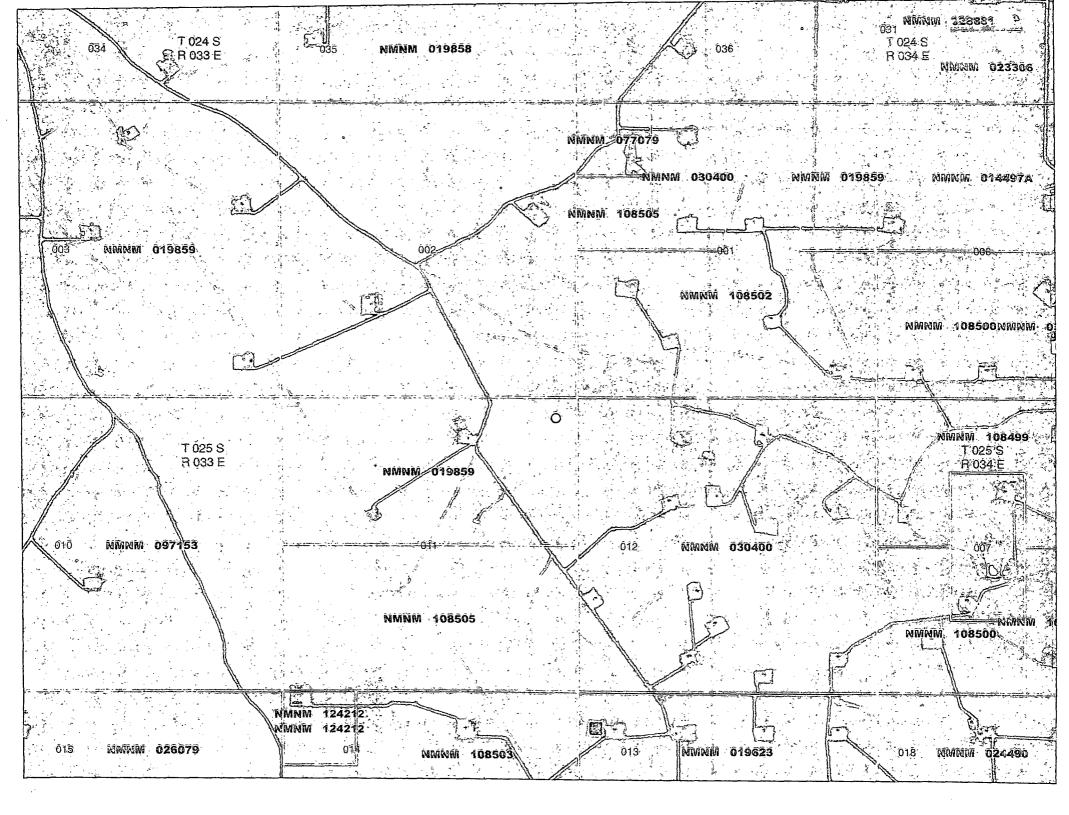
Thanks,

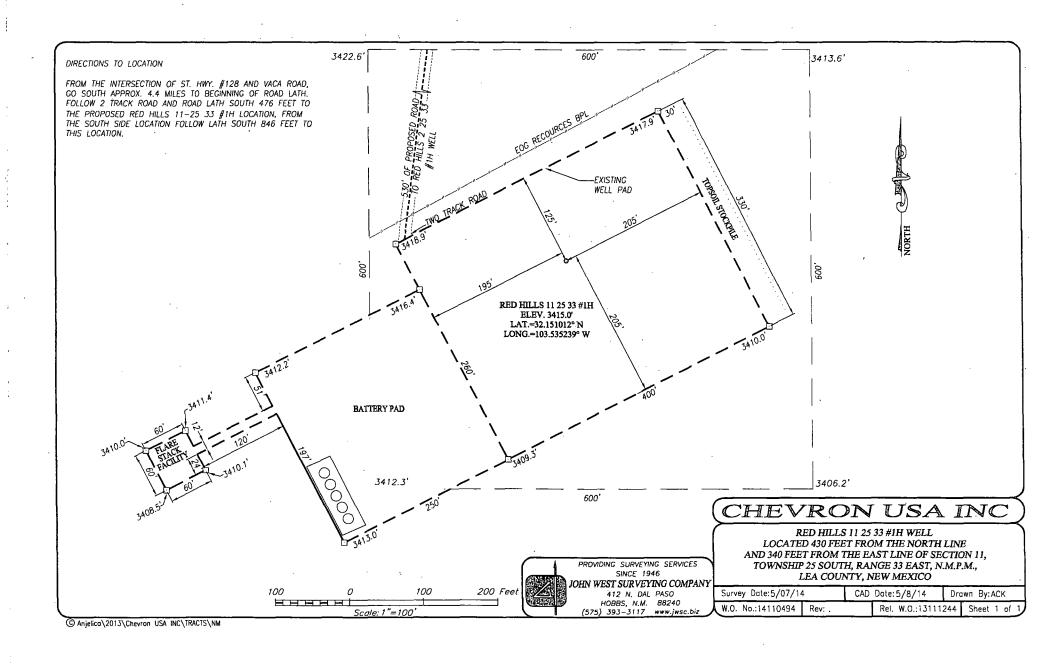


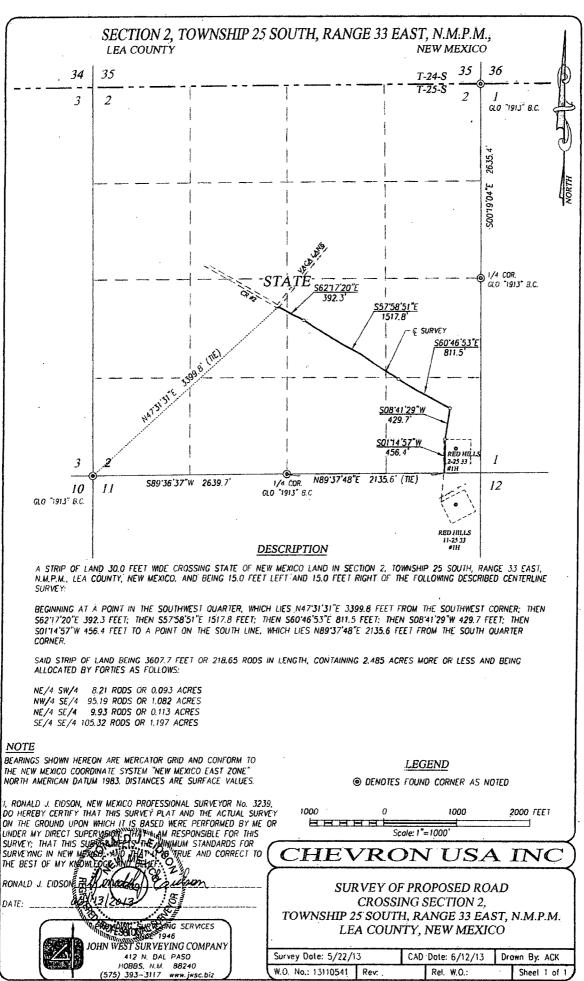
Cindy Herrera-Murillo

Permitting Specialist

3	Roll Hills 2-26-20 State Milk.	1 DCP METER	
LEA	Red Fills 11 CTB NAME 11-33 Feet Com #1H	4" Flexpipe following road ROW	7 7255 R34E
ī ģ	T25S-R33E	* 3	18







© Anjelica\2013\Chevron U.S.A\Easement\NM

BLM LEASE NUMBER:NMNM 19859

COMPANY NAME: Chevron USA

ASSOCIATED WELL NAME: Red Hills 11 25 33 Federal Com 1H

STANDARD STIPULATIONS FOR SURFACE INSTALLED PIPELINES

A copy of the application (Grant, Sundry Notice, APD) and attachments, including stipulations, survey plat and/or map, will be on location during construction. BLM personnel may request to you a copy of your permit during construction to ensure compliance with all stipulations.

Holder agrees to comply with the following stipulations to the satisfaction of the Authorized Officer:

- 1. The holder shall indemnify the United States against any liability for damage to life or property arising from the occupancy or use of public lands under this grant.
- 2. The holder shall comply with all applicable Federal laws and regulations existing or hereafter enacted or promulgated. In any event, the holder shall comply with the Toxic Substances Control Act of 1976 as amended, 15 USC 2601 et seq. (1982) with regards to any toxic substances that are used, generated by or stored on the right-of-way or on facilities authorized under this right-of-way grant. (See 40 CFR, Part 702-799 and especially, provisions on polychlorinated biphenyls, 40 CFR 761.1-761.193.) Additionally, any release of toxic substances (leaks, spills, etc.) in excess of the reportable quantity established by 40 CFR, Part 117 shall be reported as required by the Comprehensive Environmental Response, Compensation, and Liability Act, section 102b. A copy of any report required or requested by any Federal agency or State government as a result of a reportable release or spill of any toxic substances shall be furnished to the authorized officer concurrent with the filing of the reports to the involved Federal agency or State government.
- 3. The holder agrees to indemnify the United States against any liability arising from the release of any hazardous substance or hazardous waste (as these terms are defined in the Comprehensive Environmental Response, Compensation and Liability Act of 1980, 42 U.S.C. 9601, et seq. or the Resource Conservation and Recovery Act, 42 U.S.C. 6901, et seq.) on the Right-of-Way (unless the release or threatened release is wholly unrelated to activity of the Right-of-Way holder's activity on the Right-of-Way), or resulting from the activity of the Right-of-Way holder on the Right-of-Way. This agreement applies without regard to whether a release is caused by the holder, its agent, or unrelated third parties.
- 4. The holder shall be liable for damage or injury to the United States to the extent provided by 43 CFR Sec. 2883.1-4. The holder shall be held to a standard of strict liability for damage or injury to the United States resulting from pipe rupture, fire, or spills caused or substantially aggravated by any of the following within the right-of-way or permit area:
 - a. Activities of the holder including, but not limited to construction, operation, maintenance,

and termination of the facility.

- b. Activities of other parties including, but not limited to:
 - (1) Land clearing.
 - (2) Earth-disturbing and earth-moving work.
 - (3) Blasting.
 - (4) Vandalism and sabotage.
- c. Acts of God.

The maximum limitation for such strict liability damages shall not exceed one million dollars (\$1,000,000) for any one event, and any liability in excess of such amount shall be determined by the ordinary rules of negligence of the jurisdiction in which the damage or injury occurred.

This section shall not impose strict liability for damage or injury resulting primarily from an act of war or from the negligent acts or omissions of the United States.

- 5. If, during any phase of the construction, operation, maintenance, or termination of the pipeline, any oil, salt water, or other pollutant should be discharged from the pipeline system, impacting Federal lands, the control and total removal, disposal, and cleaning up of such oil, salt water, or other pollutant, wherever found, shall be the responsibility of the holder, regardless of fault. Upon failure of the holder to control, dispose of, or clean up such discharge on or affecting Federal lands, or to repair all damages resulting therefrom, on the Federal lands, the Authorized Officer may take such measures as he deems necessary to control and clean up the discharge and restore the area, including, where appropriate, the aquatic environment and fish and wildlife habitats, at the full expense of the holder. Such action by the Authorized Officer shall not relieve the holder of any responsibility as provided herein.
- 6. All construction and maintenance activity will be confined to the authorized right-of-way width of ______ feet. If the pipeline route follows an existing road or buried pipeline right-of-way, the surface pipeline must be installed no farther than 10 feet from the edge of the road or buried pipeline right-of-way. If existing surface pipelines prevent this distance, the proposed surface pipeline must be installed immediately adjacent to the outer surface pipeline. All construction and maintenance activity will be confined to existing roads or right-of-ways.
- 7. No blading or clearing of any vegetation will be allowed unless approved in writing by the Authorized Officer.
- 8. The holder shall install the pipeline on the surface in such a manner that will minimize suspension of the pipeline across low areas in the terrain. In hummocky of duney areas, the pipeline will be "snaked" around hummocks and dunes rather then suspended across these features.
- 9. The pipeline shall be buried with a minimum of <u>24</u> inches under all roads, "two-tracks," and trails. Burial of the pipe will continue for 20 feet on each side of each crossing. The condition of the road, upon completion of construction, shall be returned to at least its former state with no bumps or dips remaining in the road surface.

- 10. The holder shall minimize disturbance to existing fences and other improvements on public lands. The holder is required to promptly repair improvements to at least their former state. Functional use of these improvements will be maintained at all times. The holder will contact the owner of any improvements prior to disturbing them. When necessary to pass through a fence line, the fence shall be braced on both sides of the passageway prior to cutting of the fence. No permanent gates will be allowed unless approved by the Authorized Officer.
- 11. In those areas where erosion control structures are required to stabilize soil conditions, the holder will install such structures as are suitable for the specific soil conditions being encountered and which are in accordance with sound resource management practices.
- 12. Excluding the pipe, all above-ground structures not subject to safety requirement shall be painted by the holder to blend with the natural color of the landscape. The paint used shall be a color which simulates "Standard Environmental Colors" **Shale Green**, Munsell Soil Color No. 5Y 4/2; designated by the Rocky Mountain Five State Interagency Committee.
- 13. The pipeline will be identified by signs at the point of origin and completion of the right-of-way and at all road crossings. At a minimum, signs will state the holder's name, BLM serial number, and the product being transported. Signs will be maintained in a legible condition for the life of the pipeline.
- 14. The holder shall not use the pipeline route as a road for purposes other than routine maintenance as determined necessary by the Authorized Officer in consultation with the holder. The holder will take whatever steps are necessary to ensure that the pipeline route is not used as a roadway.
- 15. Any cultural and/or paleontological resource (historic or prehistoric site or object) discovered by the holder, or any person working on his behalf, on public or Federal land shall be immediately reported to the authorized officer. Holder shall suspend all operations in the immediate area of such discovery until written authorization to proceed is issued by the authorized officer. An evaluation of the discovery will be made by the authorized officer to determine appropriate cultural or scientific values. The holder will be responsible for the cost of evaluation and any decision as to proper mitigation measures will be made by the authorized officer after consulting with the holder.
- 16. The operator shall be held responsible if noxious weeds become established within the areas of operations. Weed control shall be required on the disturbed land where noxious weeds exist, which includes the roads, powerline corridor, and adjacent land affected by the establishment of weeds due to this action. The operator shall consult with the Authorized Officer for acceptable weed control methods, which include following EPA and BLM requirements and policies.
- 17. Surface pipelines must be less than or equal to 4 inches and a working pressure below 125 psi.

18. Special Stipulations:

a. <u>Lesser Prairie-Chicken:</u> Oil and gas activities will not be allowed in lesser prairie-chicken habitat during the period from March 1st through June 15th annually. During that period, other activities that produce noise or involve human activity, such as the maintenance of oil and gas facilities and pipeline, road, and well pad construction, will be allowed except between 3:00 am and 9:00 am. The 3:00 am to 9:00 am restriction will not apply to normal, around-the-clock operations, such as venting, flaring, or pumping, which do not require a human presence during this period. Normal vehicle use on existing roads will not be restricted.