District I
1625 N. French Dr., Hobbs, NM 88240
Phone: (575) 393-6161 Fax: (575) 393-0720
District II
811 S. First St., Artesia, NM 88210
Phone: (575) 748-1283 Fax: (575) 748-9720
District III
1000 Rio Brazos Road, Artec, NM 87410
Phone: (505) 334-6178 Fax: (505) 334-6170
District IV
1220 S. St. Francis Dr., Santa Fe, NM 87505

Phone: (505) 476-3460 Fax: (505) 476-3462

State of New Mexico

Energy, Minerals & Natural Resources Department

OIL CONSERVATION DIVISION 12 2014

1220 South St. Francis Dr.

Santa Fe, NM 87505

RECEIVED

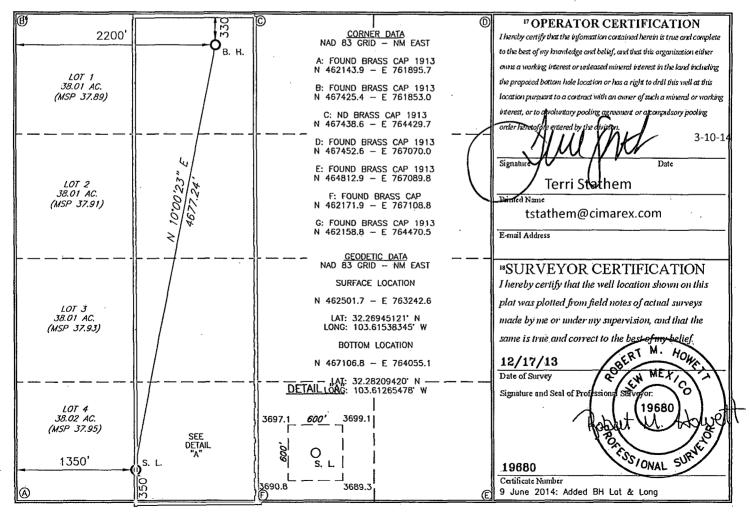
Form C-102
Revised August 1, 2011
Submit one copy to appropriate
District Office

☐ AMENDED REPORT

WELL LOCATION AND ACREAGE DEDICATION PLAT

				JUATIO	IN WIND WOL	TRACE DEDIC	ATIONTLA	<b></b> .		
1 API Number				<sup>2</sup> Pool Cod						
30025- <b>42.08</b>			3	9667	14 10	RIPLEXT	BONE.	Spane,	WEST	
39096				TRIS	5 Property I		<sup>6</sup> Well Number #7			
<sup>7</sup> OGRID №. 215099				CI	·	<sup>9</sup> Elevation 3693'				
					<sup>10</sup> Surface l	Location				
UL or lot no.	Section	Township	Range	Lot Idr	Feet from the	North/South line	Feet from the	East/West lin	e County	
N	30	23-5	S 33-E		350'	SOUTH	1350'	WEST	LEA	
<sup>11</sup> Bottom Hole Location If Different From Surface										
UL or lot no.	Section	Township	Range	Lot Id:	Feet from the	North/South line	Feet from the	East/West lin	e County	
C	30	23-S	33-E		330'	NORTH	2200'	WEST	LEA	
12 Dedicated Acres	s 13 Joint or	r Infili	<sup>14</sup> Consolidation	Code 15 O	rder No.					
160					NSL	Pending				

No allowable will be assigned to this completion until all interests have been consolidated or a non-standard unit has been approved by the division.



DISTRICT I 1626 N. French Dr., Hobbs, NM 68240

DISTRICT II 1501 W. Grand Avenue, Artesia, NM 88210

DISTRICT III 1000 Rio Brazos Rd., Aztec, NM 87410

DISTRICT IV 1220 S. St. Francis Dr., Santa Fe. NH 87505 Development Plan for Project Area BBS OCD

State of New Mexico
Energy, Minerals and Natural Resources Department

SEP sugmit sono copy to appropriate District Office

# OIL CONSERVATION DIVISION

1220 South St. Francis Dr. Santa Fe, New Mexico 87505

RECEIVED

WELL LOCATION AND ACREAGE DEDICATION PLAT

☐ AMENDED REPORT

Revised July 16, 2010

Form C-102

API Number 30-025-41175	Pool Code 96674	Pool Name		
		Triplex; Bone Spring	<del></del>	
Property Code	Property		Well Number	
39896	TRISTE DRAW	30 FEDERAL	2H	
OGRID No.	Operator	Name	Elevation	
215099	CIMAREX ENERGY C	O. (	3696'	

#### Surface Location

ĺ	UL or lot No.	Section	Township	Range	Lot Idn	Feet from the	North/South line	Feet from the	East/West line	County
	Ŋ	30	23 S	33 E		330	SOUTH	1980	WEST	LEA

### Bottom Hole Location If Different From Surface

UL or lot No	Section	Township	Range	Lot Idn	Feet from the	North/South line	Feet from the	East/West line	County
С	30	23 S	33 E		340	NORTH	1970	WEST	LEA
Dedicated A	res Joint	r Infill	Consolidation	Code Or	der No.				
160									

NO ALLOWABLE WILL BE ASSIGNED TO THIS COMPLETION UNTIL ALL INTERESTS HAVE BEEN CONSOLIDATED OR A NON-STANDARD UNIT HAS BEEN APPROVED BY THE DIVISION

		<b>S</b>	
1970′	340, B.H.		OPERATOR CERTIFICATION  I hereby certify that the information contained herein is true and complete to the best of my knowledge and belief, and that this organization either owns a working interest or unleased mineral interest in the land including the proposed bottom hole location or has a right to drill this well at this location pursuant to a contract with an owner of such a mineral or working interest, or to a voluntary pooling agreement or a compulsory pooling order heretofore entered by the division.
			4-9-14 Signature Date Aricka Easterling Printed Name aeasterling@cimarex.com Email Address
	4621.5'		 SURVEYOR CERTIFICATION  I hereby certify that the well location shown on this plat was plotted from field notes of actual surveys made by me or under my supervison and that the same is true and correct to the best of my belief.
	3701.3' 3698.8'	SURFACE LOCATION Lat - N 32'16'09.93"	Date Surveyor Merico
1980'	5.L.\ 5.L.\ 3692.9'—3694.9'—	Long — W 103'36'47.96" NMSPCE — N 462496.1 E 763879.4 (NAD-83)	Certificate No. Gary L. Jones 7977  BASIN SURVEYS 25889

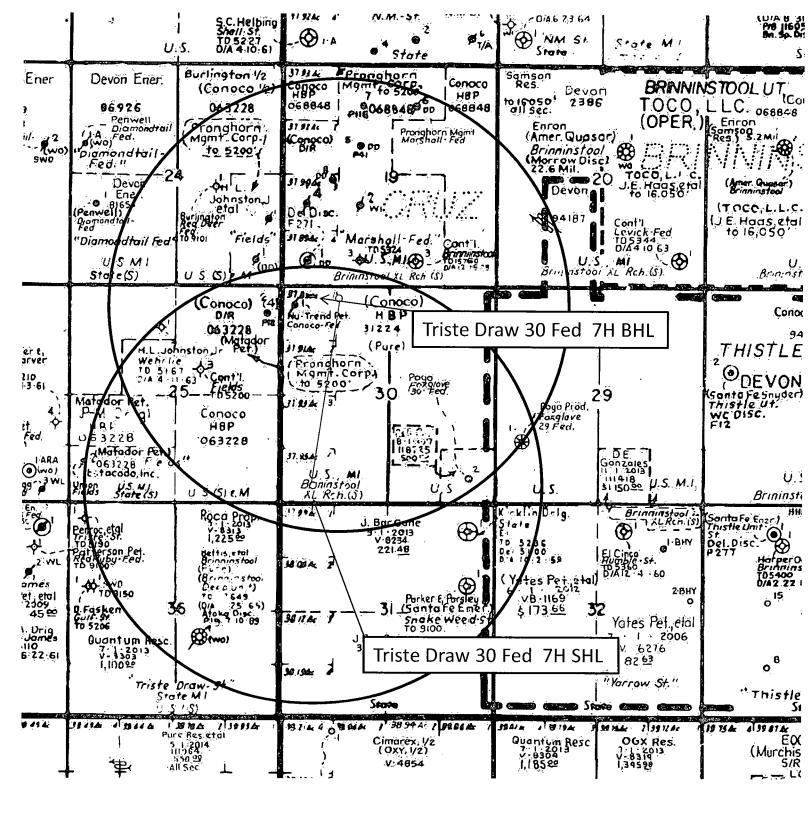
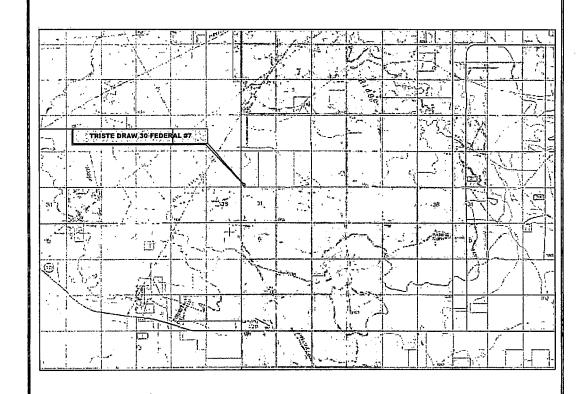


Exhibit A – One-Mile Radius Map
Triste Draw 30 Federal 7H
Cimarex Energy Co.
30-23S-33E
SHL 350 FSL & 1350 FWL
BHL 330 FNL & 2200 FWL
Lea County, NM

## CIMAREX ENERGY COMPANY

General Highway Map
TRISTE DRAW 30 FEDERAL #7
(350' FSL & 1350' FWL)
Section 30, T-23-S, R-33-E
N. M. P. M., Lea Co., New Mexico



Copyright 2013 - All Rights Reserved

NO. REVISION DATE
JOB NO.: LS130530

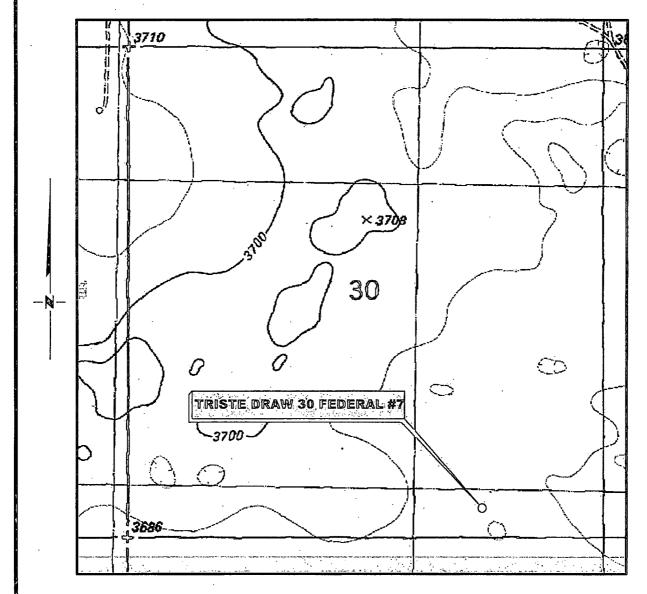
PROSPERITY CONSULTANTS, LLC



SCALE: NOT TO SCALE
DATE: 12-17-13
SURVEYED BY: GB/IE
DRAWN BY: JF
APPROVED BY: LWB
SHEET: 1 OF 1

DWG. NO.: 130530(#7) 3801 Doris Lane, Round Rock, Texas 78664 | Firm No.: TX 10193838 NM 4655451 | (512) 992-2087

# LOCATION VERIFICATION MAP



SECTION 30, TWP. 23 SOUTH, RGE. 33 EAST, N. M. P. M., LEA COUNTY, NEW MEXICO

OPERATOR: <u>CIMAREX ENERGY CO.</u>

LEASE: TRISTE DRAW 30 FEDERAL

WELL NO.: \_ 7

ELEVATION: 3693'

LOCATION: 350' FSL & 1350' FWL

CONTOUR INTERVAL: 10'

USGS TOPO. SOURCE MAP: Tip Top Wells, NM (1984)

Copyright 2012 - All Rights Reserved

NO. REVISION DATE
JOB NO.: LS130532

DWG. NO.: 130532LVM

PROSPERITY CONSULTANTS, LLC

2251 Double Creek Drive, Suite 602, Round Rock, Texas 78664



o (512) 992-2087 f (512) 251-2518

SCALE: 1" = 1000'

DATE: 12/17/13

SURVEYED BY: GB/IE

DRAWN BY: JC

APPROVED BY: LWB

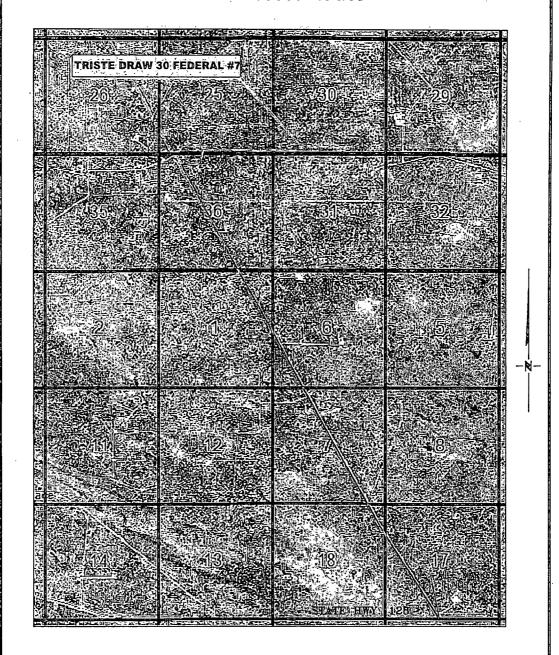
SHEET: 1 OF 1

Exhibit C

# VICINITY MAP

NOT TO SCALE

# **Public Access Route**



SECTION 30, TWP. 23 SOUTH, RGE. 33 EAST, N. M. P. M., LEA COUNTY, NEW MEXICO

OPERATOR: CIMAREX ENERGY CO.
LEASE: TRISTE DRAW 30 FED

LOCATION: 350' FSL & 1350' FWL

ELEVATION: 3693'

Copyright 2013 - All Rights Reserved

NO. REVISION DATE
JOB NO.: LS130532

DWG. NO.: 130532VM

WELL NO.: \_ 7

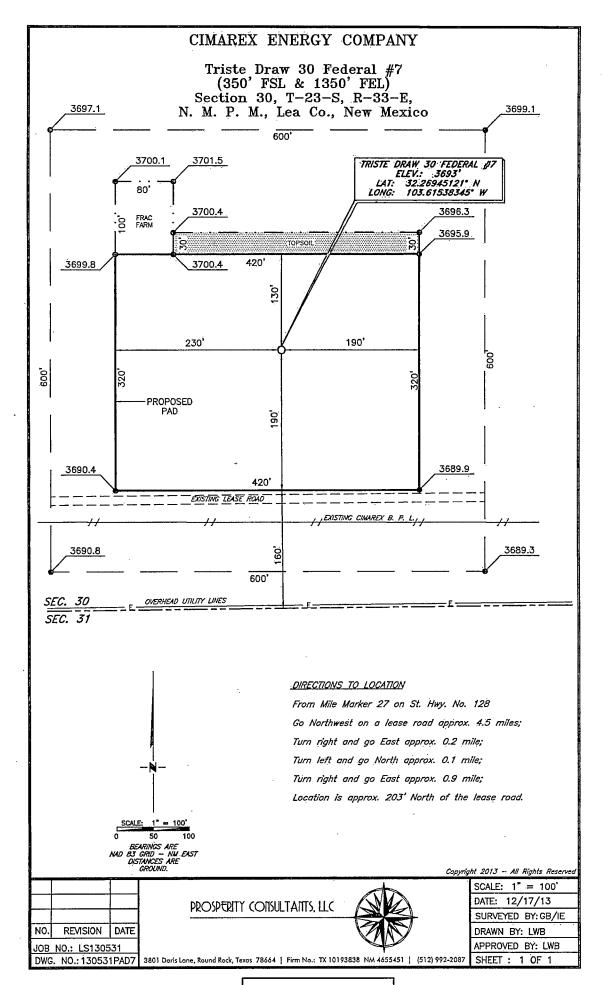
PROSPERITY CONSULTANTS, LLC



SCALE: 1' = 1000'
DATE: 12/17/13
SURVEYED BY: GB/IE
DRAWN BY: JC
APPROVED BY: LWB

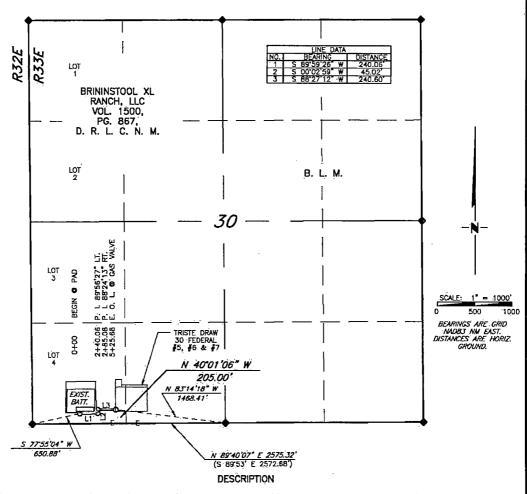
SHEET: 1 OF 1

3801 Doris Lane, Round Rock, Texas 78664 | Firm No.: TX 10193838 NM 4655451 | (512) 992-2087



# CIMAREX ENERGY COMPANY

4" FLOW LINE EASEMENT TO TRISTE DRAW 30 FEDERAL #5, #6 & #7 SEC. 30, T23S, R33E, N.M.P.M., LEA CO., N.M.



A strip of land, 30 feet in width, being 525.68 feet or 31.859 rods in length situated in Section 30, Township 23 South, Range 33 East, N. M. P. M., Lea County, New Mexico being 15 feet left and 15 feet right of the following described survey of centerline across Brininstool XL Ranch, LLC land according to a deed filed for record in Volume 1500 at Page 867 of the Deed Records of Lea County, New Mexico:

Beginning at Engr. Sta. 0+00, a point which lies N 83\*14'18" W, 1,468.41 feet from a brass cap stamped "1913" found for the South quarter corner of the aforementioned Section 30;

Thence S 89'59'26" W, 240.06 feet to Engr. Sta. 2+40.06, a P. I. of 89'56'27" left;

Thence S 00'02'59" W, 45.02 feet to Engr. Sta. 2+85.08, a P. I. of 88'24'13" right;

Thence S 88'27'12" W, 240.60 feet to Engr. Sta. 5+25.68, the end of the survey from which a brass cap stamped "1913" found for the Southwest corner of the above-mentioned Section 30 bears S 77:55'04" W,

Said tract of land containing 0.362 acre, more or less, all within Lot 4 of said Section 30.

I, Larry W. Busby, a N. M. Professional Surveyor, hereby certify this plat was prepared from an actual survey made on the ground under my direct supervision and the survey and plat meet the Minimum Standards for Land Surveying in the State of New M and are true and correct to the best of my knowledge and b

D.R.L.C.N.M. DEED RECORDS OF LEA CO., N. M. FOUND BRASS CAP STAMPED "1913"

RECORD DATA - GLO

Larry W. Busby NM PS 11398

# PROSPERITY CONSULTANTS, LLC



SCALE: 1" = 1000 DATE: 12/18/13 SURVEYED BY: GB/IE DRAWN BY: LWB APPROVED BY: LWB SHEET: 1 OF 1

PROFESSIONA

BUSE MEXICO

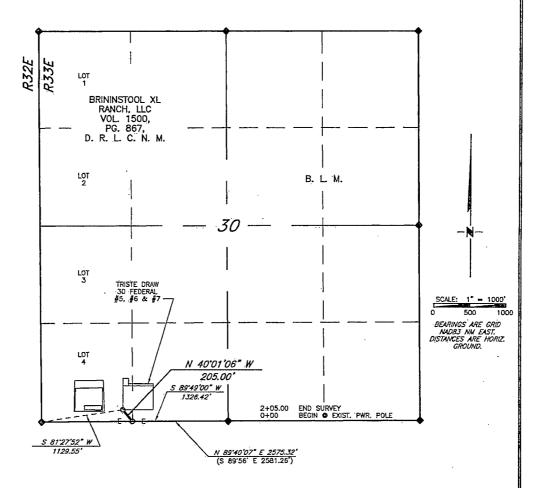
NO. REVISION JOB NO.: LS130532 DWG. NO.: 130532FL1

LEGEND

( )

### CIMAREX ENERGY COMPANY

ELECTRIC LINE EASEMENT TO TRISTE DRAW 30 FEDERAL #5, #6 & #7 SEC. 30, T23S, R33E, N.M.P.M., LEA CO., N.M.



#### DESCRIPTION

A strip of land, 30 feet in width, being 205.00 feet or 12.424 rods in length situated in Section 30, Township 23 South, Range 33 East, N. M. P. M., Lea County, New Mexico being 15 feet left and 15 feet right of the following described survey of centerline across Brininstool XL Ranch, LLC land according to a deed filed for record in Volume 1500 at Page 867 of the Deed Records of Lea County, Texas:

Beginning at a point, an existing power pole, which lies S 89°49'00" W, 1326.42 feet from a brass cap stamped "1913" found for the South quarter corner of the aforementioned Section 30;

Thence N 40'01'06" W, 205.00 feet to the end of the survey from which a brass cap stamped "1913" found for the Southwest corner of the above—mentioned Section 30 bears S 81'27'52" W, 1,129.55 feet.

Said tract of land containing 0.141 acre, more or less, all within Lot 4 of said Section 30.

