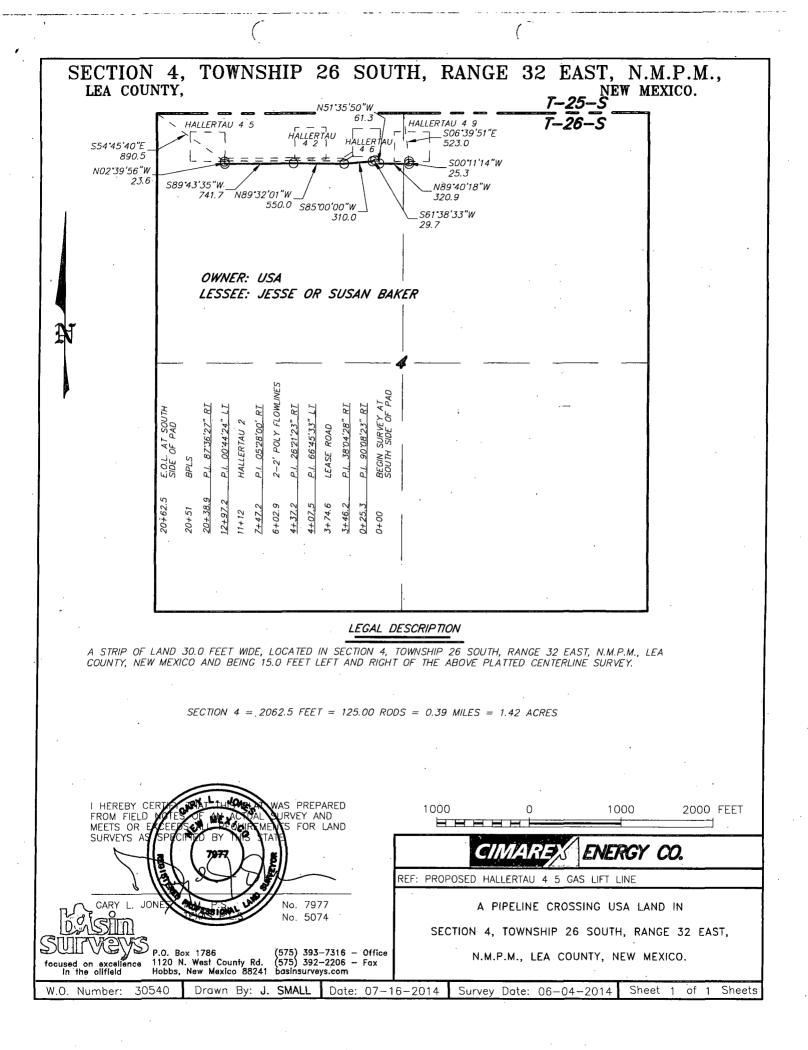
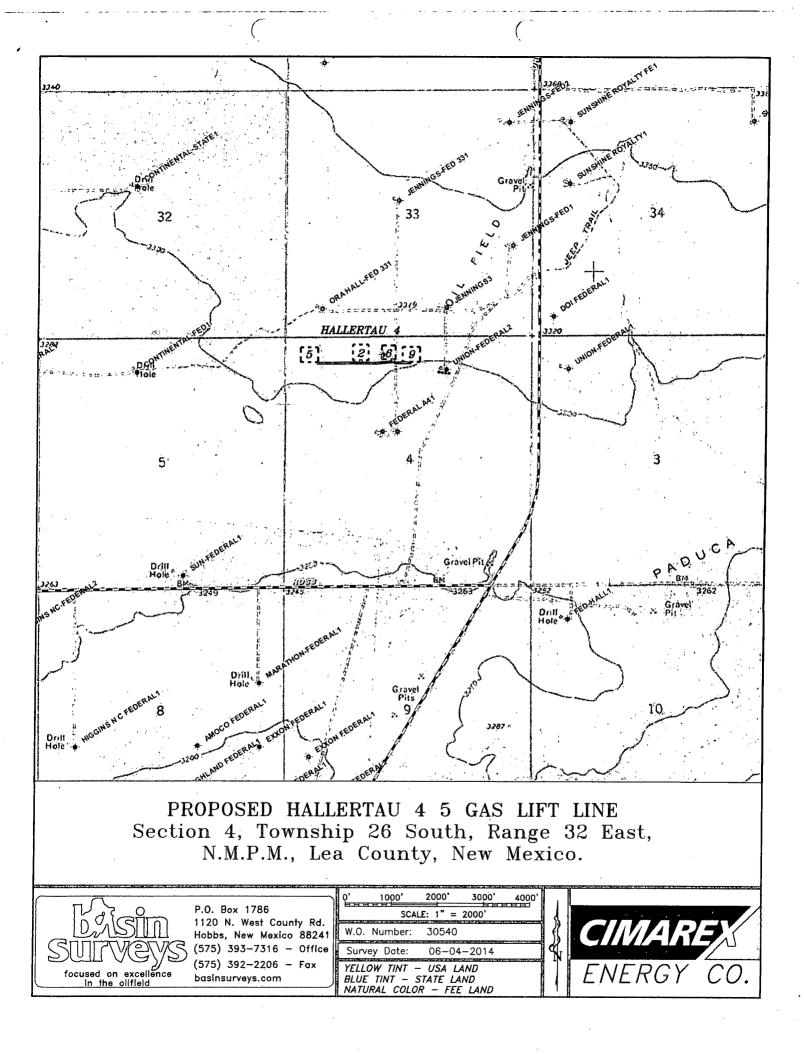
(August 2007) DI B	UNITED STATES EPARTMENT OF THE IN UREAU OF LAND MANAG	VTERIOR OU	D Hob	bs	OMB N Expires	APPROVED 10. 1004-0135 1 July 31, 2010	
SUNDRY NOTICES AND REPORTS ON WELLS					5. Lease Serial No. NMNM0392082A		
Do not use this form for proposals to drill or to re-enter an abandoned well. Use form 3160-3 (APD) for such proposals.					6. If Indian, Allottee or Tribe Name		
SUBMIT IN TR	IPLICATE - Other instruc				7. If Unit or CA/Agre	ement, Name and/or No	
1. Type of Well			SEP 2 9 2014		8. Well Name and No. HALLERTAU 4 FEDERAL 5H		
Oil Well Gas Well O. Arrow Operator CIMAREX ENERGY COMPA	PAULA BRUNSON	RECE	VED	9. API Well No. 30-025-41062			
3a. Address 600 N MARIENFELD STE 60 MIDLAND, TX 79701	3a. Address 600 N MARIENFELD STE 600		b. Phone No. (include area code) Ph: 432-571-7848			Exploratory	
4. Location of Well (Footage, Sec., 7	T., R., M., or Survey Description)				11. County or Parish,	and State	
Sec 4 T26S R32E 330FNL 710FWL					LEA COUNTY,	ТХ	
12. CHECK APP	ROPRIATE BOX(ES) TO	INDICATE NATU	RE OF NO)TICE, RE	PORT, OR OTHE	R DATA	
TYPE OF SUBMISSION		· · · · · · · · · · · · · · · · · · ·	TYPE OF A	ACTION			
Notice of Intent	🗖 Acidize	Deepen		Productio	on (Start/Resume)	□ Water Shut-Of	
—	□ Alter Casing	🗖 Fracture Trea		🗖 Reclamat		Well Integrity	
Subsequent Report	Casing Repair	New Constru		Recomple		☑ Other Change to Origina	
Final Abandonment Notice	Change Plans Convert to Injection	Plug and Aba Plug Back		Temporar Water Di	rily Abandon	PD	
From: Hallertau 4 Federal 4H To: Hallertau 4 Federal 9H The original APD was approve Hallertau 4 Federal 4H battery psi-production, 1500 psi gas li 9H battery. These lines will fo at the #9 battery instead of the	ed for two 4-inch buried HP . We would like to change ft line, in same ditch along llow the same route appro	to two 4-inch flex pi access road to the H ved in the original AF	pe 125 allertau 4 D, but will	Federal I tie in	3		
	OK-See AR	Hached COA	<u><u>.</u>]</u>	<u>R 9/15</u>	://4		
14. I hereby certify that the foregoing is	Electronic Submission #25	54426 verified by the E ENERGY COMPANY,	LM Well In sent to the	formation S Hobbs	System		
Name (Printed/Typed) PAULA BRUNSON							
Signature (Electronic Submission)			Date 07/24/2014				
	THIS SPACE FOR	R FEDERAL OR S		· · ·			
	h_I Cofry	<u> </u>	R FIELD N	MANAGER		Date 9/23	
Conditions of approval, if any, are attached. Approval of this notice does not warrant or certify that the applicant holds legal or equitable title to those rights in the subject lease which would entitle the applicant to conduct operations thereon.			Office CARLSBAD FIELD OFFICE				
Title 18 U.S.C. Section 1001 and Title 43 1	J.S.C. Section 1212, make it a cr tatements or representations as to	Time for any person know any matter within its jur	ngly and wil sdiction.	Ifully to make	e to any department or	agency of the United	
States any faise, fictitious of fraudulent s			· ·				


Additional data for EC transaction #254426 that would not fit on the form

32. Additional remarks, continued

Please see attached plats for route.







DASIM	P.O. Box 1786 1120 N. West County Rd. Hobbs, New Mexico 88241 (575) 393-7316 - Office	0' 1000' 2000' 3000' 4000' SCALE: 1" = 2000' W.O. Number: 30540 Survey Date: 06-04-2014	A.S.	CIMAREX
focused on excellence in the oilfield	(575) 392–2206 – Fax basinsurveys.com	YELLOW TINT – USA LAND BLUE TINT – STATE LAND NATURAL COLOR – FEE LAND		ENERGY CO.

BLM LEASE NUMBER: NMNM0392082A <u>COMPANY NAME</u>: Cimarex Energy Company <u>ASSOCIATED WELL NAME</u>: Hallertau 4 Federal 2H, 5H, 6H

BURIED PIPELINE STIPULATIONS

A copy of the application (Grant, APD, or Sundry Notice) and attachments, including conditions of approval, survey plat and/or map, will be on location during construction. BLM personnel may request to you a copy of your permit during construction to ensure compliance with all stipulations.

Holder agrees to comply with the following stipulations to the satisfaction of the Authorized Officer:

1. The Holder shall indemnify the United States against any liability for damage to life or property arising from the occupancy or use of public lands under this grant.

2. The Holder shall comply with all applicable Federal-laws and regulations existing or hereafter enacted or promulgated. In any event, the holder shall comply with the Toxic Substances Control Act of 1976 as amended, 15 USC 2601 et seq. (1982) with regards to any toxic substances that are used, generated by or stored on the right-of-way or on facilities authorized under this right-of-way grant. (See 40 CFR Part 702-799 and especially, provisions on polychlorinated biphenyls, 40 CFR 761.1-761.193.) Additionally, any release of toxic substances (leaks, spills, etc.) in excess of the reportable quantity established by 40 CFR Part 117 shall be reported as required by the Comprehensive Environmental Response, Compensation, and Liability Act, section 102b. A copy of any report required or requested by any Federal agency or State government as a result of a reportable release or spill of any toxic substances shall be furnished to the authorized officer concurrent with the filing of the reports to the involved Federal agency or State government.

3. The holder agrees to indemnify the United States against any liability arising from the release of any hazardous substance or hazardous waste (as these terms are defined in the Comprehensive Environmental Response, Compensation and Liability Act of 1980, 42 U.S.C. 9601, <u>et seq</u> or the Resource Conservation and Recovery Act, 42 U.S.C.6901, <u>et seq</u>.) on the Right-of-Way (unless the release or threatened release is wholly unrelated to the Right-of-Way holder's activity on the Right-of-Way), or resulting from the activity of the Right-of-Way holder on the Right-of-Way. This agreement applies without regard to whether a release is caused by the holder, its agent, or unrelated third parties.

4. If, during any phase of the construction, operation, maintenance, or termination of the pipeline, any oil or other pollutant should be discharged from the pipeline system, impacting Federal lands, the control and total removal, disposal, and cleaning up of such oil or other pollutant, wherever found, shall be the responsibility of holder, regardless of fault. Upon failure of holder to control, dispose of, or clean up such discharge on or affecting Federal lands, or to repair all damages resulting therefrom, on the Federal lands, the Authorized Officer may take such measures as he deems necessary to control and clean up the discharge and restore the area, including where appropriate, the aquatic environment and fish and wildlife habitats, at the full expense of the holder. Such action by the Authorized Officer shall not relieve holder of any responsibility as provided herein.

5. All construction and maintenance activity will be confined to the authorized right-of-way.

6. The pipeline will be buried with a minimum cover of 36 inches between the top of the pipe and ground level.

7. The maximum allowable disturbance for construction in this right-of-way will be **30** feet:

- Blading of vegetation within the right-of-way will be allowed: maximum width of blading operations will not exceed <u>20</u> feet. The trench is included in this area. (Blading is defined as the complete removal of brush and ground vegetation.)
- Clearing of brush species within the right-of-way will be allowed: maximum width of clearing operations will not exceed <u>30</u> feet. The trench and bladed area are included in this area. (*Clearing is defined as the removal of brush while leaving ground vegetation* (grasses, weeds, etc.) intact. Clearing is best accomplished by holding the blade 4 to 6 inches above the ground surface.)
- The remaining area of the right-of-way (if any) shall only be disturbed by compressing the vegetation. (*Compressing can be caused by vehicle tires, placement of equipment, etc.*)

9. The holder shall minimize disturbance to existing fences and other improvements on public lands. The holder is required to promptly repair improvements to at least their former state. Functional use of these improvements will be maintained at all times. The holder will contact the owner of any improvements prior to disturbing them. When necessary to pass through a fence line, the fence shall be braced on both sides of the passageway prior to cutting of the fence. No permanent gates will be allowed unless approved by the Authorized Officer.

10. Vegetation, soil, and rocks left as a result of construction or maintenance activity will be randomly scattered on this right-of-way and will not be left in rows, piles, or berms, unless otherwise approved by the Authorized Officer. The entire right-of-way shall be recontoured to match the surrounding landscape. The backfilled soil shall be compacted and a 6 inch berm will be left over the ditch line to allow for settling back to grade.

11. In those areas where erosion control structures are required to stabilize soil conditions, the holder will install such structures as are suitable for the specific soil conditions being encountered and which are in accordance with sound resource management practices.

12. The holder will reseed all disturbed areas. Seeding will be done according to the attached seeding requirements, using the following seed mix.

() seed mixture 1	() seed mixture 3
(X) seed mixture 2	() seed mixture 4
() seed mixture 2/LPC	() Aplomado Falcon Mixture

2

13. All above-ground structures not subject to safety requirements shall be painted by the holder to blend with the natural color of the landscape. The paint used shall be color which simulates "Standard Environmental Colors" – **Shale Green**, Munsell Soil Color No. 5Y 4/2.

14. The pipeline will be identified by signs at the point of origin and completion of the right-ofway and at all road crossings. At a minimum, signs will state the holder's name, BLM serial number, and the product being transported. All signs and information thereon will be posted in a permanent, conspicuous manner, and will be maintained in a legible condition for the life of the pipeline.

15. The holder shall not use the pipeline route as a road for purposes other than routine maintenance as determined necessary by the Authorized Officer in consultation with the holder before maintenance begins. The holder will take whatever steps are necessary to ensure that the pipeline route is not used as a roadway. As determined necessary during the life of the pipeline, the Authorized Officer may ask the holder to construct temporary deterrence structures.

16. Any cultural and/or paleontological resources (historic or prehistoric site or object) discovered by the holder, or any person working on his behalf, on public or Federal land shall be immediately reported to the Authorized Officer. Holder shall suspend all operations in the immediate area of such discovery until written authorization to proceed is issued by the Authorized Officer. An evaluation of the discovery will be made by the Authorized Officer to determine appropriate actions to prevent the loss of significant cultural or scientific values. The holder will be responsible for the cost of evaluation and any decision as to proper mitigation measures will be made by the Authorized Officer after consulting with the holder.

17. The operator shall be held responsible if noxious weeds become established within the areas of operations. Weed control shall be required on the disturbed land where noxious weeds exist, which includes associated roads, pipeline corridor and adjacent land affected by the establishment of weeds due to this action. The operator shall consult with the Authorized Officer for acceptable weed control methods, which include following EPA and BLM requirements and policies.

18. <u>Escape Ramps</u> - The operator will construct and maintain pipeline/utility trenches that are not otherwise fenced, screened, or netted to prevent livestock, wildlife, and humans from becoming entrapped. At a minimum, the operator will construct and maintain escape ramps, ladders, or other methods of avian and terrestrial wildlife escape in the trenches according to the following criteria:

- a. Any trench left open for eight (8) hours or less is not required to have escape ramps; however, before the trench is backfilled, the contractor/operator shall inspect the trench for wildlife, remove all trapped wildlife, and release them at least 100 yards from the trench.
- b. For trenches left open for eight (8) hours or more, earthen escape ramps (built at no more than a 30 degree slope and spaced no more than 500 feet apart) shall be placed in the trench.

19. Special Stipulations: None.

Seed Mixture 2, for Sandy Sites

The holder shall seed all disturbed areas with the seed mixture listed below. The seed mixture shall be planted in the amounts specified in pounds of pure live seed (PLS)* per acre. There shall be <u>no</u> primary or secondary noxious weeds in the seed mixture. Seed will be tested and the viability testing of seed will be done in accordance with State law (s) and within nine (9) months prior to purchase. Commercial seed will be either certified or registered seed. The seed container will be tagged in accordance with State law(s) and available for inspection by the authorized officer.

Seed will be planted using a drill equipped with a depth regulator to ensure proper depth of planting where drilling is possible. The seed mixture will be evenly and uniformly planted over the disturbed area (smaller/heavier seeds have a tendency to drop the bottom of the drill and are planted first). The holder shall take appropriate measures to ensure this does not occur. Where drilling is not possible, seed will be broadcast and the area shall be raked or chained to cover the seed. When broadcasting the seed, the pounds per acre are to be doubled. The seeding will be repeated until a satisfactory stand is established as determined by the authorized officer. Evaluation of growth will not be made before completion of at least one full growing season after seeding.

Species to be planted in pounds of pure live seed* per acre:

Species

Sand dropseed (Sporobolus cryptandrus) Sand love grass (Eragrostis trichodes) Plains bristlegrass (Setaria macrostachya)

.

lb/acre

1.0

1.0

2.0

*Pounds of pure live seed:

Pounds of seed x percent purity x percent germination = pounds pure live seed

4