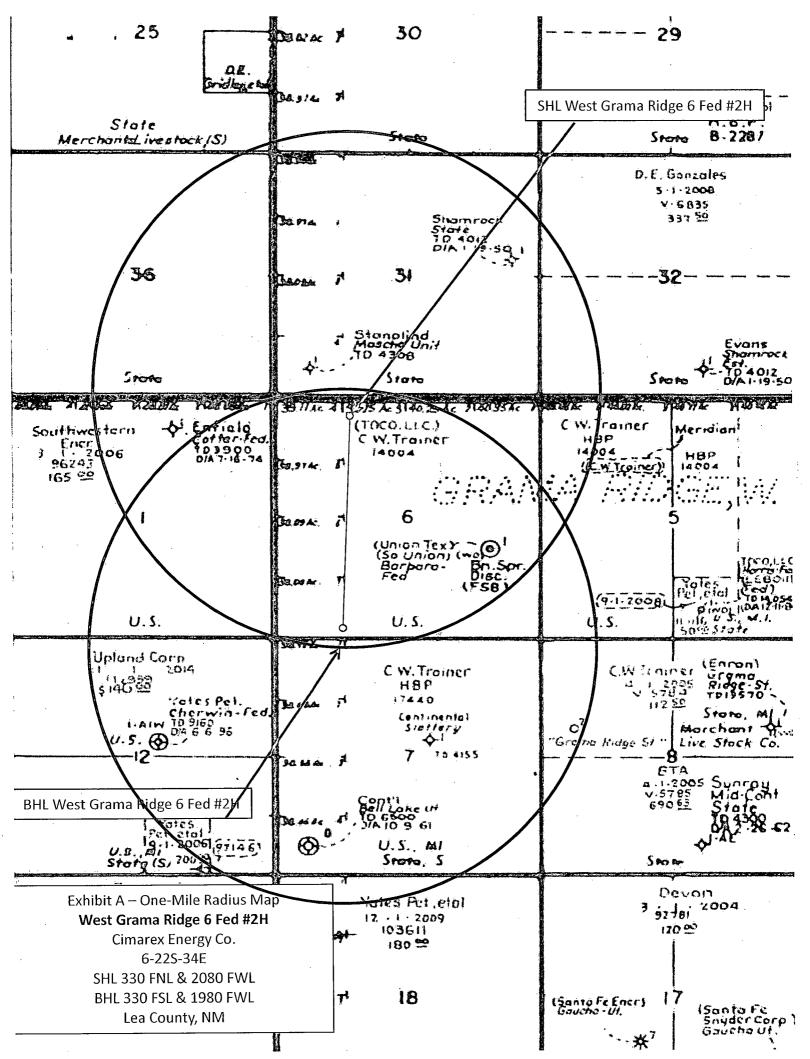
| . . | | | 1 | | | | HOBBS OCD | | |
|---|-------------------------------------|--|---------------|--------------------------|---------------------------------|--|--|--|---------------------------------------|
| DISTRICT I 1625 N. French Dr., 1 Phone (575) 393-6161 FA DISTRICT II 011 S. First St., A | ax: (575) 393-07 | 20 | | Energy, Min | State of Ne erals and Natura | W Mexico 1 Resources Departm | 9EP 2 9 2014 | Revised Aug | appropriate |
| 811 S. First St., A Phone (575) 748-1283 F DISTRICT III 1000 Rio Brazos Ro Phone (505) 334-6176 F | | | OIL | 122 | 20 South St. | ON DIVIS Francis Dr. Mexico 87505 | ION RECEIVED | Dis | trict Office |
| DISTRICT IV 1220 S. St. Francis Di Phone (505) 476-3480 F | r., Santa Fe, N ax: (505) 476-34 | M 87505 | WELL LC | | | AGE DEDICATI | ON PLAT | D AMENDED | REPORT |
| 01-4 ^{PI} 30-015- | Number 42/5 | <i>'</i> 1 | | Pool Code 2 96674 | 8432 0 | RAMA RIDE | E Pool Name | WEST | |
| Property (| Code 92 | <u>′ </u> | | | Property Nar RAMA RIDGE | ne 6 FEDERAL | acat-bone spin | Well N | |
| OGRID No. 21509 | | | | | Operator Nar | ne | | Eleva 362 | |
| | | I | | | Surface Loc | | · · · · · · · · · · · · · · · · · · · | _ I | |
| UL or lot No. | Section | Township | Range | Lot Idn | Feet from the | North/South line | Feet from the | East/West line | County |
| LOT 3 | 6 | 22 S | 34 E | | 330 | NORTH | 2080 | WEST | LEA |
| | | | | | | erent From Sur | | | |
| UL or lot No. N | Section 6 | Township 22 S | Range 34 E | Lot Idn | Feet from the 330 | North/South line | Feet from the 1980 | East/West line | County LEA |
| Dedicated Acres | s Joint o | r Infill Co | nsolidation | Code Or | ler No. | | | | |
| 160.15 | | | SIGNED | TO THIS | COMPLETION | UNTIL ALL INTER | DECTS HAVE DE | TEN CONSOLID | <u>۸</u> ۳۳۲ |
| | | OR A N | | | | APPROVED BY | | | |
| N 520399.91 E 793039.93 | 1 | ſ | 330 | N 520427.3 E 795647.9 | | N 520457.1 E 798287.7 | 8 OPERATO | R CERTIFICAT | · · · · · · · · · · · · · · · · · · · |
| | | | ¢" | | ۱ | | contained herein | tify that the inform n is true and comp knowledge and beliej | lete to |
| SÜRFACE_L | | L. | | | | | this organization interest or unlet | i either owns a wor used mineral interes he proposed bottom | king t in the |
| Lat — N 32 Long — W 103 | • 3'N' 3 8 8 8" 🕅 | 3624.8 | 3616.7 | 8 | 1 | | location or has a | a right to drill this | well at |
| NMSPCE- N 52 (NAD-83 | aoisi'aa 🐰 | | | | . I | . * | compulsory popul | mineral or working y pooling arreement ing order heretofore | or a entered by |
| | 4 | , | LOT 3 | <u>+</u> – – – | | | A the division | WAM | 17/2014 |
| | | | | | ļ | (| Signature | | Date |
| | | | | 1999 - C. | | ₹ / | | rri Stathem | |
| | | | < | | | 010 010 010 010 010 010 010 010 010 010 | tstather | n@cimarex.c | om |
| | | | 1 8 1 | | | 0 2 N 517802.6 | Email Address | | |
| N 517758:30 E 793055.70 | | | i | ¶ | - --- | Z E 798303.4 | | R CERTIFICAT | TION |
| | | | | | ĺ | | | that the well locat is plotted from field | |
| | | 18.7° | X | | | | actual surveys | made by me or I that the same is | under my |
| Į | | 45 | (* | | [| | | e best of my belie | |
| | Ĩ | | | | Í | | NOV | ABER-14CON | |
| | | | | | | | Date Survey Signature & | AD MERIC | M |
| PROPOSED | BOTTOM | | | † — — – | +· | <u></u> | Proféssional. | Surveyor | |
| <u>HOLE LOC</u> Lat - N 32 | 24'51.83" | | | | | | 11 THE | 600 | |
| Long - W 103 NMSPCE- N 5 E 79 | 15474.44 95057.34 | | 5 | | | | - 6 18 A | | \$] |
| (NAD-83 | 5) | | \mathbb{M} | | | | | | |
| N 515119.50 | —1980—— — 1 | ······································ |) Q | N 515152 | .47 | N 515161.7 | | o. G ary L. Jones | s 7977 |
| E 793080.46 | | | א' א' | E 795689. | | E 798319.10 | BA | SIN SURVEYS | |
| | | | | | | | SEP | 3 0 2014 | ١ |

.

.

.



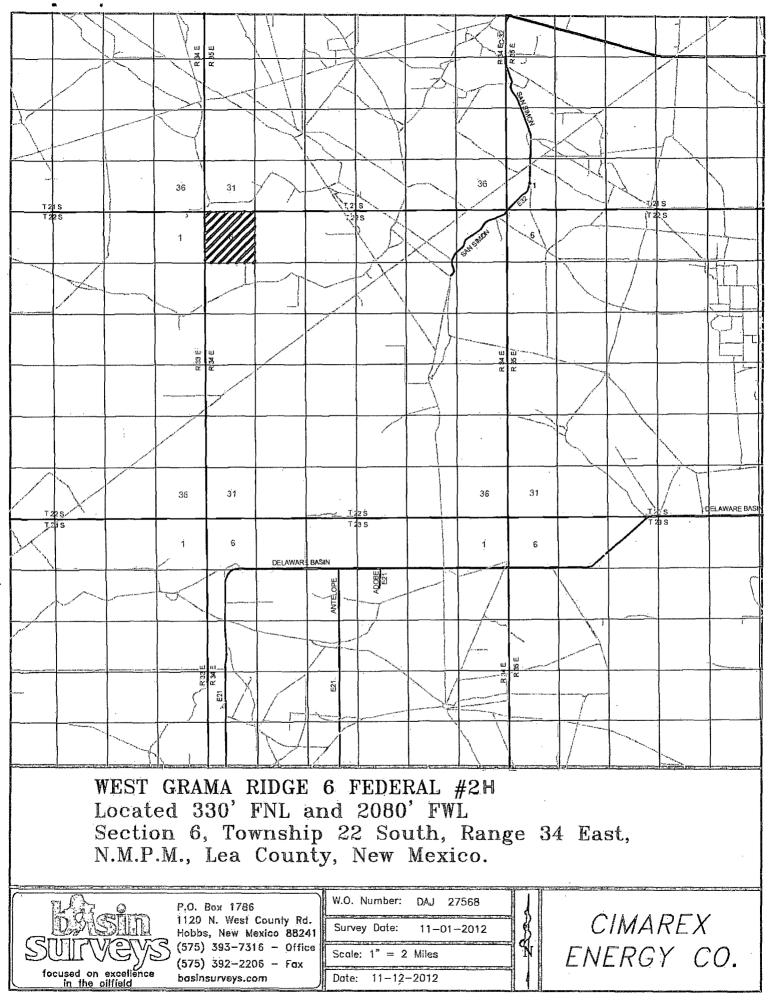
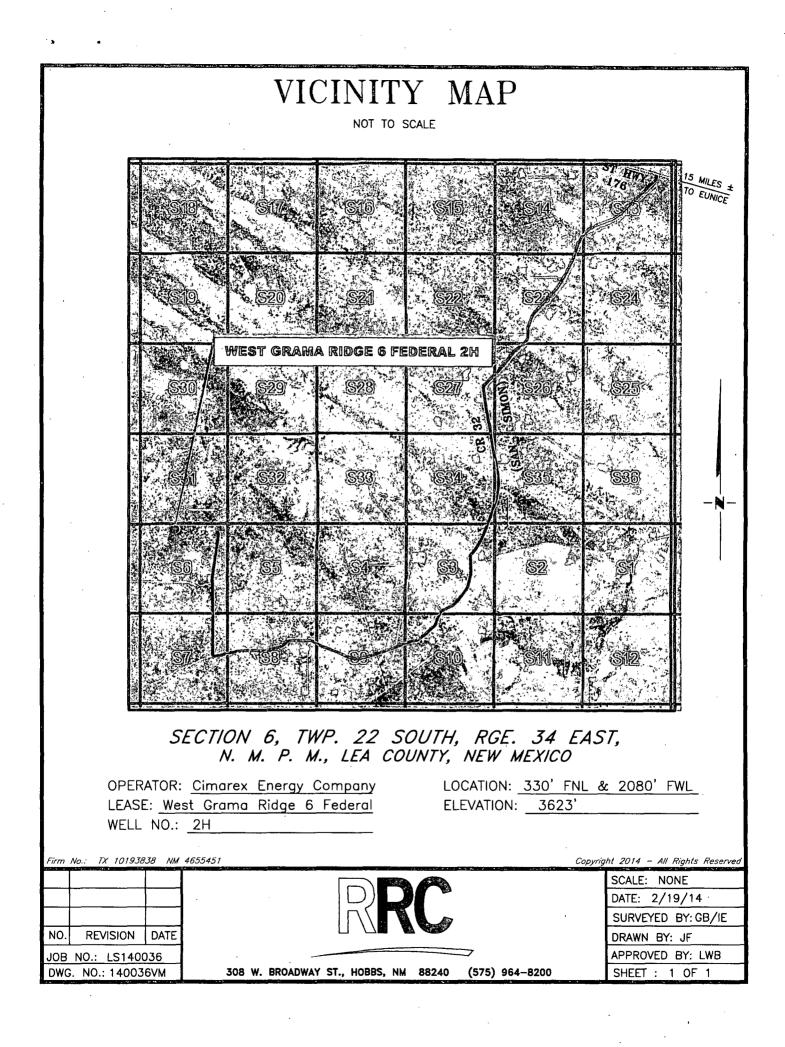
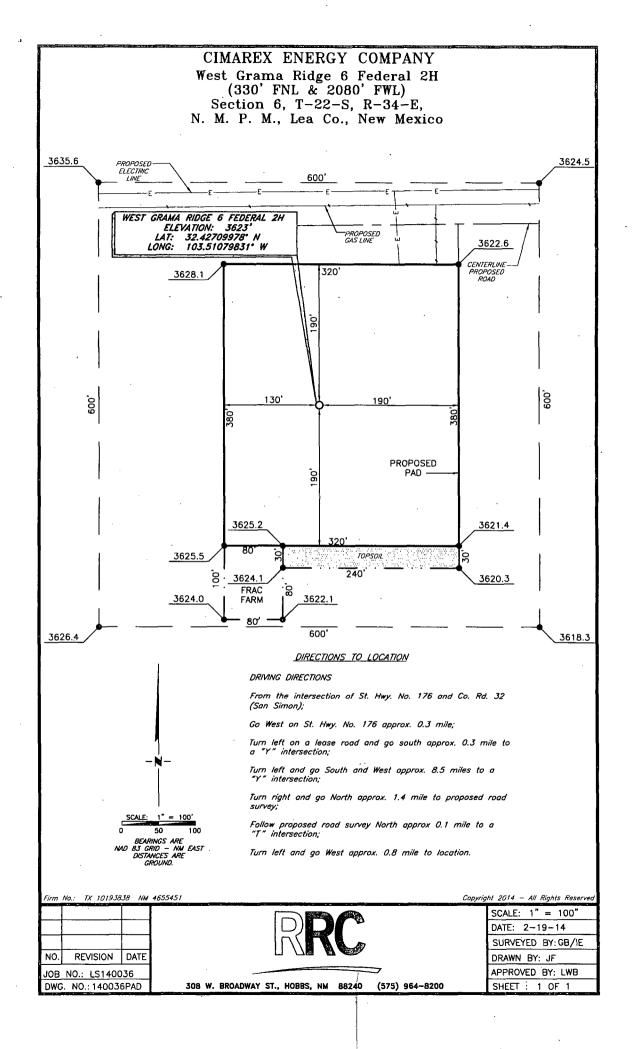
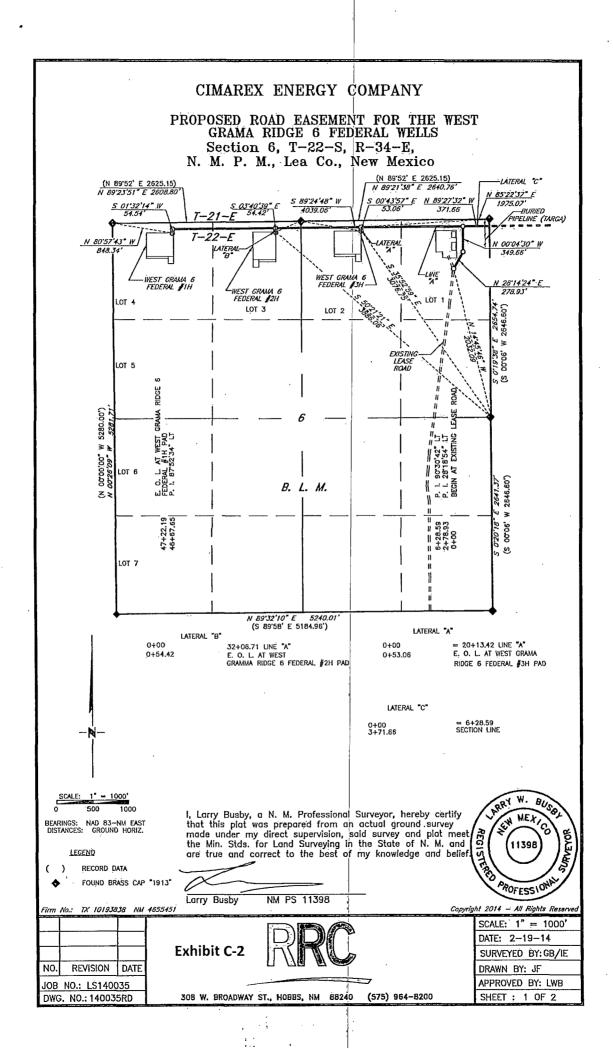


Exhibit B







CIMAREX ENERGY COMPANY

PROPOSED ROAD EASEMENT FOR THE WEST GRAMA RIDGE 6 FEDERAL WELLS Section 6, T-22-S, R-34-E, N. M. P. M., Lea Co., New Mexico

DESCRIPTION

A strip of land 30 feet in width and 5201.33 feet or 315.232 rods in length situated within Section 6, Township 22 South, Range 34 East, N. M. P. M., Lea County, New Mexico being 15 feet left and 15 feet right of the following described survey of a centerline across B. L. M. land:

BEGINNING at Engr. Sta. 0+00, a point which lies N 14'45'46" W 2,032.09 feet feet from a brass cap, stamped "1913", found for the East quarter corner of the aforementioned Section 6;

Thence N 28'14'24" E, 278.93 feet to Engr. Sta. 2+78.93, a P. I. of 28'18'54" left;

Thence N 00'04'30" W, 349.66 feet to Engr. Sta. 6+28.59, a P. I. of 90'30'42" left;

Thence S 89'24'48" W, 4,039.06 feet to Engr. Sta. 46+67.65, a P. I. of 87'52'34" left;

Thence S 01'32'14" W, 54.54 feet to Engr. Sta. 47+22.19, the end of the survey and a point from which a brass cap, stamped "1913", found for the Northwest corner of the above-mentioned Section 6 bears N 80'57'43" W, 848.34 feet;

Thence BEGINNING AGAIN at Engr. Sta. 0+00 (= 20+13.42 Line "A") for Lateral "A", a point from which a brass cap, stamped "1913", found for the North quarter corner of the above-mentioned Section 6 bears N 84'40'41" W, 855.39 feet;

Thence S 00'43'57" E, 53.06 feet to Engr. Sta. 0+53.06, the end of the survey and a point from which a brass cap, stamped "1913", found for the East quarter corner of the above-mentioned Section 6 bears S 35'52'59" E, 3,076.75 feet;

Thence BEGINNING AGAIN at Engr. Sta. 0+00 (= 32+06.71 Line "A") for Lateral "B", a point from which a brass cap, stamped "1913", found for the North quarter corner of the above-mentioned Section 6 bears N 74'55'04" E, 352.19 feet;

Thence S 03'40'39" E, 54.42 feet to Engr. Sta. 0+54.42, the end of the survey and a point from which a brass cap, stamped "1913", found for the East quarter corner of the above-mentioned Section 6 bears S 50'21'21" E, 3,886,06 feet;

Thence BEGINNING AGAIN at Engr. Sta. 0+00 (= 6+28.59 Line "A") for Lateral "D", a point from which a brass cap, stamped "1913", found for the Northeast corner of the above-mentioned Section 6 bears N 75'44'41" E, 382.92 feet;

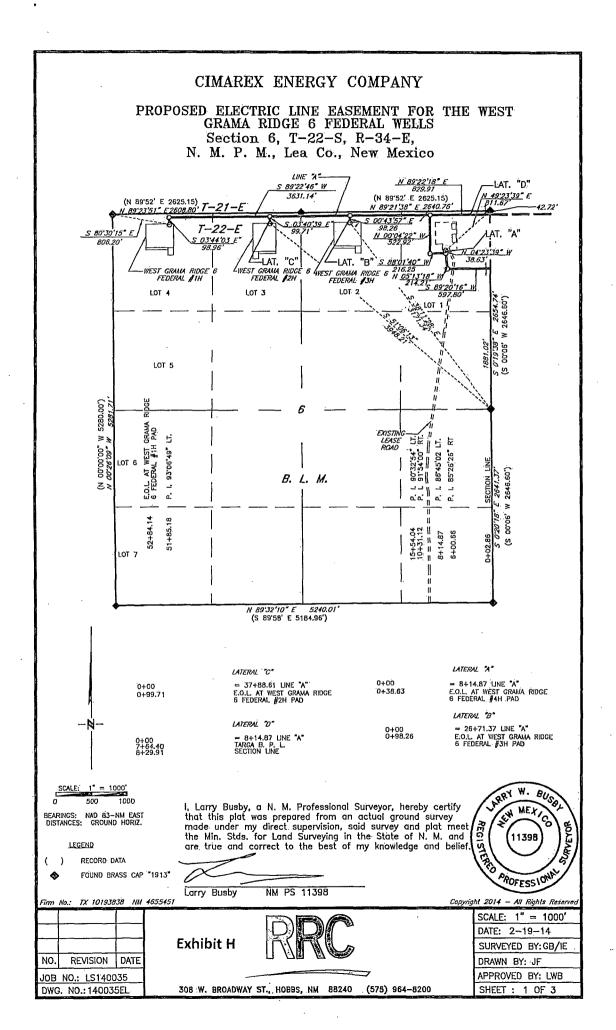
Thence N 89'27'32" E, 371.66 feet to Engr. Sta. 3+71.66, a point on the East boundary line of the aforementioned Section 6 from which a brass cap, stamped "1913", found for the East quarter corner of sold Section 6 bears S 00'19'38" E, 2,563.95 feet.

Said strip of land contains 3.582 acres, more or less, and is allocated by forties as follows:

W. BUSS

| Lot 1 | 1.342 Ac. | Lot 2 | 0.945 Ac. |
|-------|-----------|-------|-----------|
| Lot 3 | 0.945 Ac. | Lot 4 | 0.350 Ac. |

| | | | | | AROFESSIONAL |
|-------|---------------|--------|-----------------|---------------------------------------|--------------------------------------|
| im N | o.: TX 101938 | 338 NH | 4655451 | · · · · · · · · · · · · · · · · · · · | Copyright 2014 - All Rights Reserved |
| T | | | | | SCALE: 1" = 1000' |
| | | | 5 | | DATE: 2-19-14 |
| | | | Exhibit C-2 | | SURVEYED BY: GB/IE |
| NO. | REVISION | DATE | | | DRAWN BY: JF |
| IOB I | VO.: LS1400 |)35 | | | APPROVED BY: LWB |
| DWG. | NO.: 14003 | 5RD | 308 W. BROADWAY | ST., HOBBS, NM 88240 (575) 964-8200 | SHEET : 1 OF 2 |



CIMAREX ENERGY COMPANY PROPOSED ELECTRIC LINE EASEMENT FOR THE WEST GRAMA RIDGE 6 FEDERAL WELLS Section 6, T-22-S, R-34-E, N. M. P. M., Lea Co., New Mexico

DESCRIPTION

A strip of land 30 feet in width and 6,347.79 feet or 384.715 rods in length situated in Section 6, Township 22 South, Range 34 East, N. M. P. M., Lea County, New Mexico, being 15 feet left and 15 feet right of the following described survey of a centerline across B. L. M. land:

BEGINNING Line "A" at Engr. Sta. 0+02.86, a point on the East boundary line of the aforementioned Section 6 from which a brass cap, stamped "1913", found for the East quarter corner of said Section 6 bears S 00'19'38" E, 1,881.02 feet;

Thence S 89'20'16" W, 597.80 feet to Engr. Sta. 6+00.66, a P. I. of 85'26'26" right;

Thence N 05'13'18" W, 214.21 feet to Engr. Sta. 8+14.87, a P. I. of 86'45'02" left:

Thence S 88'01'40" W, 216.25 feet to Engr. Sta. 10+31.12, a P. I. of 91°54'00" right;

Thence N 00'04'22" W, 522.92 feet to Engr. Sta. 15+54.04, a P. I. of 90'32'54" left;

Thence S 89'22'46" W, 3,631.14 feet to Engr. Sta. 51+85.18, a P. I. of 93'06'49" left;

Thence S 03'44'03" E, 98.96 feet to Engr. Sta. 52+84.14, the end of the survey and a point which lies S 80'30'15" E, 806.20 feet from a brass cap, stamped "1913", found for the Northwest corner of the above-mentioned Section 6;

Thence BEGINNING AGAIN at Engr. Sta. 0+00 (= 8+14.87 Line "A") for Lateral "A", a point which lies N 16'44'38" W, 2,179.82 feet from a brass cap, stamped "1913", found for the East quarter corner of the aforementioned Section 6;

Thence N 04'23'39" W, 38.63 feet to Engr. Sta. 0+38.63, the end of the survey and a point from which a brass cap, stamped "1913", found for the Northeast corner of the aforementioned Section 6 bears N 49'23'39" E, 811.67 feet;

Firm No.: TX 10193838 NM 4655451

REVISION DATE

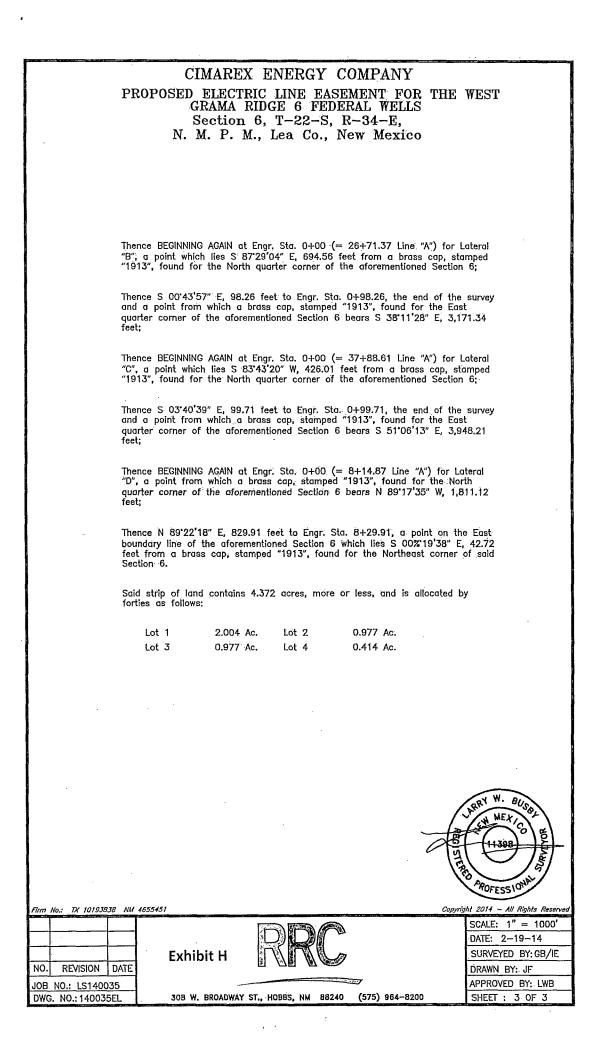
JOB NO .: LS140035 DWG. NO.: 140035EL

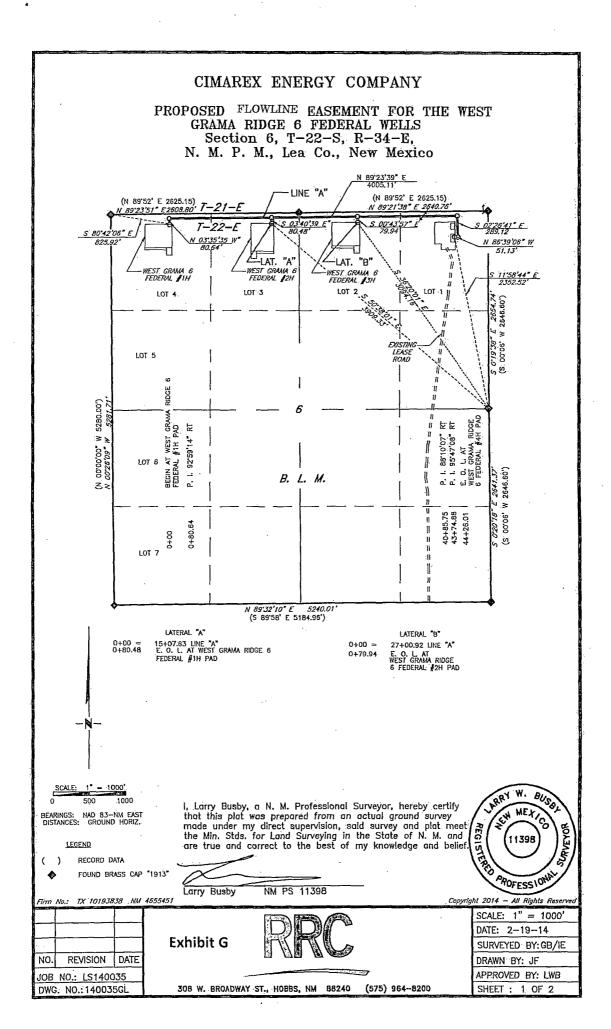
NO.

Exhibit H



Copyright 2014 - All Rights Reser SCALE: 1" = 1000 DATE: 2-19-14 SURVEYED BY: GB/IE DRAWN BY: JF APPROVED BY: LWB 308 W. BROADWAY ST., HOBBS, NM 88240 (575) 964-8200 SHEET : 2 OF 3





CIMAREX ENERGY COMPANY

PROPOSED FLOWLINE EASEMENT FOR THE WEST **GRAMA RIDGE 6 FEDERAL WELLS** Section 6, T-22-S, R-34-E, N. M. P. M., Lea Co., New Mexico

DESCRIPTION

A strip of land 30 feet in width and 4,586.43 feet or 277.965 rods in length situated within Section 6, Township 22 South, Range 34 East, N. M. P. M., Lea County, New Mexico being 15 feet left and 15 feet right of the following described survey of a centerline across B. L. M. land:

BEGINNING at Engr. Sta. 0+00, a point which lies S 80'42'06" E, 825.92 feet from a brass cap, stamped "1913", found for the Northwest corner of the aforementioned Section 6:

Thence N 03'35'35" W, 80.64 feet to Engr. Sta. 0+80.64, a P. I. of 92'59'14" right;

Thence N 89'23'39" E, 4,005.11 feet to Engr. Sta. 40+85.75, a P. I. of 88'10'07" right;

Thence S 02'26'41" E, 289.12 feet to Engr. Sta. 43+74.88, a P. I. of 95'47'08" right;

Thence N 86'39'06" W, 51.13 feet to Engr. Sta. 44+26.01, the end of the survey and a point from which a brass cap, stamped "1913", found for the East quarter corner of the above—mentioned Section 6 bears S 11'58'44" E, 2,352.52 feet;

Thence BEGINNING AGAIN at Engr. Sta. 0+00 (= 15+07.63 Line "A") for Lateral "A", a point from which a brass cap, stamped "1913", found for the North quarter corner of the above-mentioned Section 6 bears N 74'56'04" E, 352.19 feet;

Thence S 03'40'39" E, 80.48 feet to Engr. Sta. 0+80.48, the end of the survey and a point from which a brass cap, stamped "1913", found for the East quarter corner of the above-mentioned Section 6 bears S 50'38'01" E, 3,909.33 feet;

Thence BEGINNING AGAIN at Engr. Sta. 0+00 (= 27+00.92 Line "A") for Lateral "B", a point from which a brass cap, stamped "1913", found for the North quarter corner of the above-mentioned Section 6 bears S 84'40'41" E, 855.39 feet;

Thence S 00'43'57" E, 79.94 feet to Engr. Sta. 0+79.94, the end of the survey and a point from which a brass cap, stamped "1913", found for the East quarter corner of the above-mentioned Section 6 bears S 36'20'01" E, 3,094.16 feet.

Said strip of land contains 3.159 acres, more or less, and is allocated by forties as follows:

| Lot 1 | 0.844 Ac. | Lot 2 | 0.964 Ac. |
|-------|-----------|-------|-----------|
| Lot 3 | 0.964 Ac. | Lot 4 | 0.387 Ac. |



(575) 964-8200

| TE LI Y | |
|-------------------------|-----------------|
| | |
| 308 W. BROADWAY ST., HO | IOBBS, NM 88240 |

Firm No.: TX 10193838 NM 4655451

₩.

DRAWN BY: JF APPROVED BY: LWB

SHEET : 1 OF 2

. 17