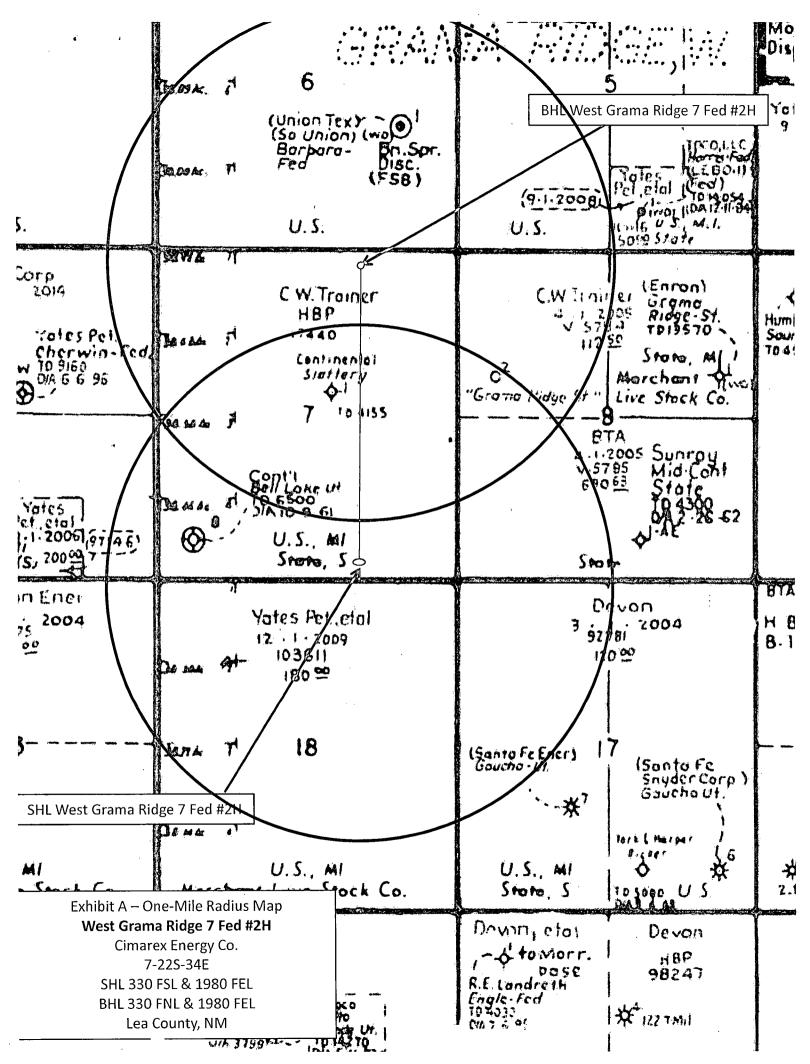
٤.	ł	·	1							
DISTRICT I 1625 N. French Dr., H Phone (675) 393-6181 Fa DISTRICT II	lobbs, NM. 882 ux: (575) 393-0	240 720		The second second		NT - America 1	D	HOBBS OCD	Revised Aug	
811 S. First St., Ar Phone (575) 748-1283 Fe DISTRICT III			OIL	CON 122	SERV	7 ATI th St.	ON DIVIS	18EG 0 \$ 2014	pmit one copy to a Dis	appropriate trict Office
1000 Rio Brazos Rd Phone (505) 334-6178 Fe DISTRICT IV 1220 S. St. Francis Dr				San	ta Fe,	New M	<i>lexico 87505</i>	RECEIVED		
	220 S. St. Francis Dr., Santa: Fe, NM 67505 hene (505) 476-3460 Fam (505) 476-3462 WELL LOCATION AND ACREAGE DEDICATION PLAT							REPORT		
30-0 2 5- 4	Number 2304	, .		28_3	2	ÐR	AMA RIAGE	Pool Name	EST	
Property C 3/3	·		,	WEST GRAMA RIDGE 7 FEDERAL ~			-	Well Nr 2 +	1	
OGRID No 21509				Operator Name CIMAREX ENERGY CO.				Elevation 3510		
		1				ce Loca	ation			
UL or lot No.	Section 7	Township 22 S	Range 34 E	Lot Idn	Feet fro 33		North/South line	Feet from the 1980	East/West line	County LEA
I		······································					erent From Sur			ا
UL or lot No. B	Section 7	Township 22 S	Range 34 E	Lot: Idn	Feet fro		North/South line	Feet from the 1980	East/West line	County LEA
Dedicated Acres 160	s Joint o	or Infill C	Consolidation	Code Ord	der No.			· · ·		
NO ALLO	WABLE V						UNTIL ALL INTER		EN CONSOLID.	ATED
		OR A		- 		BEEN	APPROVED BY T]
N 515119.50 E 793080.46	j		N 515152.47 E 795689.07		В.н.		N 515161.7 E 798319.1 —1980'————————————————————————————————————	0 I hereby cer contained hereis	R CERTIFICAT tify that the inform n is true and comp	nation lete to
							PROPOSED BOTTOM HOLE LOCATION	this organization interest or unlea	knowledge and belieg a either owns a wor ased mineral interes the proposed bottom	king t in the
						NU	Lat – N 32'24'45.41 ong – W 103'30'25.13 MSPCE– N 514824.83 E 796341.39	" location or has " this location pur owner of such a	a rìghṫ to drill this rsuant to a contract 1 mineral or working 1 pooling agreement	well at with an interest,
	 						MSPCE E 796341.39 (NAD-83)	the division.	ing order heretofore	entered by)/17/2013
								Signature Ho	pe Knauls	Date
	 								s@cimarex.co	
					1	Ĩ		Email Address		
N 512475.29 E 793099.27	ز اب	÷.— — —			4630.4		N 512521.7 <u>E</u> 798334.4		R CERTIFICAT	TION
					[[[.			on this plat wo	that the well local is plotted from fiel	d notes of
						N.		supervison, and	made by me or d. that the same is e be <u>st of my</u> belie	s true and
					1			0070		
	 								Seff of	
					1		SURFACE LOCATION Lat - N 32'23'59.60'		Survey C	
				3511.2'	, 3514.i	II NI	MSPCE- W 103*30'25.23' MSPCE- N 510195.35 E 796368.64	6	<u>H</u>	
	ļ					1	(NAD-83) 980'	Certificate No	o. Gary L. Jones	s 7.977
N 509836.69 E 793121.15			N 509859.44 E 795710.55	3505.5'	S.L.	506.2	N 509882.8 E 798350.1	31	ASIN_SURVEY S	
								. Q'	DFC 0	4 201 4



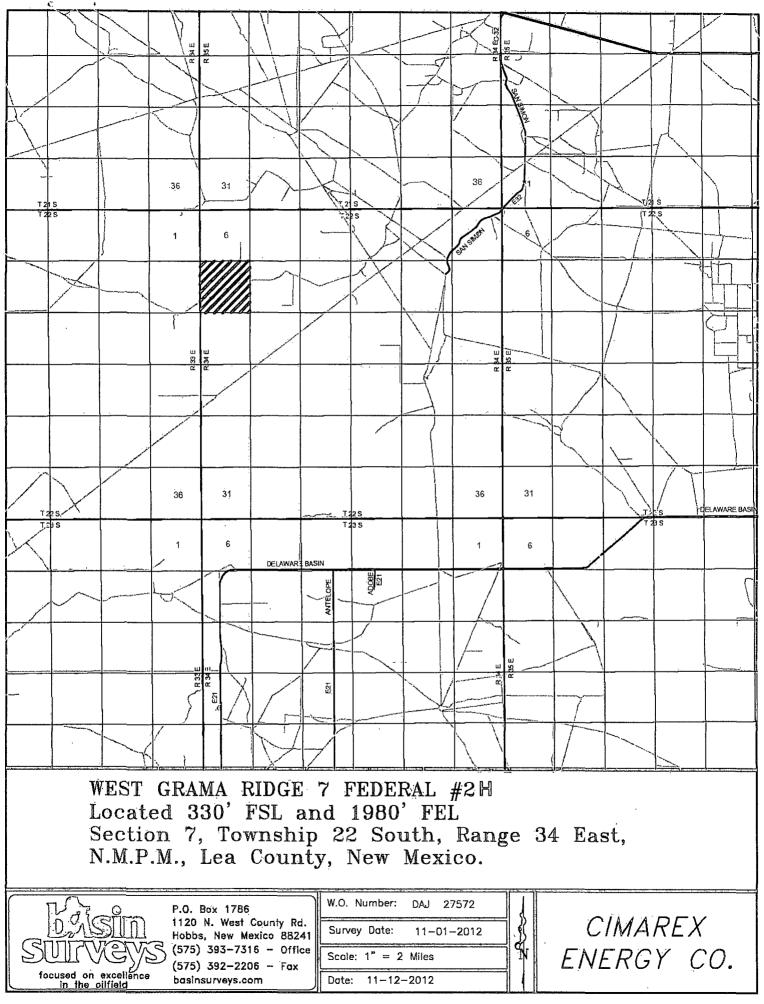
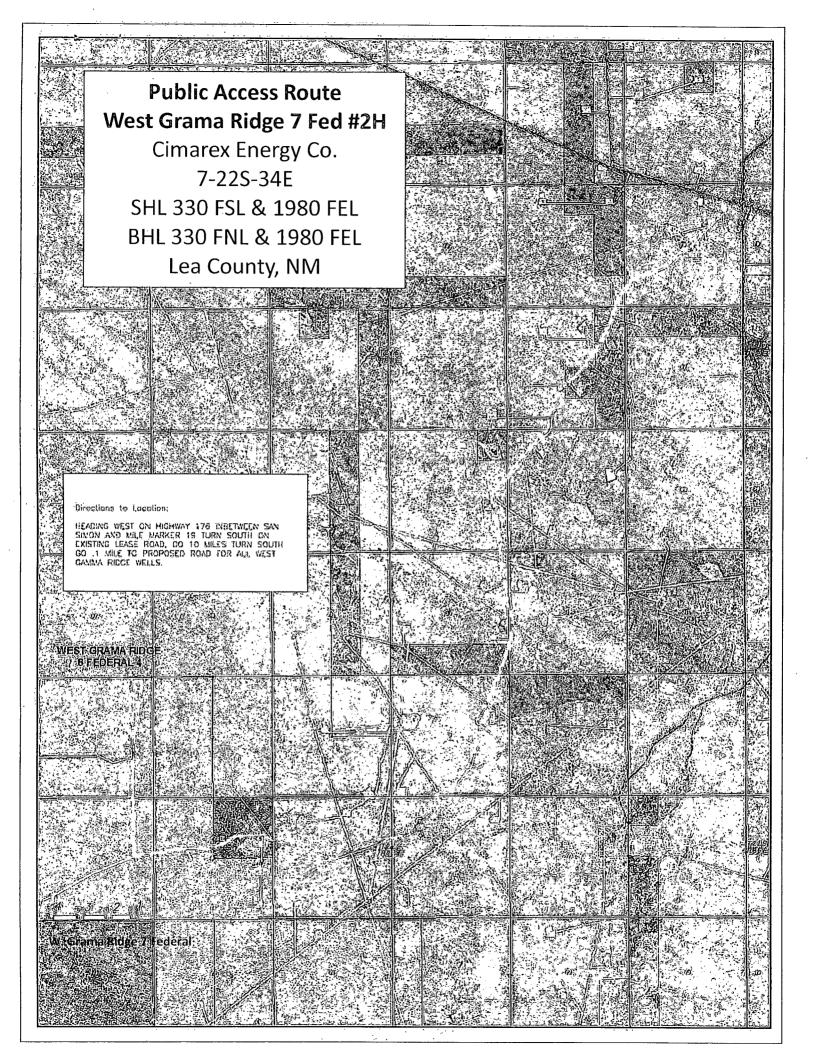


Exhibit B



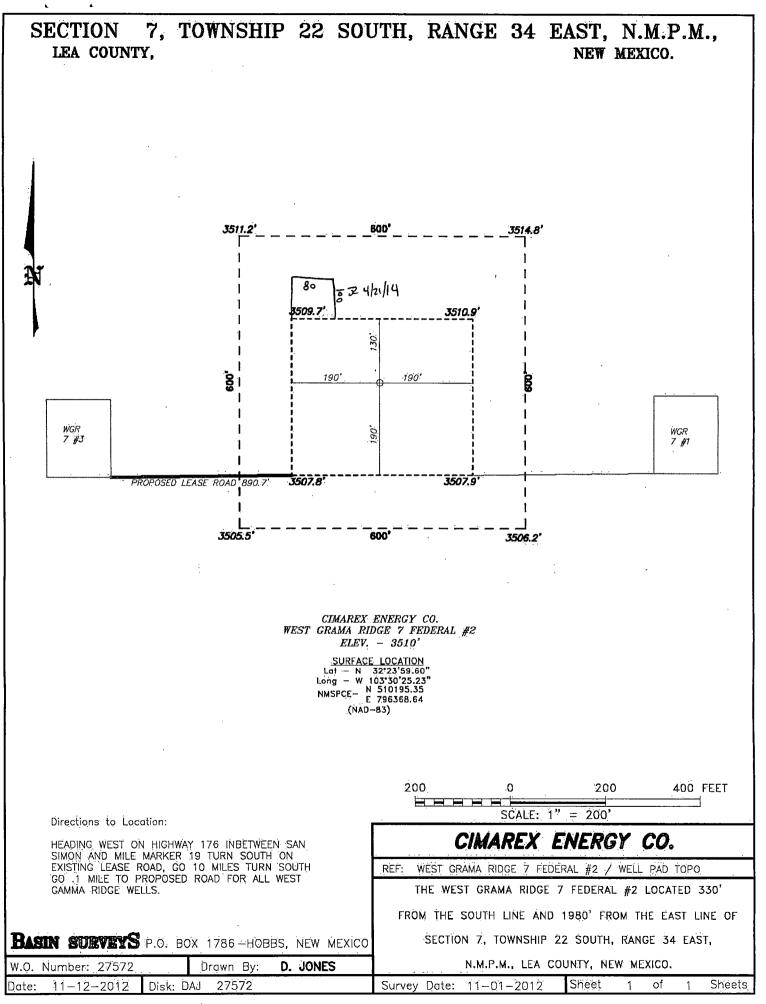
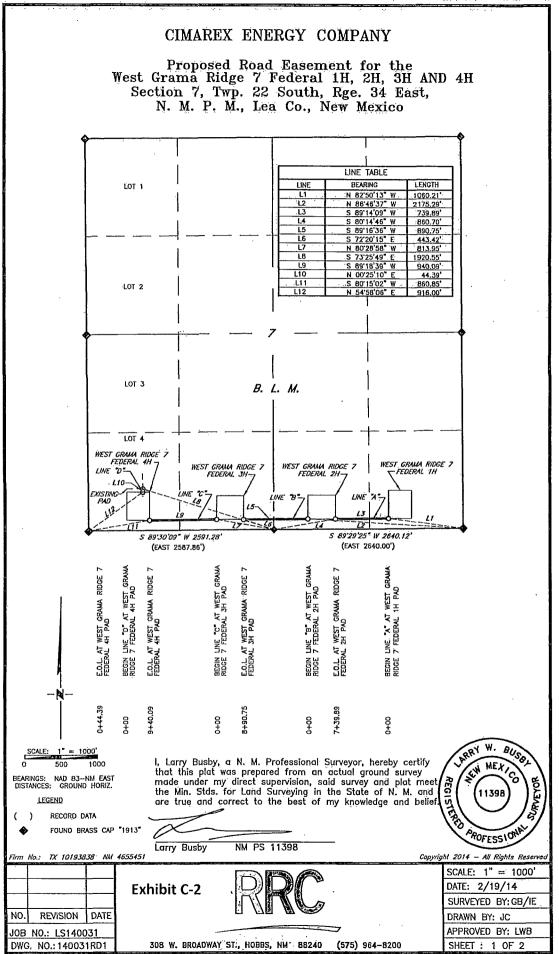


Exhibit C-1



April - Storigers

CIMAREX ENERGY COMPANY

Proposed Road Easement for the West Grama Ridge 7 Federal 1H, 2H, 3H AND 4H Section 7, Twp. 22 South, Rge. 34 East, N. M. P. M., Lea Co., New Mexico

DESCRIPTION

A strip of land 30 feet in width and 2,615.12 feet or 158.492 rods in length situated within Section 7. Township 22 South, Range 34 East, N. M. P. M., Lea County, New Mexico and being 15 feet left and 15 feet right of the following described survey of a centerline across State of New Mexico land:

Beginning at Engr. Sta. 0+00 for Line "A", a point which lies N 82'50'13" W, 1,060.21 feet from a brass cap, stamped "1913", found for the Southeast corner of the aforementioned Section 7;

Thence S 89'14'09" W, 729.89 feet to Engr. Sta. 7+29.89, the end of the survey and a point from which a brass cap, stamped "1913", found for the South quarter corner of the aforementioned Section 7 bears S 80'14'46" W, 860.70 feet;

Thence BEGINNING AGAIN at Engr. Sta. 0+00 for Line "B", a point which lies N 86'46'37" W, 2,175.29 feet from a brass cap, stamped "1913", found for the Southeast corner of the aforementioned Section 7;

Thence S 89'16'36" W, 890.75 feet to Engr. Sta. 8+90.75, the end of the survey and a point from which a brass cap, stamped "1913", found for the South quarter corner of the aforementioned Section 7 bears S 72'20'15" E, 443.42 feet;

Thence BEGINNING AGAIN at Engr. Sta. 0+00 for Line "C", a point which lies N 80'28'58" W, 813.95 feet from a brass cap, stamped "1913", found for the South quarter corner of the aforementioned Section 7;

Thence S 89'18'39" W, 940.09 feet to Engr. Sta. 9+40.09, the end of the survey and a point from which a brass cap, stamped "1913", found for the Southwest corner of the aforementioned Section 7 bears S 80'15'02" W, 860.85 feet;

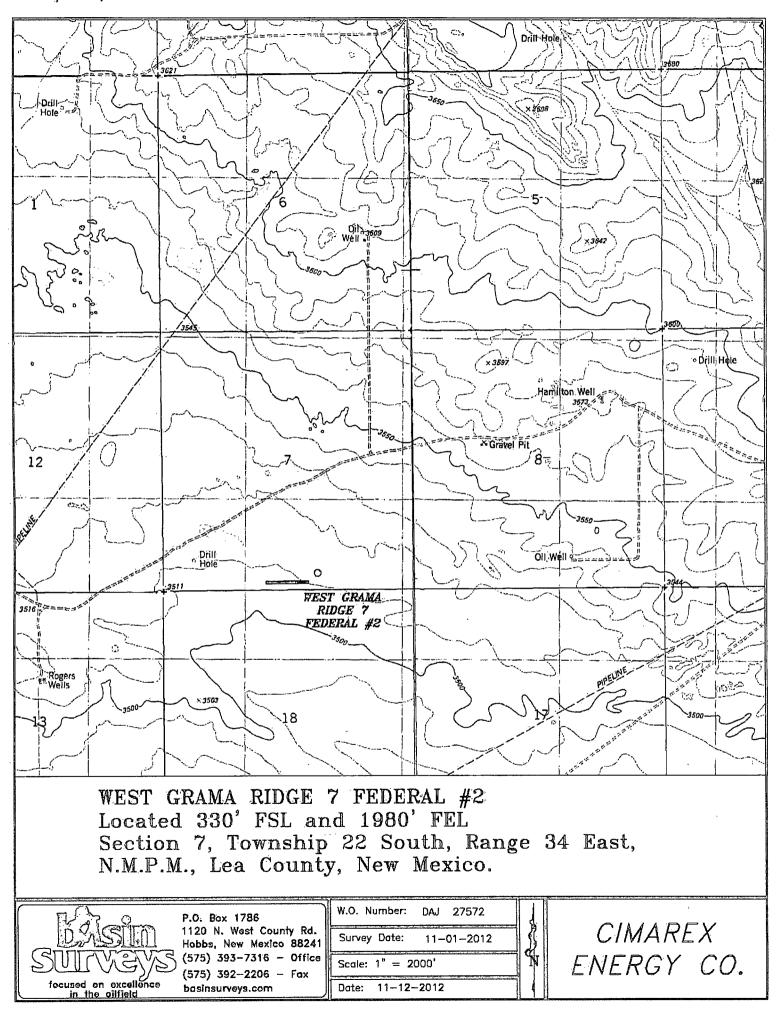
Thence BEGINNING AGAIN at Engr. Sta. 0+00 for Line "D", a point which lies N 54'58'06". E, 916.00 feet from which a brass cap, stamped "1913", found for the Southwest corner of the aforementioned Section 7;


Thence N 00:25'10" E, 44.39 feet to Engr. Sta. 0+44.39, the end of the survey and a point from which a brass cap, stamped "1913", found for the South quarter corner of the aforementioned Section 7 bears S 73'25'49" E, 1,920.55 feet.

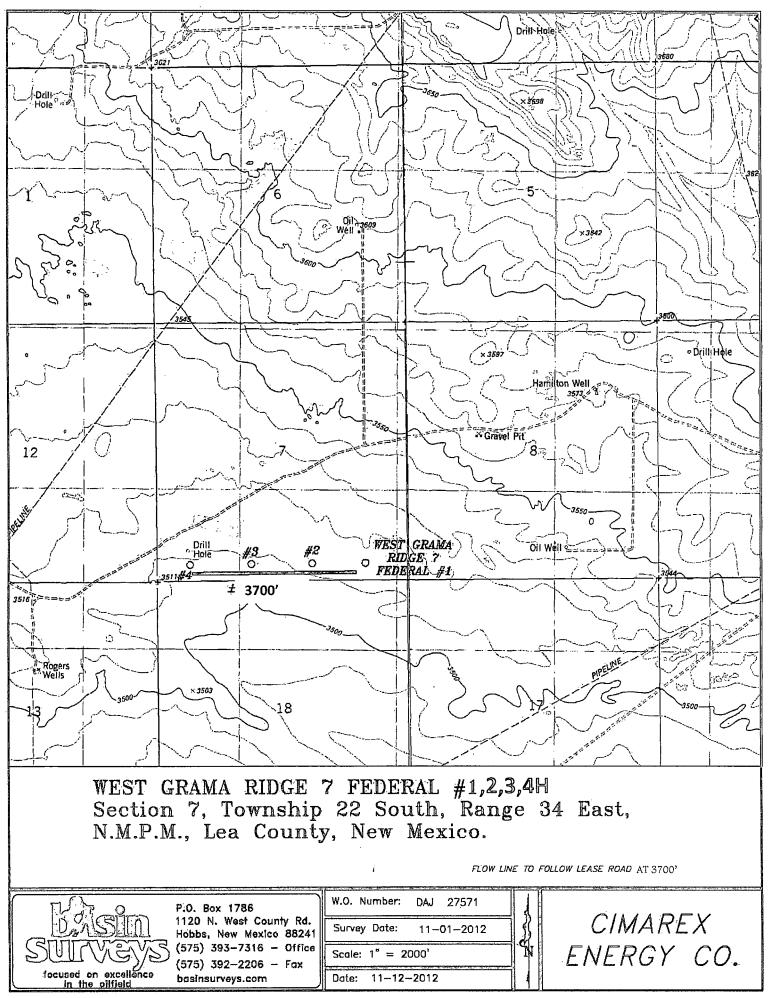
Said strip of land containing 1.801 acres, more or less, and is allocated by forties as follow:

SE 1/4 SE 1/4	0.185 Ac.	SW 1/4 S	E 1/4	0.647 Ac.
SE 1/4 SW 1/4	0.649 Ac.	Lot 4	0.3	20 Ac.

		HRRY W. OUSOL HRRY W. OUSOL HIJAN MEXICO USIN HIJAN APOFESSION
Firm No.: TX 10193838 NM	4655451	Copyright 2014 – All Rights Reserved SCALE: 1" = 1000'
	Exhibit C-2	DATE: 2/19/14
		SURVEYED BY: GB/IE
NO. REVISION DATE		DRAWN BY: JC
JOB NO.: LS140031		APPROVED BY: LWB
DWG. NO.: 140031RD2	308 W. BROADWAY ST.; HOBBS, NM 88240 (575) 964-8200	SHEET : 2 OF 2



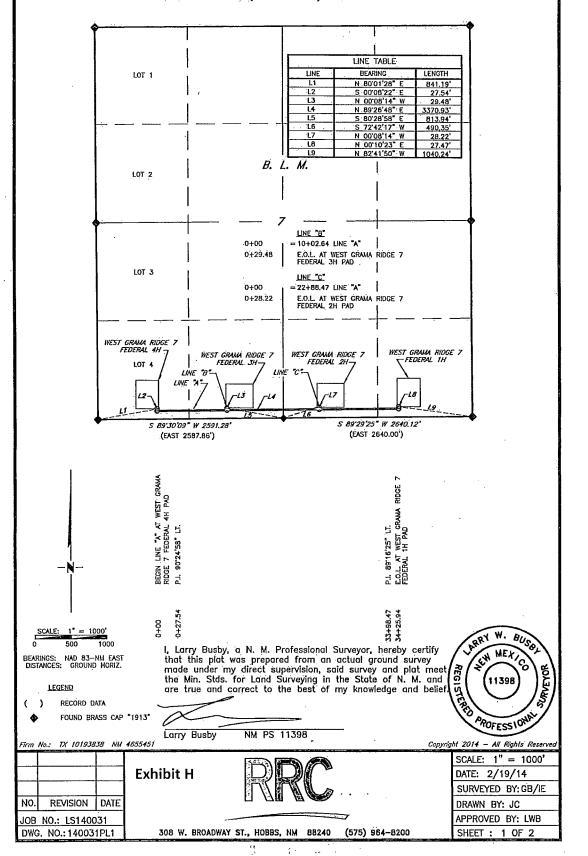




Evhihit C

CIMAREX ENERGY COMPANY

Proposed Pipeline for the West Grama Ridge 7 Federal 1H, 2H, 3H and 4H Section 7, Twp. 22 South, Rge. 34 East, N. M. P. M., Lea Co., New Mexico



CIMAREX ENERGY COMPANY

Proposed Pipeline for the West Grama Ridge 7 Federal 1H, 2H, 3H and 4H Section 7, Twp. 22 South, Rge. 34 East, N. M. P. M., Lea Co., New Mexico

DESCRIPTION

A strip of land 30 feet in width and 3,483.64 feet or 211.130 rods in length situated within Section 7, Township 22 South, Range 34 East, N. M. P. M., Lea County, New Mexico and being 15 feet left and 15 feet right of the following described survey of a centerline across State of New Mexico land:

Beginning at Engr. Sta. 0+00 for Line "A", a point which lies N 80.01.28" E, 841.19 feet from a brass cap, stamped "1913", found for the Southwest corner of the aforementioned Section 7;

Thence S 00'08'22" E, 27.54 feet to Engr. Sta. 0+27.54, a P. I. of 90'24'58" left;

Thence N 89'26'48" E, 3,370.93 feet to Engr. Sta. 33+98.47, a P. I. of 89'16'25: left;

Thence N 00°10'23" E, 27.47 feet to Engr. Sta. 34+25.94, the end of the survey and a point which lies N 82'41'50" W, 1,040.24 feet from a brass cap, stamped "1913", found for the Southeast corner of the above-mentioned Section 7;

Thence BEGINNING AGAIN at Engr. Sta. 0+00 (= 10+02.64 Line "A") for Line "B" a point which lies N 85'57'12" E, 1,808.09 feet from a brass cap, stamped "1913", found for the Southwest corner of the aforementioned Section 7;

Thence N 00'08'14" E, 29.48 feet to Engr. Sta. 0+29.48, the end of the survey and a point from which a brass cap, stamped "1913", found for the South quarter corner of the aforementioned Section 7 bears S 80'28'58" E, 813.94 feet;

Thence BEGINNING AGAIN at Engr. Sta. 0+00 (= 22+88.47 Line "A") for Line "C" a point which lies N 87'29'10" W 2,143.89 feet from a brass cap, stamped "1913", found for the Southeast corner of the aforementioned Section 7;

Thence N 00'08'14" W, 28.22 feet to Engr. Sta. 0+28.22, the end of the survey and a point from which a brass cap, stamped "1913", found for the South quarter corner of the aforementioned Section 7 bears S 72'42'17" W, 490.35 feet.

Said strip of land contains 2.399 acres, more or less, and is allocated by forties as follows:

SE 1/4 SE 1/4	4 0.218 Ac.	SW 1/4 SE 1/4	0.929 Ac.
SE 1/4 SW 1/	4 0.929 Ac.	Lot 4	0.323 Ac.

R	URRY W. BUSBI	と言い
	PART POFESSIONAL	/

Firm No.: TX 10193838 NM 4	4655451		Copyright 2014 - All Rights Reserved
			SCALE: 1" = 1000'
	Exhibit H		DATE: 2/19/14
			SURVEYED BY: GB/IE
NO. REVISION DATE			DRAWN BY: JC
JOB NO.: LS140031		in the second	APPROVED BY: LWB
DWG. NO .: 140031PL2	308 W. BROADY	WAY ST., HOBBS, NM 88240 (575) 964-8200	SHEET : 2 OF 2
	<u> </u>	- 「「「「「「「」」」、「「「」」、「「」」、「」、「」、「」、「」、「」、「」、	