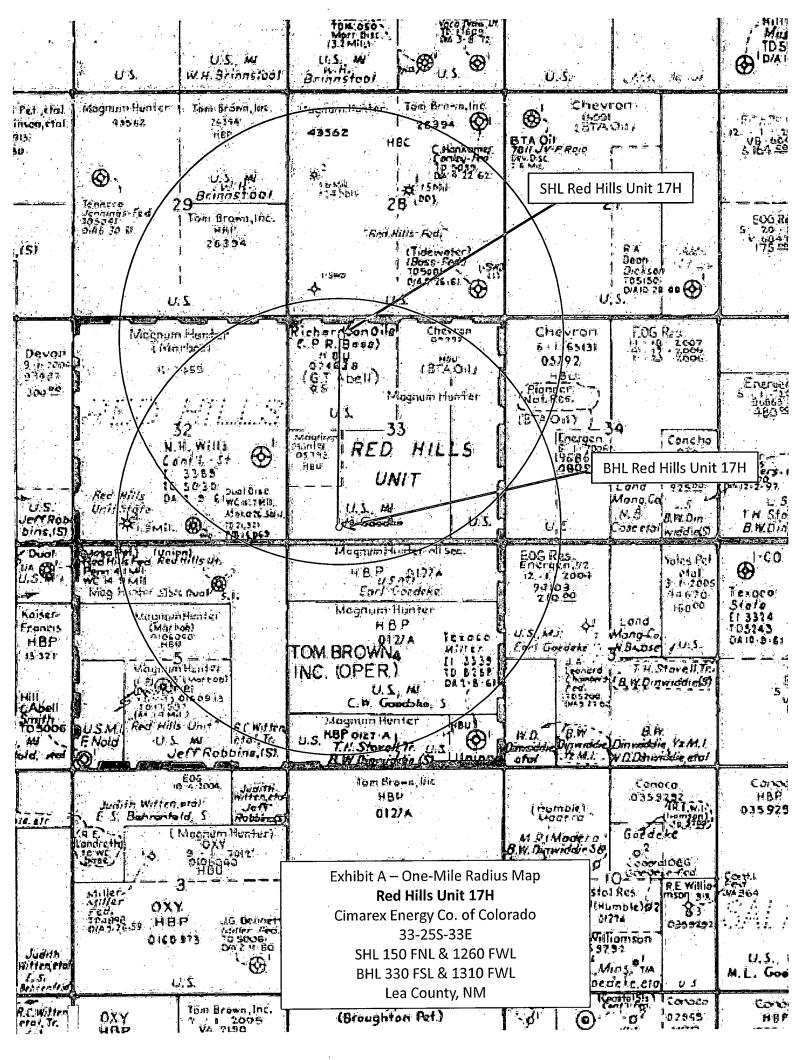
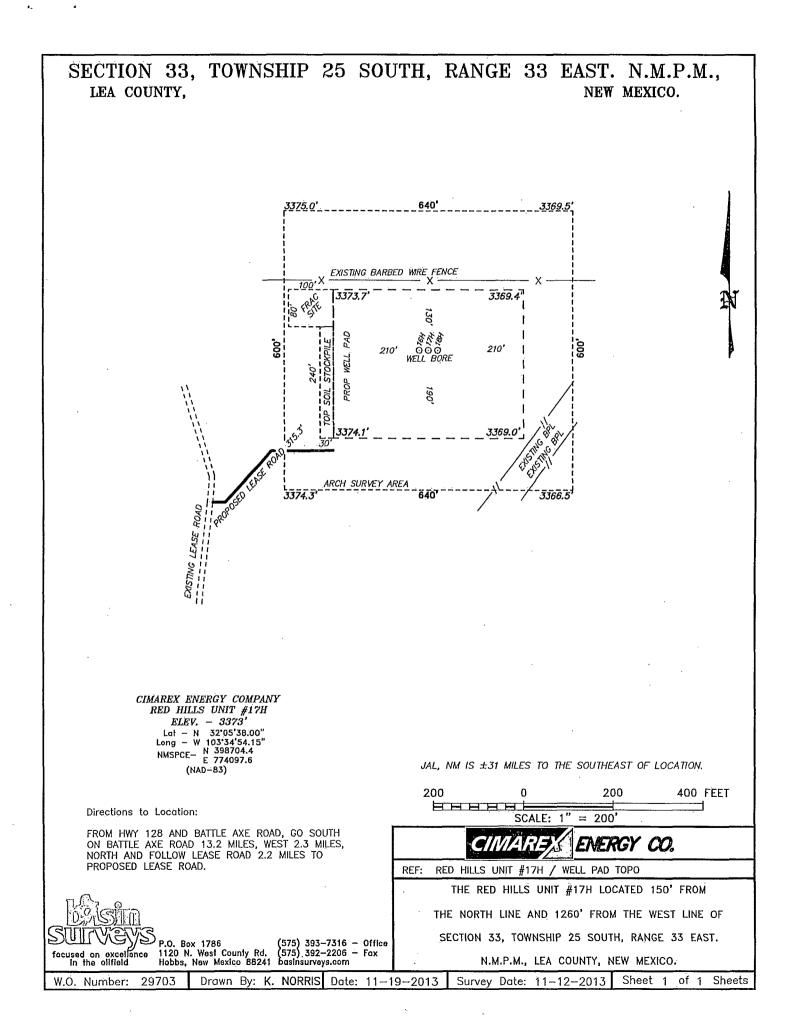
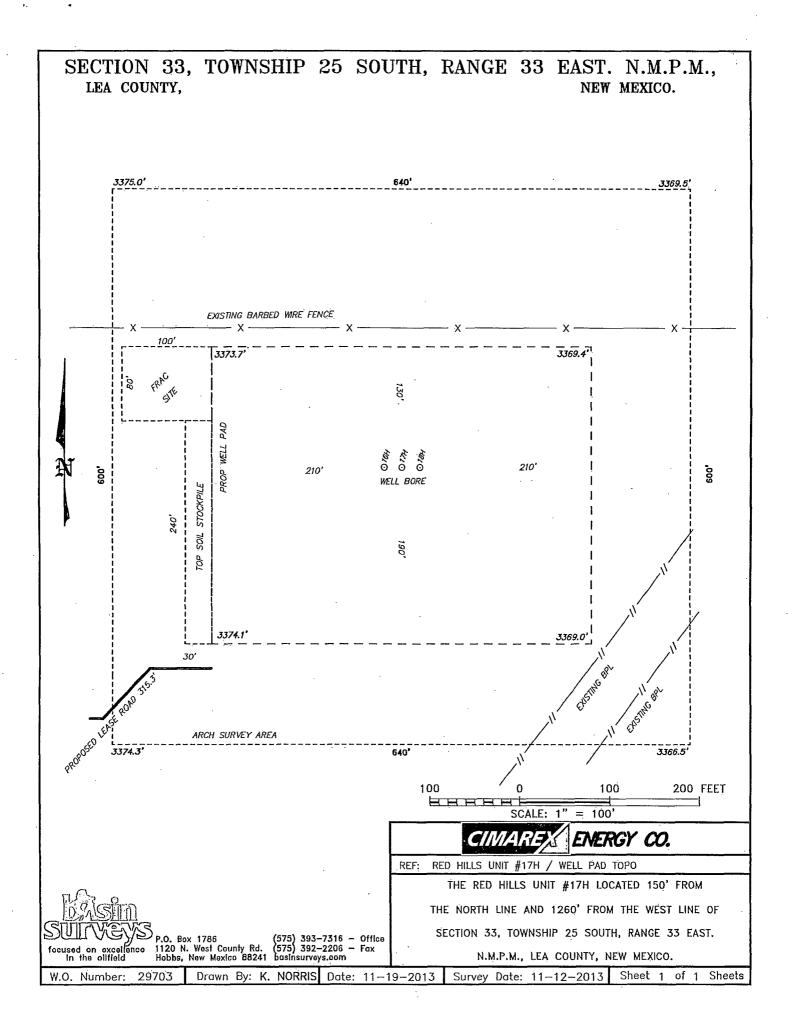
Form C-102 DISTRICT 1 1625 N. French Dr., Hobby, NH 88240 Phone (676) 393-6161 Fax: (676) 393-0720 State of New Mexico Energy, Minerals and Natural Resources Department Revised August 1, 2011 DISTRICT II Submit one copy to appropriate 611 S. First St., Artesia, NM 88210 Phone (575) 748-1283 Pax: (576) 748-9720 District Office OIL CONSERVATION DIVISION DISTRICT III 1220 South St. Francis Dr. 1000 Rio Brazos Rd., Aztec, NM 87410 Phone (506) 334-8178 Fax: (605) 334-8170 Santa Fe, New Mexico 87505 DISTRICT IV 1220 S. St. Francis Dr., Santa Fe, NM 87505 Phone (505) 478-3460 Fax: (505) 478-3462 □ AMENDED REPORT WELL LOCATION AND ACREAGE DEDICATION PLAT API Number Pool Code Pool Name 30-025- 4232 62573290 97994 6 Property Name Well Number Property Code 3*01*7 94 4 **RED HILLS UNIT** 17H OGRID No. Operator Name Elevation CIMAREX ENERGY COMPANY OF COLORADO 3373 162683 Surface Location Lot Idn UL or lot No. Feet from the North/South line Section Township Range Feet from the East/West line County 150 D 33 25 S 33 E NORTH 1260 WEST LEA Bottom Hole Location If Different From Surface UL or lot No. Lot Idn Feet from the North/South line Section Township Range Feet from the East/West line County 33 E 25 S 330 SOUTH М 33 1310 WEST LEA Consolidation Code Dedicated Acres Joint or Infill Order No. 320 Pending NO ALLOWABLE WILL BE ASSIGNED TO THIS COMPLETION UNTIL ALL INTERESTS HAVE BEEN CONSOLIDATED OR A NON-STANDARD UNIT HAS BEEN APPROVED BY THE DIVISION N.: 393560.8 E.: 775471.6 (NAD83) 150' N : 392871.9 E : 778103 5 **OPERATOR CERTIFICATION** 1260 S.L. I hereby certify that the information contained herein is true and complete to the best of my knowledge and belief, and that this organization either owns a working interest or unLEAsed mineral interest in the land including the proposed bottom hole location or has a right to drill this well at this location pursuant to a contract with an owner of such a mineral or working interest, or to a willuntary pooling greement or a computedy pooling of the herefore entered by the display : 395243.7 : 772836 B (NAD33) I. (NAD33) *ิววีธธ.5*' 3374:3 SURFACE LOCATION HOBBS OCD Lat - N 32'05'38.00" ong - W 103'34'54.15" NMSPCE- N 398704.4 E 774097.6 DEC 10 9 2014 V (NAD-83) /31/201 Sign Date RECEIVED NM024368A ferri St Printed Name Ktathem@cimarex.com Email Address ¢ SURVEYOR CERTIFICATION I hereby certify that the well location shown on this plat was plotted from field notes of actual surveys made by me or under my supervison and that the same is true and NM05792A correct to the hoot my belief. EXBER. 10 NO) 3 MEHICO and the second S Date ν K Signe Prof urveyor 71% PROPOSED BOTTOM HOLE LOCATION Lot - N 32'04'50.50" Long - W 103'34'53.59" NMSPCE - N 393905.5 NMSPCE - E 774179.2 NM05792 7977 RAST (NAD-83) 5 В.Н. 0' 500' 1000' 1500 2000 1310 4 N.: 393597.5 E.: 778157.9 : 393567.9 SCALE: 1" = 1000 330 772671.0 (REDAN) WO Num.: 29703 LECA)

. 24

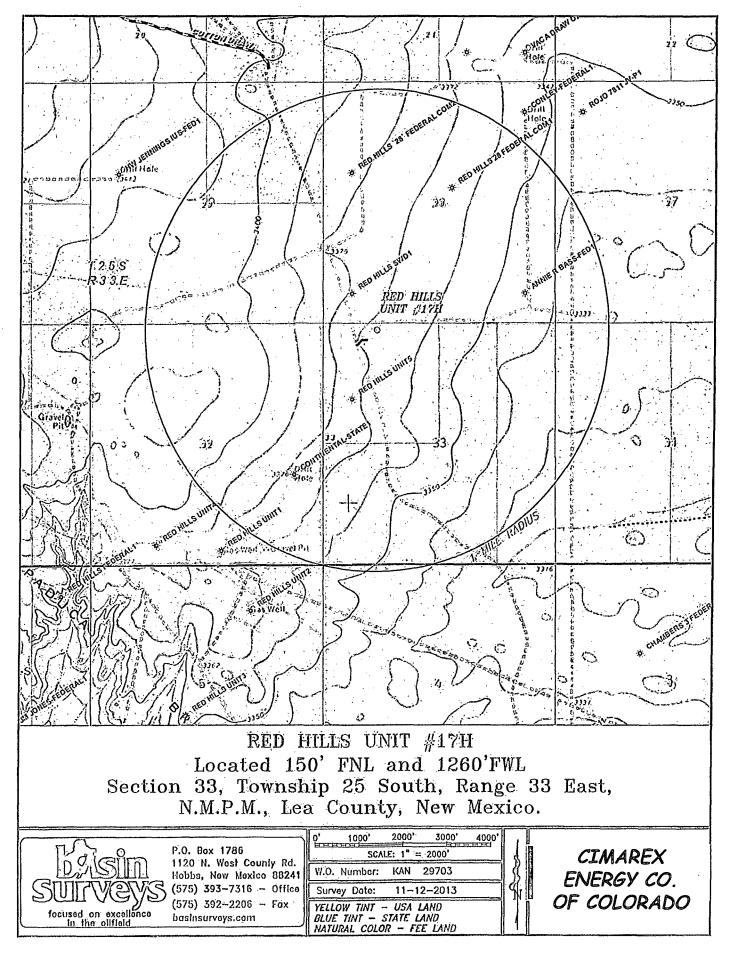
## DEC 1 0 2014



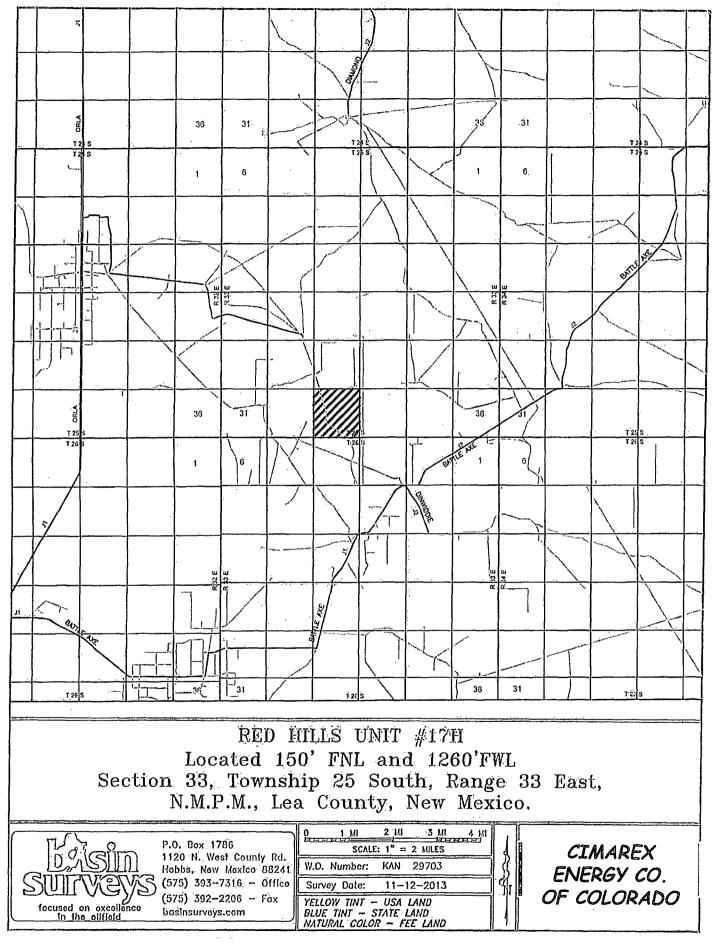









•



.

Exhibit B



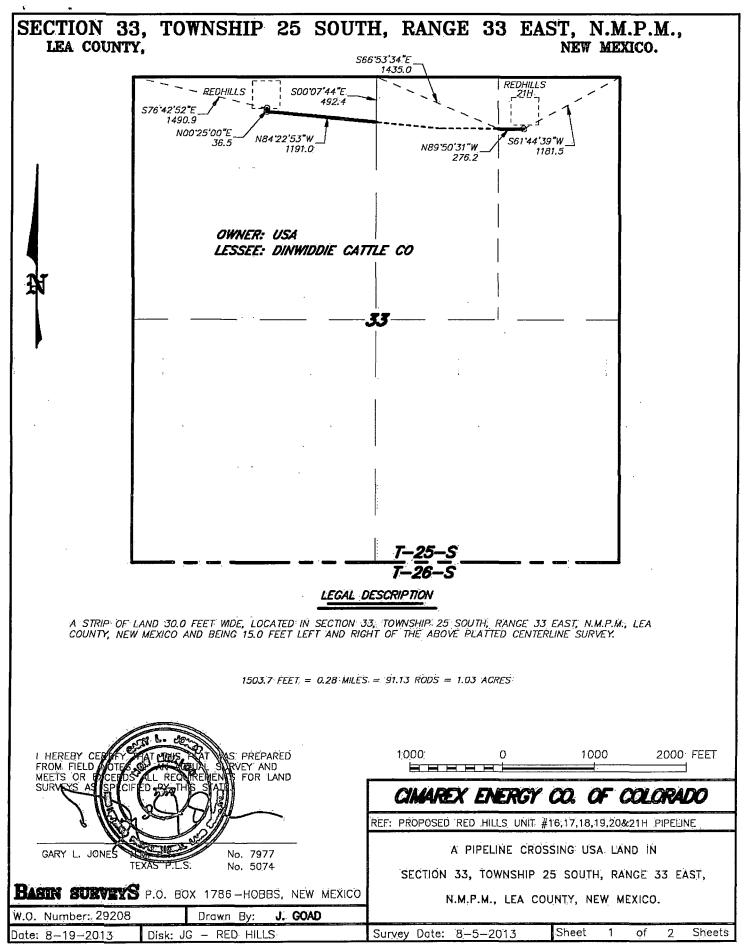


Exhibit G

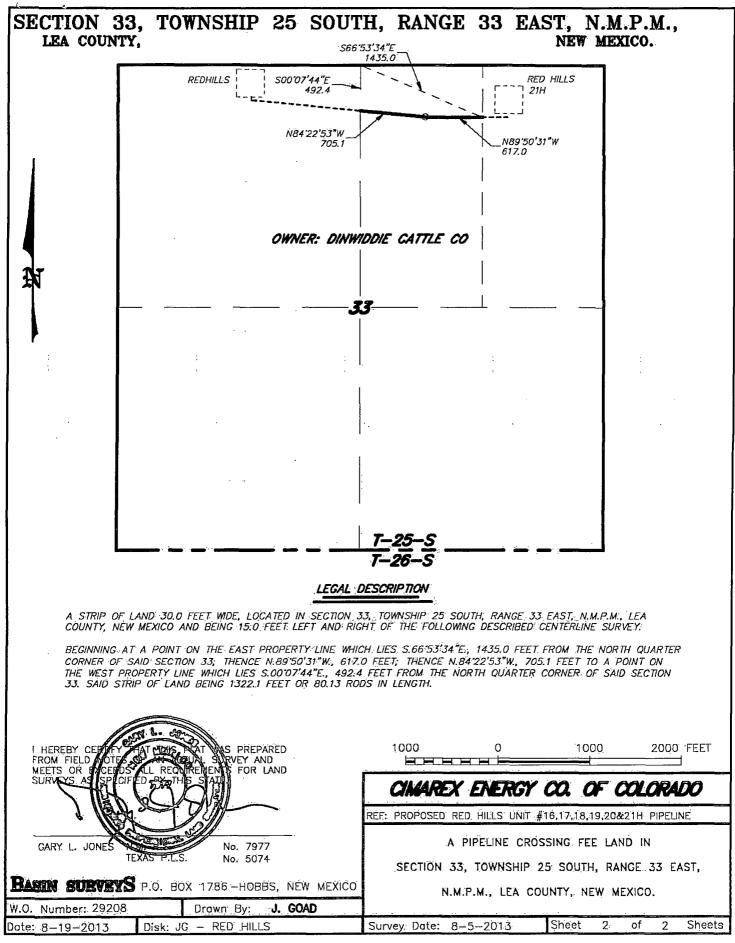


Exhibit G

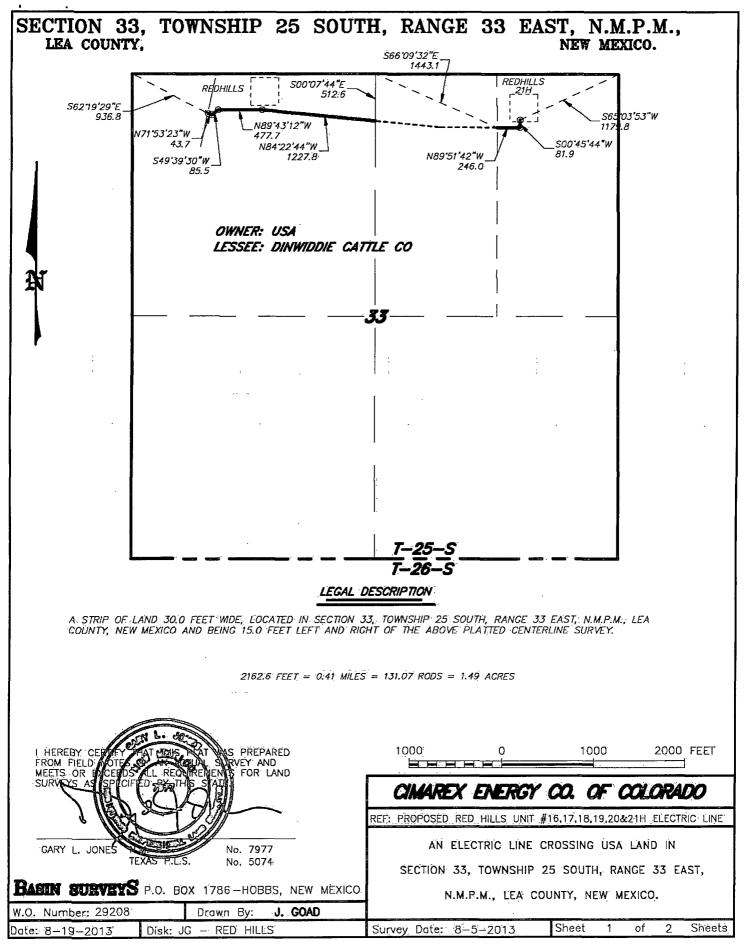


Exhibit H

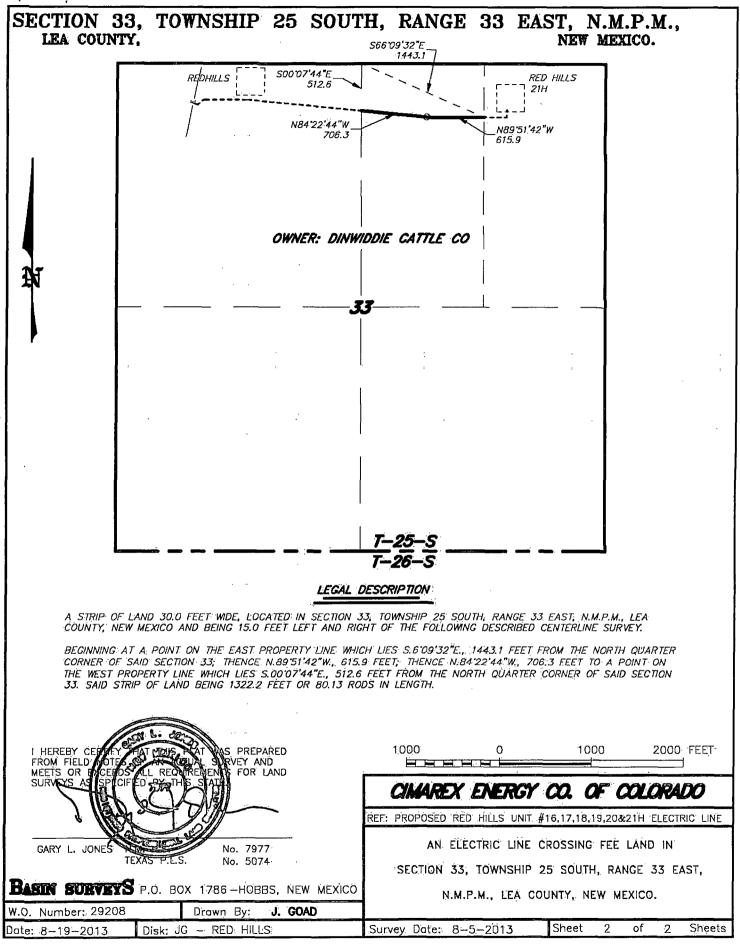


Exhibit H

