

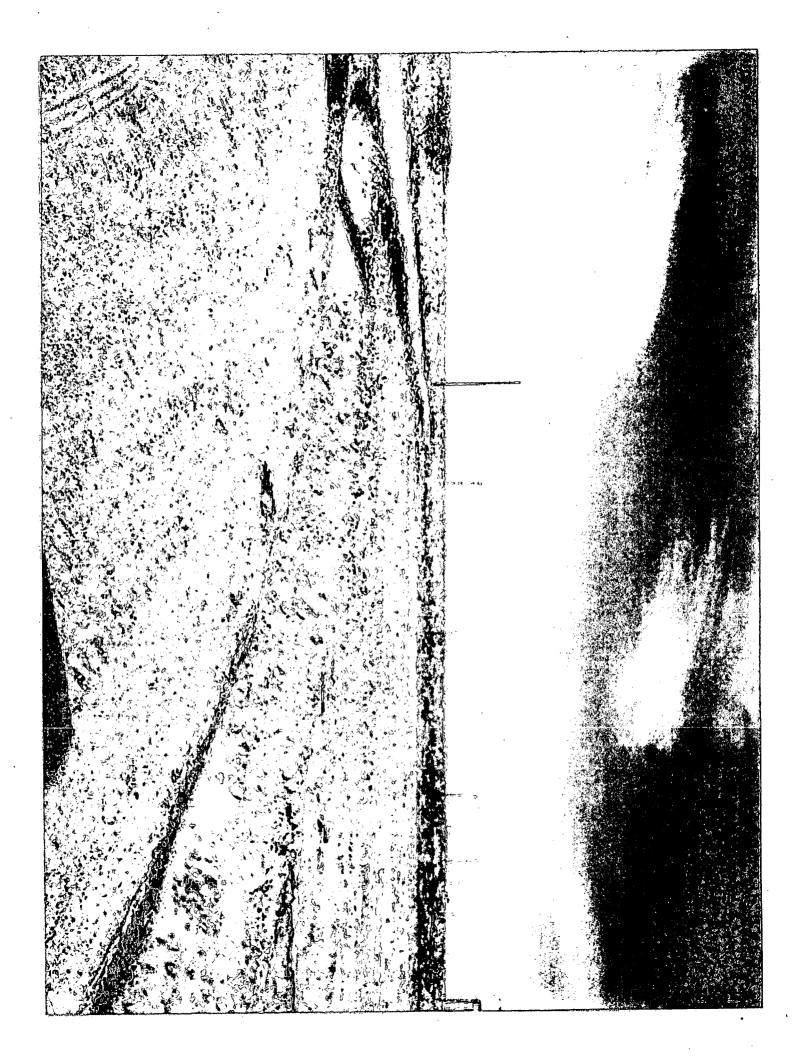
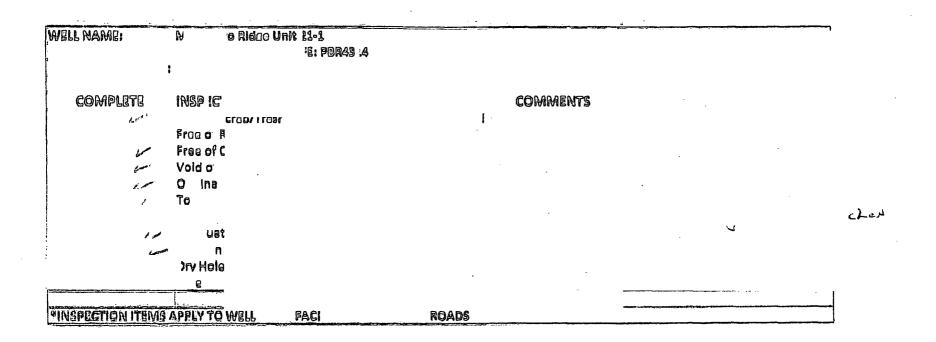
B	UNITED STATES DEPARTMENT OF THE INTERIOR BUREAU OF LAND MANAGEMENT SUNDRY NOTICES AND REPORTS ON WE onot use this form for proposals to drill or to re- ndoned well. Use form 3160-3 (APD) for such p			BSOCD 142015 CEMED	FORM APPROVED OMB NO. 1004-0135 Expires: July 31, 2010 5. Lease Serial No. NMNM02391A 6. If Indian, Allottee or Tribe Name	
SUBMIT IN TRIPLICATE - Other instructions on reverse side.					7. If Unit or CA/Agreement, Name and/or No.	
1. Type of Well Soli Well Gas Well Oth				8. Well Name and No. MESCALERO RIDGE UNIT 211		
2. Name of Operator LINN OPERATING INC / E-Mail: Imoreno@linnenergy.com					9. API Well No. 30-025-02391	
3a. Address 600 TRAVIS STREET SUITE HOUSTON, TX 77002	3b. Phone No Ph: 713-90 Fx: 832-209)	10. Field and Pool, or Exploratory QUAIL RIDGE;BONE SPRING		
4. Location of Well (Footage, Sec., T., R., M., or Survey Description)					11. County or Parish, and State	
Sec 21 T19S R34E Mer NMP 32.651174 N Lat, 103.571789	"L /			LEA COUNTY, NM		
12. CHECK APP	ROPRIATE BOX(ES) TO) INDICATE	NATURE OF 1	NOTICE, R	EPORT, OR OTHER DATA	
TYPE OF SUBMISSION	TYPE OF ACTION					
☑ Notice of Intent→ ☑ Subsequent Report			ture Treat	🛛 Reclam	,	
Final Abandonment Notice			v Construction		—	
L I mai Abandonment Notice	Convert to Injection	D Plug	; and Abandon 7 Back			
determined that the site is ready for f LOCATION HAS BEEN RECL SPRING GROWING SEASON Accepted for f Approval Subj If BLM Object additional wor Date: /- 2 - Signature:	ied photo Dection. Ved,	TIAL INSPECTIO		JAN 2 2015 BUDEAU OF LAND MANAGEMENT CARLSBAD FIELD OFFICE		
14. I hereby certify that the foregoing is true and correct. Electronic Submission #285251 verified by the BLM Well Information System For LINN OPERATING INC, sent to the Hobbs						
Name (Printed/Typed) LAURA A		Title REGULATORY COMPLIANCE ADVISOR				
Signature (Electronic S		Date 12/15/2014				
THIS SPACE FOR FEDERAL OR STATE OFFICE USE						
Approved By		· ·	Title		Date	
Conditions of approval, if any, are attached. Approval of this notice does not warrant or certify that the applicant holds legal or equitable title to those rights in the subject lease which would entitle the applicant to conduct operations thereon.			Office			
Title 18 U.S.C. Section 1001 and Title 43 States any false, fictitious or fraudulent	U.S.C. Section 1212, make it a statements or representations as	crime for any pe to any matter w	rson knowingly and ithin its jurisdiction.	willfully to ma	ske to any department or agency of the United	
	TOR-SUBMITTED ** O	PERATOR	SUBMITTED *	* OPERAT	OR-SUBMITTED **	









Submit One Copy To Appropriate District Office District I 1625 N. French Dr., Hobbs, NM 88240 District II 811 S. First St., Artesia, NM 88210 District III 1000 Rio Brazos Rd., Aztec, NM 87410 <u>District IV</u> 1220 S. St. Francis Dr., Santa Fe, NM 87505	Energy, Minerals and Natural Reso OIL CONSERVATION DIVISI 1220 South St. Francis Dr. Santa Fe, NM 87505	WELL API NO. 30-025-02391 5. Indicate Type of Lease STATE FEE STED 6 Oil & Gas Lease No.				
SUNDRY NOT (DO NOT USE THIS FORM FOR DIFFERENT RESERVOIR. USE PROPOSALS.)	ICES AND REPORTS ON WELLS L OR TO DEEPEN OR PLUG BACK T ERMIT" (FORM C-101) FOR SUCH	7. Lease Name or Unit Agreement Name TO A				
1. of Well: Well	Gas Well [] Other	Well				
2. Name of	_	9. OGRID				
· ·	ت ب	10 Parl				
3 of 600 ravis 0		10. Pool or				
4. Well	2					
Unit		om the W_{line}				
Section	NMPM 11. (Show DR, RKB, RT,	GR etc)				
12. Check Appropriate Box t	o Indicate Nature of Notice, Report or	Other Data				
, , , , , , , , , , , , , , , , , , , ,	· · ·					
NOTICE OF INTENTION TO: SUBSEQUENT REPORT OF: PERFORM REMEDIAL WORK PLUG AND ABANDON REMEDIAL WORK ALTERING CASING TEMPORARILY ABANDON CHANGE PLANS COMMENCE DRILLING OPNS. P AND A PULL OR ALTER CASING MULTIPLE COMPL CASING/CEMENT JOB						
OTHER:		is after				
been remediated in compliance with OCD rules and terms of the Operator's pit permit and plan. Rat hole and cellar have been filled and leveled. Cathodic protection holes have been properly abandoned. A steel marker at least 4" in diameter and at least 4' above ground level has been set in concrete. It shows the						
ACE.						
The location has been leveled as nearly as possible to original ground contour and has been cleared of all junk, trash, flow lines and						
least two feet below ground level. battery and pit location(s) have been remediated in compliance with plan. All flow lines, production equipment and junk have been removed						
from lease and well location. All metal bolts and other materi to be removed.) All other environmental concer Pipelines and flow lines have b retrieved flow lines and pipelines. If this is a one-well lease location, except for utility's di	ns have been addressed as pe	een removed. (Poured onsite concrete bases do not have				
When all work has been comp						
SIGNATURE Bol Co	TITLE +	Innenergy, com PHONE 575 390-8007				
TYPE OR PRINT NAME Bob For State Use Only	Akin E-MAIL: rakine	linnenergy, com PHONE 525 390-8007				
APPROVED BY:		DATE				

٠ •

.

...