


JAN 2 1 2015 85




N.M.P.M., Lea County, New Mexico.

Exhibit A



P.O. Box 1786 1120 N. West County Rd. Hobbs, New Mexico 88241 (575) 393-7316 - Office (575) 392-2206 - Fax basinsurveys.com
 O'
 1000'
 2000'
 3000'
 4000'

 SCALE:
 1" = 2000'
 1000'
 1000'
 1000'
 1000'
 1000'
 1000'
 1000'
 1000'
 1000'
 1000'
 1000'
 1000'
 1000'
 1000'
 1000'
 1000'
 1000'
 1000'
 1000'
 1000'
 1000'
 1000'
 1000'
 1000'
 1000'
 1000'
 1000'
 1000'
 1000'
 1000'
 1000'
 1000'
 1000'
 1000'
 1000'
 1000'
 1000'
 1000'
 1000'
 1000'
 1000'
 1000'
 1000'
 1000'
 1000'
 1000'
 1000'
 1000'
 1000'
 1000'
 1000'
 1000'
 1000'
 1000'
 1000'
 1000'
 1000'
 1000'
 1000'
 1000'
 1000'
 1000'
 1000'
 1000'
 1000'
 1000'
 1000'
 1000'
 1000'
 1000'
 1000'
 1000'
 1000'
 1000'
 1000'
 1000'
 1000'
 1000'
 1000'
 1000'



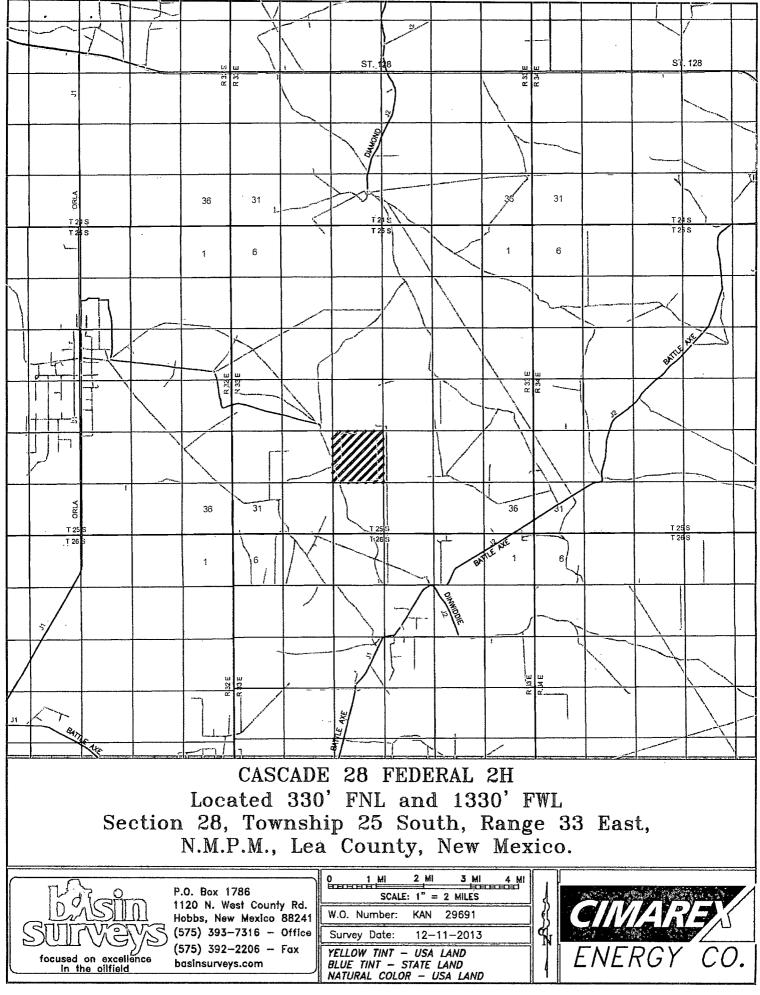


Exhibit B

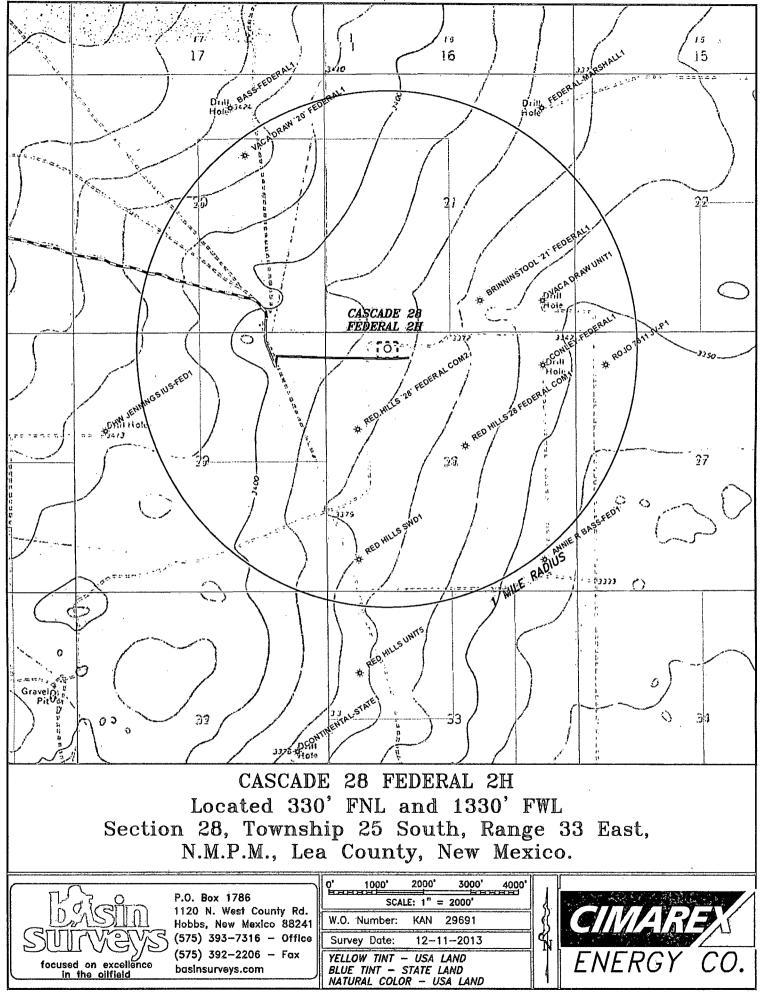

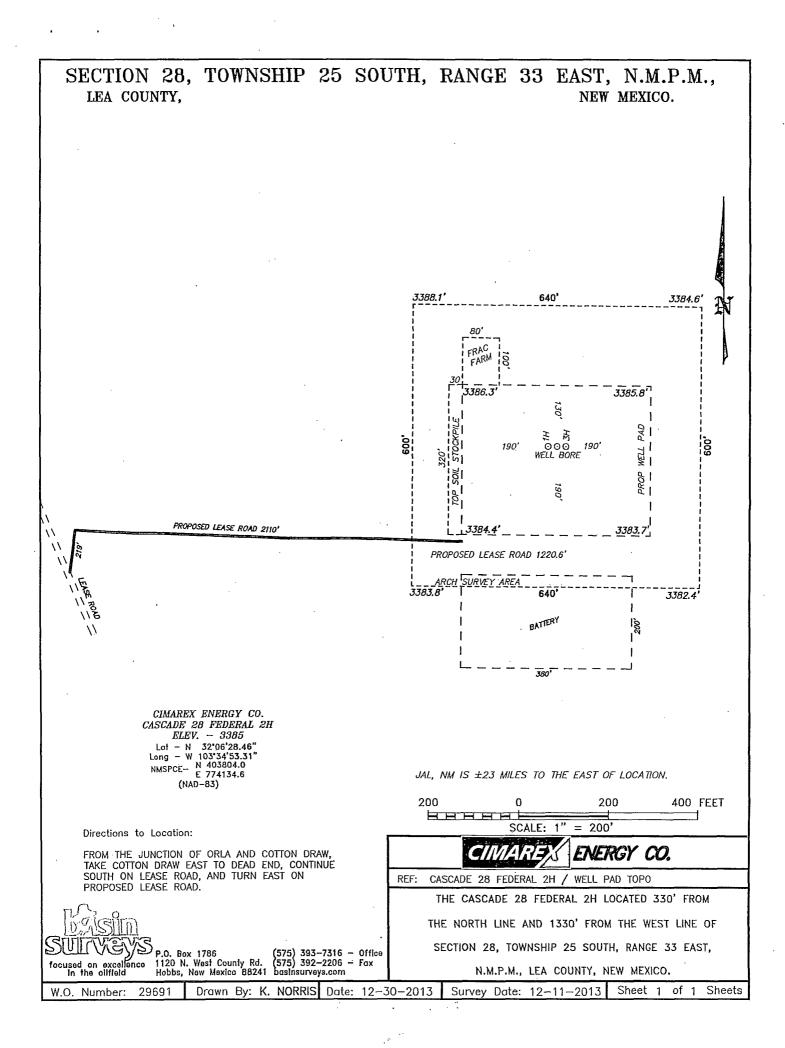


Exhibit C





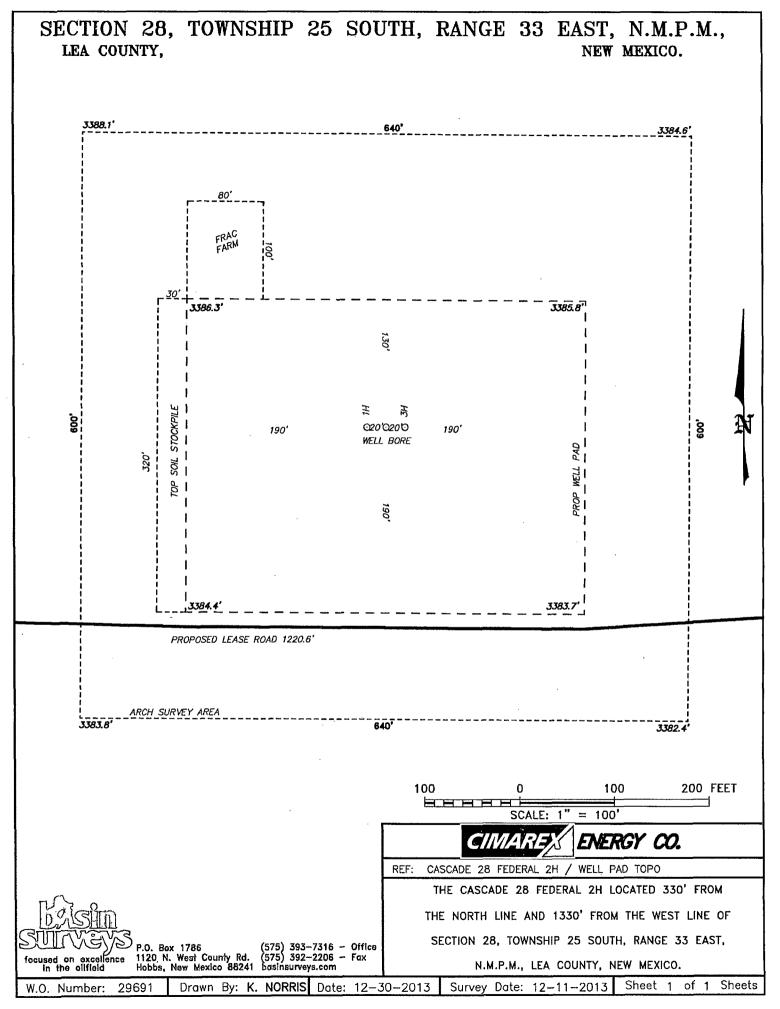


Exhibit D-2

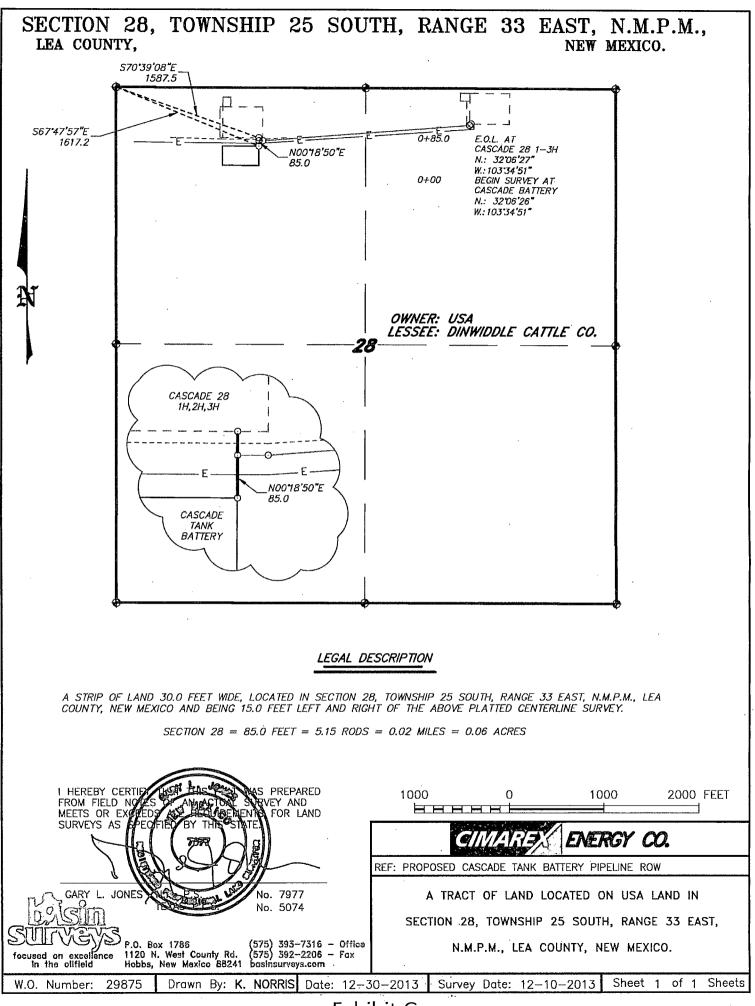
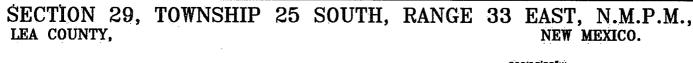
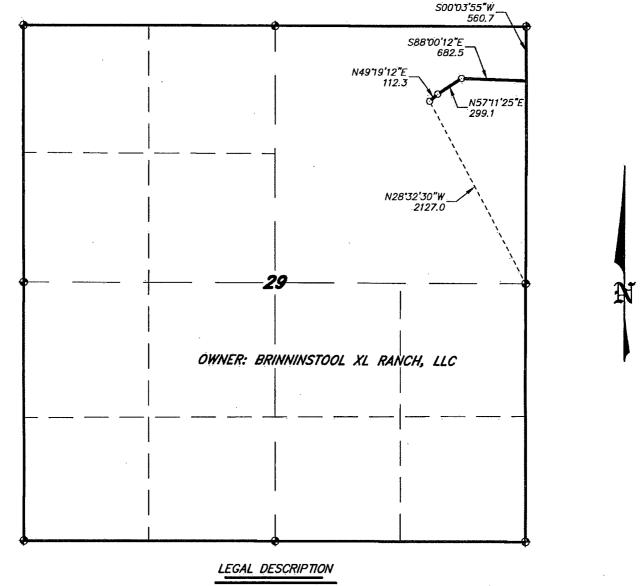


Exhibit G

.





AN ELECTRIC LINE LOCATED IN SECTION 29, TOWNSHIP 25 SOUTH, RANGE 33 EAST, N.M.P.M., LEA COUNTY, NEW MEXICO AND BEING MORE PARTICULARLY DESCRIBED AS FOLLOWS:

BEGINNING AT A POINT WHICH LIES N.28'32'30"W., 2127.0 FEET FROM THE EAST QUARTER SECTION OF SAID SECTION 29; THENCE N.49'19'12"E., 112.3 FEET; THENCE N.57'11'25"E., 299.1 FEET; THENCE S.88'00'12"E., 682.5 FEET TO A POINT ON THE EAST SECTION LINE WHICH LIES S.00'03'55"W., 560.7 FEET FROM THE NORTHEAST CORNER OF SAID SECTION 29. SAID STRIP OF LAND BEING 1093.9' FEET OR 66.30 RODS IN LENGTH AND CONTAINING 0.75 ACRES, MORE OR LESS.

I HEREBY CERTIFY HIST THIS FAST WAS PREPARED FROM FIELD NOTES OF AN ACTOR SURVEY AND MEETS OR EXTREMENTATION FOR LAND	1000 0 1000 2000 FEET
SURVEYS AS SPECIFIED BY THIS STATE	CIMAREX ENERGY CO.
	REF: PROPOSED CASCADE ELECTRIC LINE
GARY L. JONES NO. 7977 No. 5074	AN ELECTRIC LINE LOCATED ON STATE LAND IN
CITICA EXAS	SECTION 29, TOWNSHIP 25 SOUTH, RANGE 33 EAST,
focused on excellance In the olifield Hobbs, New Mexico 88241 basinsurveys.com	N.M.P.M., LEA COUNTY, NEW MEXICO.
W.O. Number: 29690 Drawn By: K. NORRIS Date: 12-3	30-2013 Survey Date: 12-11-2013 Sheet 1 of 2 Sheets

Exhibit H


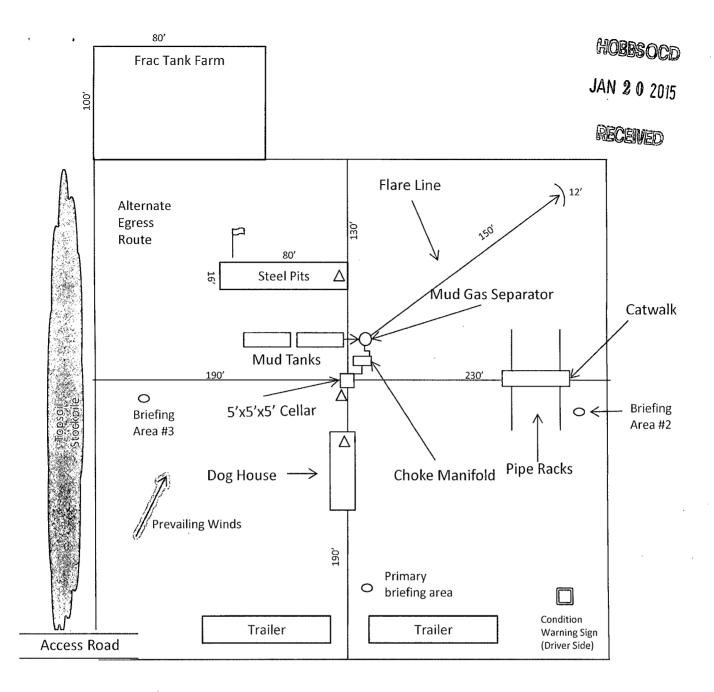


Exhibit H



N
 Exhibit D-1 - Rig Diagram
 Cascade 28 Federal 2H
 Cimarex Energy Co.
 28-25S-33E
 SHL 330 FNL & 1330 FWL
 BHL 330 FSL & 1330 FWL
 Lea County, NM

0

Briefing Areas