## State of New Mexico Energy, Minerals & Natural Resources Department FROE FORM C-102 District I 1625 N. French Dr., Hobbs, NM 88240 Phone: (575) 393-6161 Fax: (575) 393-0720 **Revised August 1, 2011** District II 811 S. First St., Artesia, NM 88210 Phone: (575) 748-1283 Fax: (575) 748-9720 Submit one copy to appropriate **District Office** District III 1000 Rio Brazos Road, Aztec, NM 87410 Phone: (505) 334-6178 Fax: (505) 334-6170 CONSERVATION DIVISION 1220 South St. Francis Dr. District IV 1220 S. St. Francis Dr., Sante Fe, NM 87505 AMENDED REPORT Sante Fe, NM 87505 Phone: (505) 476-3460 Fax: (505) 476-3462 WELL LOCATION AND ACREAGE DEDICATION PLAT

		**	ELL LO	CATIO	AUDACI	EAGE DEDICA		1		
<sup>1</sup> API Number				<sup>2</sup> Pool Code		<sup>3</sup> Pool Name				
30-025- 42404		<b>+</b> 97900	)	Re	Red Hills; Upper Bone Spring Shale					
<sup>4</sup> Property Code				<sup>5</sup> Property N	ame		<sup>6</sup> Well Number			
314278		HAWK 35 FED							#1H	
<sup>7</sup> OGRID No.		· · · · ·	<sup>8</sup> Operator Name						<sup>9</sup> Elevation	
7377		•	EOG RESOURCES, INC.						3508'	
					<sup>10</sup> Surface Lo	cation				
UL or lot no.	Section	Township	Range	Lot Idn	Feet from the	North/South line	Feet from the	East/Wes	t line County	
D	35	24-S	33-E	-	500'	NORTH	656'	WEST	LEA	
UL or lot no.	Section	Township	Range	Lot Idn	Feet from the	North/South line	Feet from the	East/Wes	t line County	
D	26	24-S	33-E	-	230'	NORTH	380'	WEST	LEA	
<sup>12</sup> Dedicated Acres	<sup>13</sup> Joint or	Infill <sup>14</sup> Co	nsolidation Code	<sup>15</sup> Orde	r No.					

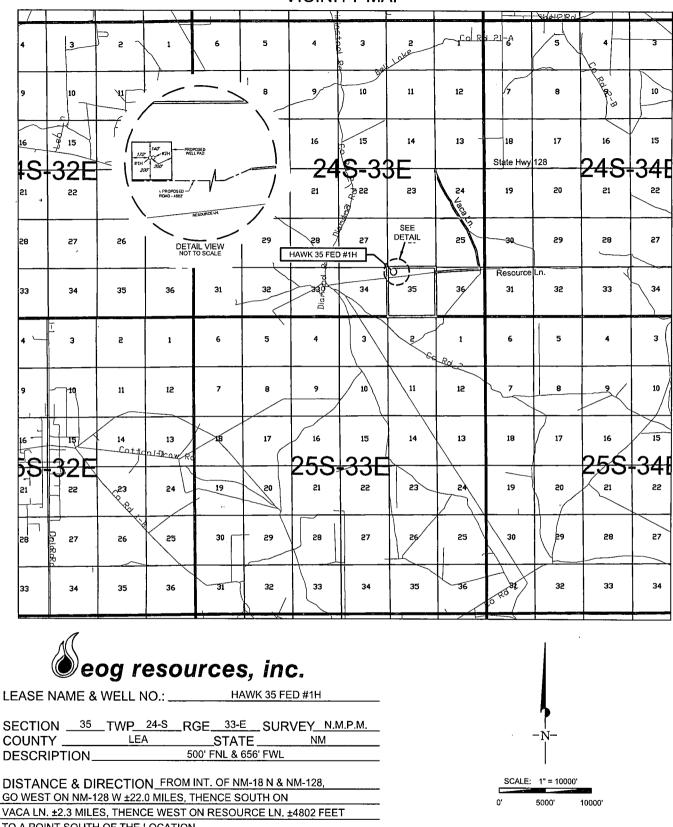
No allowable will be assigned to this completion until all interests have been consolidated or a non-standard unit has been approved by the division.

160

230 380 380 LOWER MOST PERF. NEW MEXICO EAST NAD 1927	434 вн.L 4330 844 вн.L 330 844 вн.L 330 844 вн.L 844 вн.L	#6H.  #7H   В.H.L.   В.H.L.  В.H.L.  В.H.L.   LOCATION В   А   В.H.L.   DEAST	25	<sup>17</sup> OPERATOR CERTIFICATION I hereby certify that the information contained herein is true and complete to the best of my knowledge and belief, and that this organization either owns a working interest or unleased mineral interest in the land including the proposed bottom hole location or has a right to drill this well at this location pursuant to a contract with an owner of such a mineral or
X=742337 Y=435478 LAT:: N 32.1948189 LONG:: W 103.5499385 330'	X=7423 Y=4355 LAT.: N 32.19 LONG: W 103 X = 1 X	36 78         950938		working interest, or to a voluntary pooling agreement or a compulsory pooling order herelofore entered by the division.
UPPER MOST PERF. NEW MEXICO EAST NAD 1927 X=742364 Y=430562 LAT.: N 32.1813667 LONG: W 103.5499555	- PROJECTAREA			Signature Date Stan Wagner Printed Norne
27 AZ = 332.83°	500' 45H	x C 26	25 36	E-mail Address
676.3	656' #3HL S.HL S.HL S.HL S.HL S.HL S.HL S.HL	H #7H S.HL BH #7H S.HL S.HL S.HL S.HL S.HL		I hereby certify that the well location shown on this plat was plotted from field notes of actual surveys made by me or under my supervision, and that the same is true to the best of my belief.
	NEW MEXICO EAST NAD 1927 X=742645 Y=430034 LAT.: N 32.1798481 LONG.: W 103.5490689			Date of Survey Signature and Sar of Rockeldonad Surveyord 18329
				HI 10329 S
34	35	35	36	Certificate Number

## FEB 0 3 2015

EXHIBIT 2



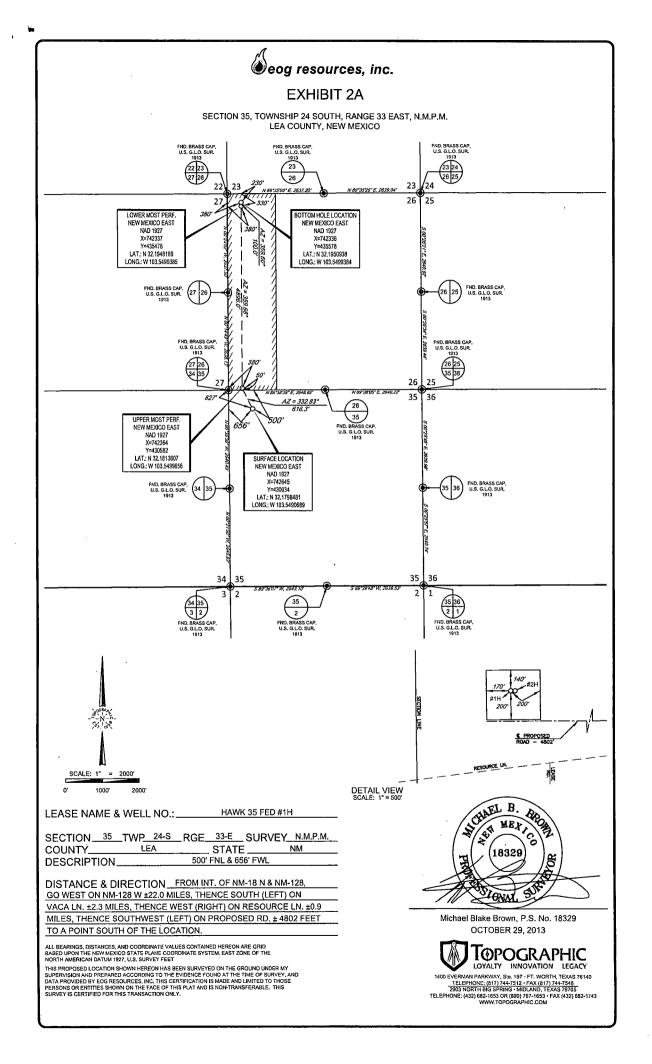
TO A POINT SOUTH OF THE LOCATION.

THIS PROPOSED LOCATION SHOWN HEREON HAS BEEN SURVEYED ON THE GROUND UNDER MY SUPERVISION AND PREPARED ACCORDING TO THE EVIDENCE FOUND AT THE TIME OF SURVEY, AND DATA PROVIDED BY EOG RESOURCES, INC. THIS CERTIFICATION IS MADE AND LIMITED TO THOSE PERSONS OR ENTITIES SHOWN ON THE FACE OF THIS PLAT AND IS NON-TRANSFERABLE. THIS SURVEY IS CERTIFIED FOR THIS TRANSACTION ONLY.

ALL BEARINGS, DISTANCES, AND COORDINATE VALUES CONTAINED HEREON ARE GRID BASED UPON THE NEW MEXICO STATE PLANE COORDINATE SYSTEM, EAST ZONE OF THE NORTH AMERICAN DATUM 1927, U.S. SURVEY FEET. TELEPHONE: (432) 682-1653 OR (800) 767-1653 · FAX (432) 682-1743 WWW.TOPOGRAPHIC.COM

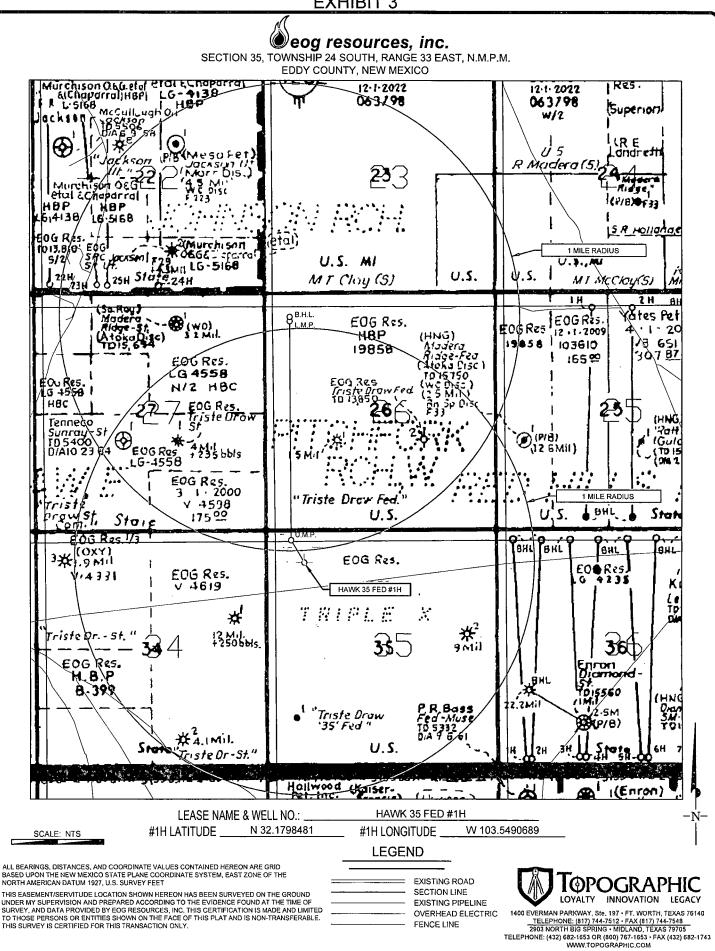
**IOPOGRAPHIC** 

LOYALTY INNOVATION LEGACY 1400 EVERMAN PARKWAY, Ste. 197 • FT. WORTH, TEXAS 76140 TELEPHONE: (817) 744-7512 • FAX (817) 744-7548 2903 NORTH BIG SPRING • MIDLAND, TEXAS 79705

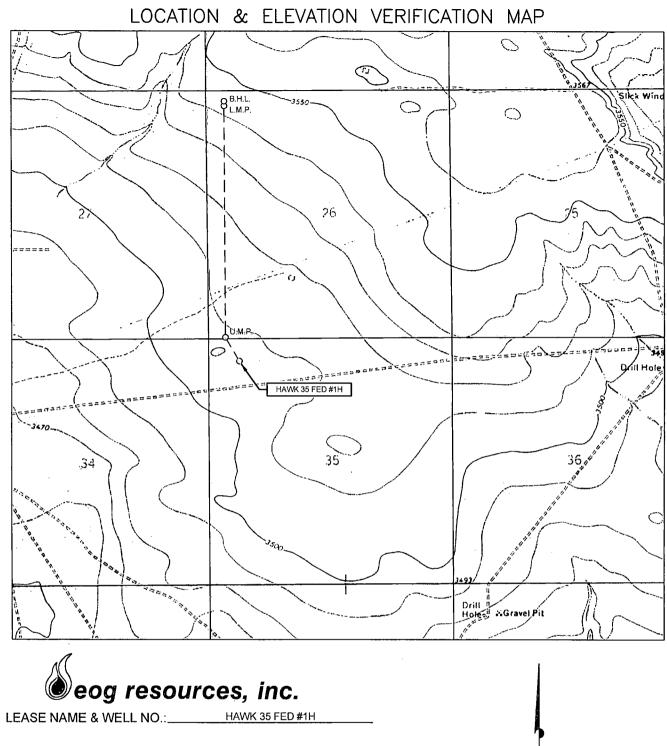


## **EXHIBIT 3**

÷, .



Y.ISURVEYIEOG\_MIDLANDIHAWK\_35IFINAL\_PRODUCTSILO\_HAWK35FED\_1H\_REV4.DWG\_1/30/2014 12:19:33 PM



SECTION_35	TWP	24-S	_RGE_	33-E	_SURVEY_	N.M.P.M.
COUNTY	LEA	STA	ATE	NM	ELEVATIO	ON 3508'
DESCRIPTIO	500' FNL & 656' FWL					

LATITUDE <u>N 32.1798481</u> LONGITUDE <u>W 103.5490689</u>

THIS PROPOSED LOCATION SHOWN HEREON HAS BEEN SURVEYED ON THE GROUND UNDER MY SUPERVISION AND PREPARED ACCORDING TO THE EVIDENCE FOUND AT THE TIME OF SURVEY, AND DATA PROVIDED BY EOG RESOURCES, INC. THIS CERTIFICATION IS MADE AND LIMITED TO THOSE PERSONS OR ENTITIES SHOWN ON THE FACE OF THIS PLAT AND IS NON-TRANSFERABLE. THIS SURVEY IS CERTIFIED FOR THIS TRANSACTION ONLY.

ALL BEARINGS, DISTANCES, AND COORDINATE VALUES CONTAINED HEREON ARE GRID BASED UPON THE NEW MEXICO STATE PLANE COORDINATE SYSTEM, EAST ZONE OF THE NORTH AMERICAN DATUM 1927, U.S. SURVEY FEET.

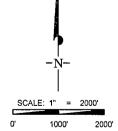
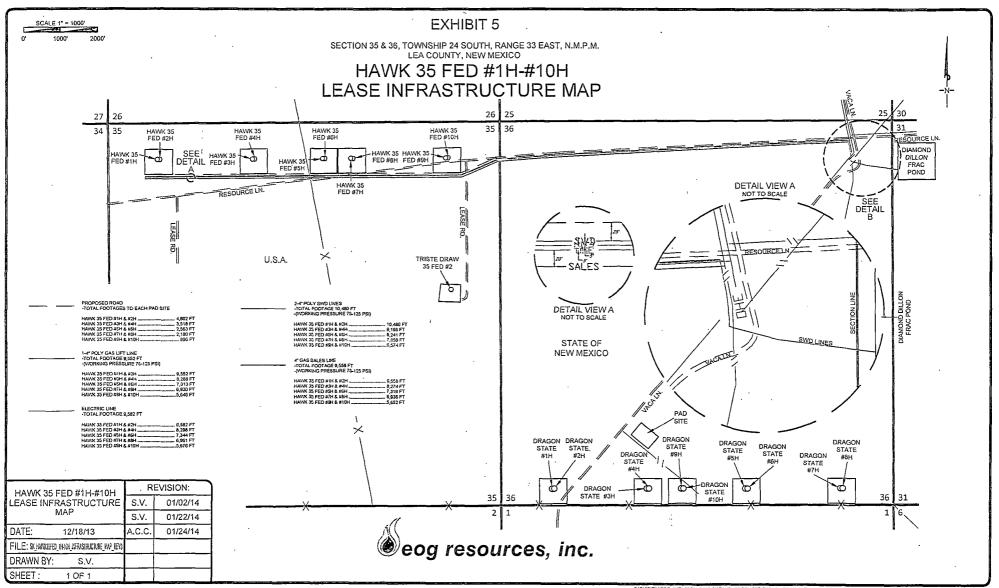


Image: Non-State
Image: Non-State<



SISURVEYEOG\_MIDLANDWAWK\_SSIFINAL\_PRODUCTSISKETCHSK\_HAWK3SFED\_1H-10H\_INFRASTRUCTURE\_MAP\_REVIJOWG\_124/2014 22000 PM common

.

.