1625 N. French Dr., Hobbs, NM 88240 Phone: (575) 393-6161 Fax: (575) 393-0720 District II 811 S. First St., Artesia, NM 88210 Phone: (575) 748-1283 Fax: (575) 748-9720 District III 1000 Rio Brazos Road, Aztec, NM 87410 Phone: (505) 334-6178 Fax: (505) 334-6170 District IV 1220 S. St. Francis Dr., Sante Fe, NM 87505 Phone: (505) 476-3460 Fax: (505) 476-3462

State of New Mexico Energy, Minerals & Natural Resources HOBBSOCO

Revised August 1, 2011

FORM C-102

District Office

Submit one copy to appropriate

Department OIL CONSERVATION DIVISION FEB 0 2 2019

1220 South St. Francis Dr. Sante Fe, NM 87505

RECEIVED

AMENDED REPORT

WELL LOCATION AND ACREAGE DEDICATION PLAT 1API Number 30-025- 424D 97900 Red Hills: Upper Bone Spring Shale Property Code Well Number 31417 HAWK 26 FED #8H Operator Name OGRID No. ⁹Elevation EOG RESOURCES. INC. 3528 7377 ¹⁰Surface Location UL or lot no. East/West line Section Township Range Lot Idn Feet from the North/South line Feet from the County 500' 0 26 24-S 33-E SOUTH 1679 EAST LEA UL or lot no. Section Township North/South line East/West line Range Lot Idn Feet from the Feet from the 35 24-S 33-E 230' SOUTH 1394 O **EAST** LEA ¹²Dedicated Acres ³Joint or Infill ⁴Consolidation Code 160

No allowable will be assigned to this completion until all interests have been consolidated or a non-standard unit has been approved by the division.

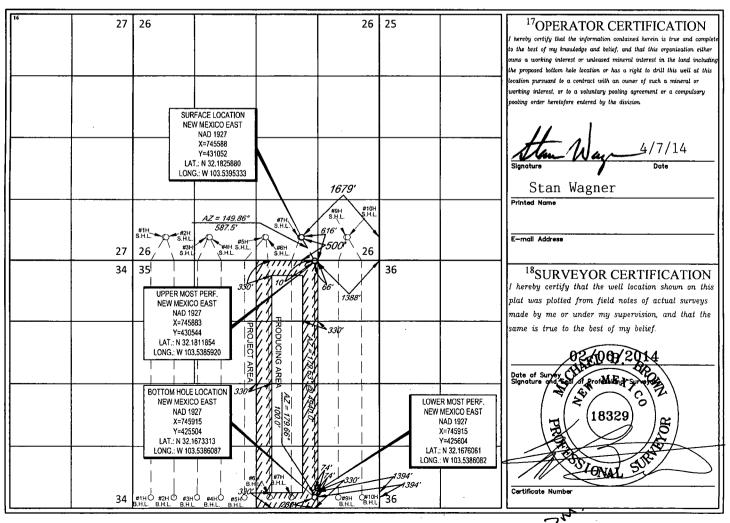
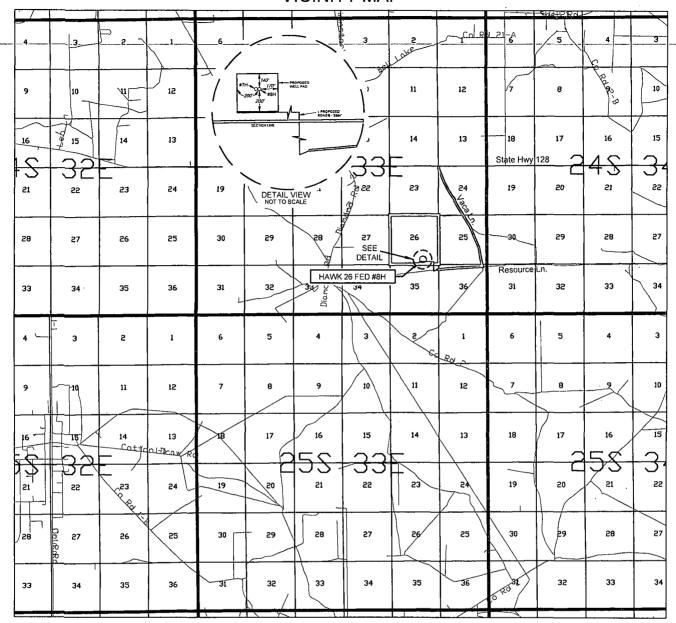


EXHIBIT 2 VICINITY MAP

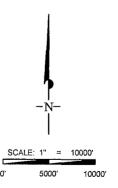


eog resources, Inc.

LEASE NAME & WELL NO.:	HAWK	HAWK 26 FED #8H			
SECTION <u>26</u> TWP <u>24-S</u> COUNTY <u>LEA</u>	RGE <u>33-E</u> STATE _	SURVEY _	N.M.P.M.		
DESCRIPTION	500' FSL & 1679' FEL				
DISTANCE & DIRECTION FROM INT. OF NM-18 N & NM-128, GO WEST ON NM-128 W ±22.0 MILES, THENCE SOUTH ON VACA LN. ±2.3 MILES,					
THENCE WEST ON RESOURCE LN. ±0.9 MILES, THENCE SOUTH ON					
PROPOSED ROAD ±515 FEET, THENCE NORTH ON PROPOSED ROAD					
±995 FEET, THENCE WEST ON PROPOSED ROAD ±1374 FEET,					
TO A POINT ±270 FEET SOUTH OF THE LOCATION.					

THIS PROPOSED LOCATION SHOWN HEREON HAS BEEN SURVEYED ON THE GROUND UNDER MY SUPERVISION AND PREPARED ACCORDING TO THE EVIDENCE FOUND AT THE TIME OF SURVEY, AND DATA PROVIDED BY EOG RESOURCES, INC. THIS CERTIFICATION IS MADE AND LIMITED TO THOSE PERSONS OR ENTITIES SHOWN ON THE FACE OF THIS PLAT AND IS NON-TRANSFERABLE. THIS SURVEY IS CERTIFIED FOR THIS TRANSACTION ONLY.

ALL BEARINGS, DISTANCES, AND COORDINATE VALUES CONTAINED HEREON ARE GRID BASED UPON THE NEW MEXICO STATE PLANE COORDINATE SYSTEM, EAST ZONE OF THE NORTH AMERICAN DATUM 1927, U.S. SURVEY FEET.





1400 EVERMAN PARKWAY, Ste. 197 • FT. WORTH, TEXAS 76140

TELEPHONE: (817) 744-7512 • FAX (817) 744-7548

2903 NORTH BIG SPRING • MIDLAND, TEXAS 79705

TELEPHONE: (432) 682-1653 OR (800) 767-1653 • FAX (432) 682-1743

WWW.TOPOGRAPHIC.COM

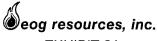
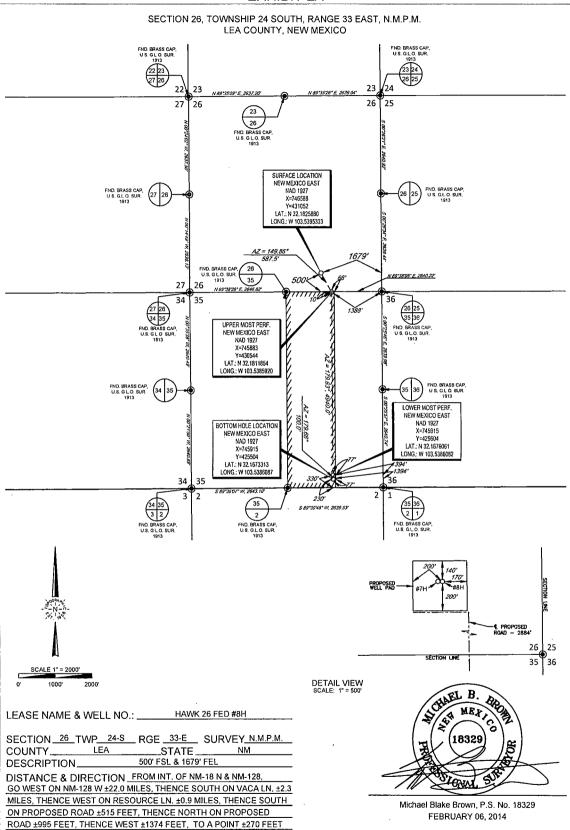


EXHIBIT 2A



SOUTH OF THE LOCATION.

ALL BEARINGS, DISTANCES, AND COORDINATE VALUES CONTAINED HEREON ARE GRID BASED UPON THE NEW MEXICO STATE PLANE COORDINATE SYSTEM, EAST ZONE OF THE NORTH AMERICAN DATUM 1927, U.S. SURVEY FEET

THIS PROPOSED LOCATION SHOW HERCON HAS BEEN SURVEYED ON THE GROUND UNDER MY SUPERVISION AND PRESENT SHOWN HERCON HAS BEEN SURVEYED ON THE GROUND UNDER MY SUPERVISION AND PRESENT SHOWN OF TO THE EVIDENCE FOUND AT THE TIME OF SURVEY, AND DATA PROVIDED BY EOO RESOURCES, INC. THIS CERTIFICATION IS MADE AND LIMITED TO THOSE PERSONS OR ENTITIES SHOWN ON THE FACE OF THIS PLAT AND IS NON-TRANSFERABLE. THIS SURVEY IS CERTIFIED FOR THIS TRANSACTION ONLY.



1400 EVERMAN PARKWAY, Ste. 197 • FT. WORTH, TEXAS 76140

TELEPHONE: (817) 744-7512 • FAX (817) 744-7548

2903 NORTH BIG SPRING • MIDLAND, TEXAS 79705

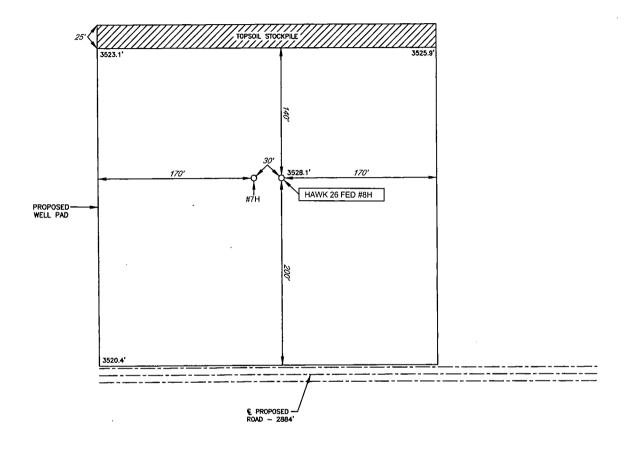
TELEPHONE: (432) 682-1653 OR (809) 767-1653 • FAX (432) 682-1743

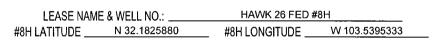
WWW.TOPOGRAPHIC.COM

SECTION.26, TOWNSHIP.24.SOUTH, RANGE.33.EAST, N.M.P.M

LEA COUNTY, NEW MEXICO

DETAIL VIEW SCALE: 1" = 100'



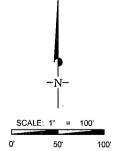


LEGEND

= = = EXISTING ROAD

SECTION LINE

EXISTING PIPELINE



ALL BEARINGS, DISTANCES, AND COORDINATE VALUES CONTAINED HEREON ARE GRID BASED UPON THE NEW MEXICO STATE PLANE COORDINATE SYSTEM, EAST ZONE OF THE NORTH AMERICAN DATUM 1927, U.S. SURVEY FEET

THIS PROPOSED PAD SITE LOCATION SHOWN HEREON HAS BEEN SURVEYED ON THE GROUND UNDER MY SUPERVISION AND PREPARED ACCORDING TO THE EVIDENCE FOUND AT THE TIME OF SURVEY, AND DATA PROVIDED BY EOG RESOURCES, INC. THIS CERTIFICATION IS MADE AND LIMITED TO THOSE PERSONS OR ENTITIES SHOWN ON THE FACE OF THIS PLAT AND IS NON-TRANSFERABLE. THIS SURVEY IS CERTIFIED FOR THIS TRANSACTION ONLY.



1400 EVERMAN PARKWAY, Ste. 197 - FT. WORTH, TEXAS 76140

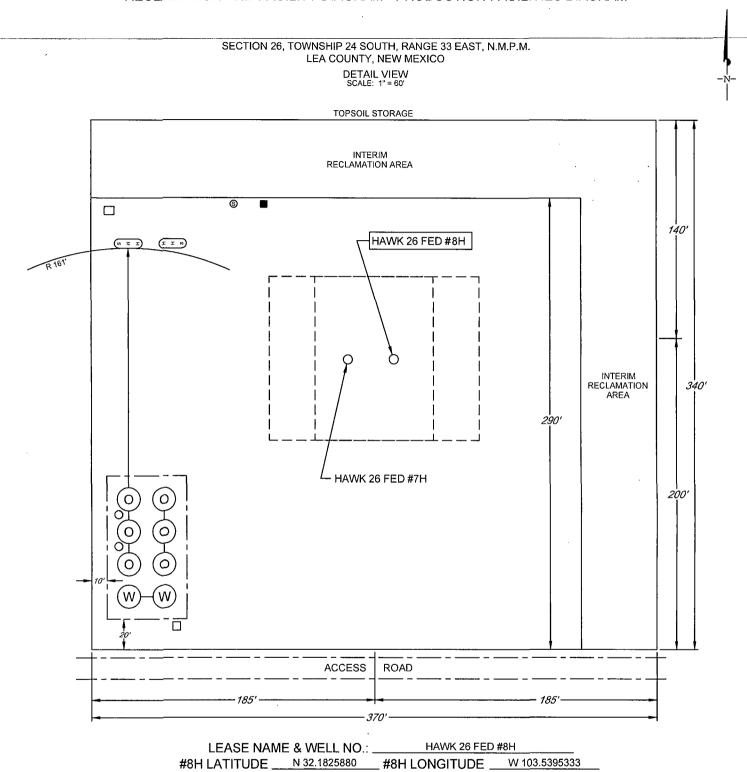
TELEPHONE: (817) 744-7512 - FAX (817) 744-7548

2803 NORTH BIG SPRING - MIDLAND, TEXAS 78705

TELEPHONE: (432) 682-1853 OR (800) 767-1653 - FAX (432) 682-1743

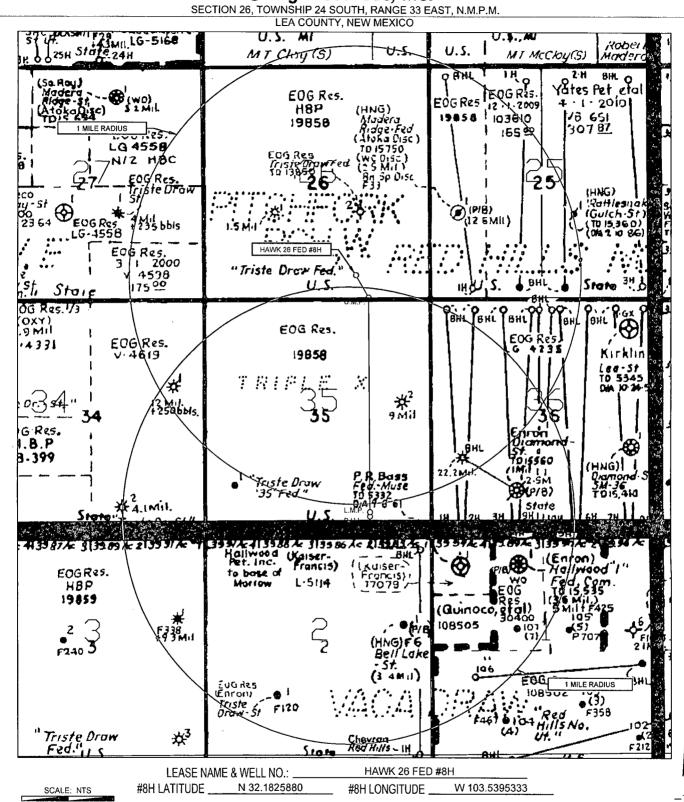
WWW.TOPOGRAPHIC.COM

EXHIBIT 2CRECLAMATION AND FACILITY DIAGRAM - PRODUCTION FACILITIES DIAGRAM



LEGEND						
0	500 BBL OIL TANK	©	FLARE SEPARATOR			
\otimes	500 BBL WATER TANK		VRU			
H 36 x 15 HEATER/ SEPARATOR	0	48 X 25 VRT				
		FP FLARE				
			OP FLARE			

eog resources, inc.



ALL BEARINGS, DISTANCES, AND COORDINATE VALUES CONTAINED HEREON ARE GRID BASED UPON THE NEW MEXICO STATE PLANE COORDINATE SYSTEM, EAST ZONE OF THE NORTH AMERICAN DATUM 1927, U.S. SURVEY FEET

THIS EASEMENT/SERVITUDE LOCATION SHOWN HEREON HAS BEEN SURVEYED ON THE GROUND UNDER MY SUPERVISION AND PREPARED ACCORDING TO THE EVIDENCE FOUND AT THE TIME OF SURVEY, AND DATA PROVIDED BY EOG RESOURCES, INC. THIS CERTIFICATION IS MADE AND LIMITED TO THOSE PERSONS OR ENTITIES SHOWN ON THE FACE OF THIS PLAT AND IS NON-TRANSFERABLE. THIS SURVEY IS CERTIFIED FOR THIS TRANSACTION ONLY.

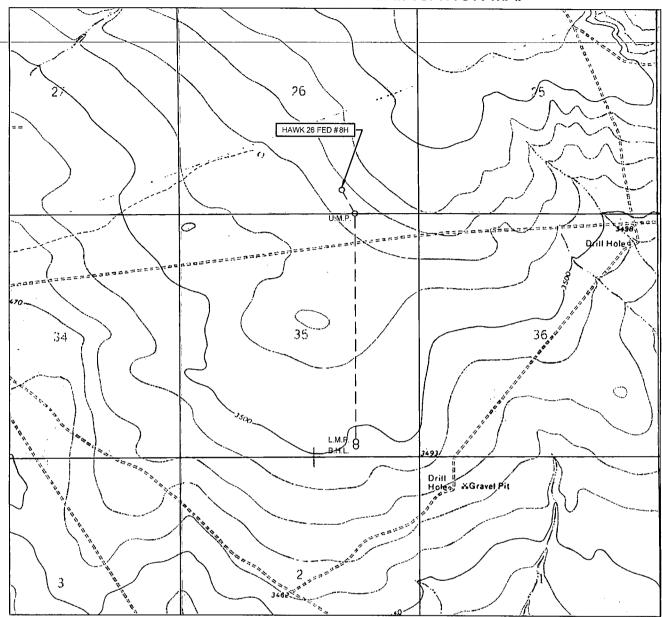
LEGEND

EXISTING ROAD SECTION LINE EXISTING PIPELINE OVERHEAD FLECTRIC FENCE LINE

TOPOGRAPHIC LOYALTY INNOVATION LEGACY

1400 EVERMAN PARKWAY, Ste. 197 • FT, WORTH, TEXAS 76140 IC TELEPHONE: (817) 744-7512 - FAX (817) 744-7548 (818) TELEPHONE: (817) 744-7512 - FAX (817) 744-7548 (818) TELEPHONE: (432) 682-1653 OR (800) 767-1653 - FAX (432) 682-1743 WWW.TOPOGRAPHIC.COM

LOCATION & ELEVATION VERIFICATION MAP





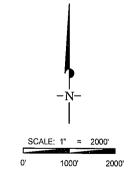
SECTION <u>26</u> TWP <u>24-S</u> RGE <u>33-E</u> SURVEY <u>N.M.P.M.</u>

 SECTION
 26
 TWP
 24-S
 RGE
 33-E
 SURVEY
 N.M.P.M.

 COUNTY
 LEA
 STATE
 NM
 ELEVATION
 3528'

 DESCRIPTION
 500' FSL & 1679' FEL

LATITUDE N 32.1825880 LONGITUDE W 103.5395333



THIS PROPOSED LOCATION SHOWN HEREON HAS BEEN SURVEYED ON THE GROUND UNDER MY SUPERVISION AND PREPARED ACCORDING TO THE EVIDENCE FOUND AT THE TIME OF SURVEY, AND DATA PROVIDED BY EOG RESOURCES, INC. THIS CERTIFICATION IS MADE AND LIMITED TO THOSE PERSONS OR ENTITIES SHOWN ON THE FACE OF THIS PLAT AND IS NON-TRANSFERABLE. THIS SURVEY IS CERTIFIED FOR THIS TRANSACTION ONLY.

ALL BEARINGS, DISTANCES, AND COORDINATE VALUES CONTAINED HEREON ARE GRID BASED UPON THE NEW MEXICO STATE PLANE COORDINATE SYSTEM, EAST ZONE OF THE NORTH AMERICAN DATUM 1927, U.S. SURVEY FEET.



1400 EVERMAN PARKWAY, Ste. 197 • FT. WORTH, TEXAS 76140

TELEPHONE: (817) 744-7512 • FAX (817) 744-7548

2903 NORTH BIG SPRING • MIDLAND, TEXAS 79705

TELEPHONE: (432) 682-1653 OR (800) 767-1653 • FAX (432) 682-1743

WWW.TOPOGRAPHIC.COM

EXHIBIT 5 SCALE 1" = 1000' SECTION 26 & 35, TOWNSHIP 24 SOUTH, RANGE 33 EAST, N.M.P.M. LEA COUNTY, NEW MEXICO HAWK 26 FED #1H-#10H LEASE INFRASTRUCTURE MAP 2-TRACK RD. 23 24 22 27 26 26 PROPOSED ROAD -TOTAL FOOTAGES TO EACH PAD SITE ELECTRIC LINE -TOTAL FOOTAGE 10,424 FT U.S.A. HAWK 26 HAWK 26 HAWK 26 FED #7H FED #8H FED #9H FED #10H SEE DETAIL B SEE DETAIL 8 26 27 35 36 HAWK 35 FED #2H HAWK 35 FED #6H HAWK 35 FED #10H 35 HAWK 35 FED #4H HAWK 35 FED #1H HAWK 35 HAWK 35 FED #8H FED #9H HAWK 35 FED #5H HAWK 35 FED #7H RESOURCE LN. LEASE RD. 젦 U.S.A. DETAIL VIEW A DETAIL VIEW B REVISION:

eog resources, inc.

35 | 36