

DISTRICT I 1625 N. French Dr., Hobbs, NM 88240 Phone: (575) 393-6161 Fax: (575) 393-0720 Prione: (373) 393-6161 Fax: (372) 393-6120 DISTRICT II 811 S. First St., Artesia, NM 88210 Phone: (375) 748-1283 Fax: (575) 748-9720 DISTRICT III 1000 Rio Brazos Rd., Aztec, NM 87410 Phone: (505) 334-6178 Fax: (505) 334-6170 DISTRICT IV 1220 S. SL Francis Dr., Santa Fe, NM 87505 Phone: (505) 476-3460 Fax; (505) 476-3462

4

State of New Mexico Energy, Minerals & Natural Resources Department OIL CONSERVATION DIVISION 1220 South St. Francis Dr. Santa Fe, New Mexico 87505

FEB 1 2 2015

Form C-102 Revised August 1, 2011

Submit one copy to appropriate District Office

□ AMENDED REPORT

WELL LOCATION AND ACREAGE DEDICATION PLAT

API Number			Pool Code			Pool Name					
30-025-42437		97900			RED HILLS UPPER BONE SPRING SHALE						
Property Code				Property Name		Well Number					
314191		SA		#1H							
OGRID No.				Elevation							
14744			MEWBOURNE OIL COMPANY						3308'		
Surface Location											
UL or lot no.	Section	Township	Range	Lot Idn	Feet from the	North/South line	Feet from the	East/West line	County		
С	9	26S	33E		305	NORTH	2355	WEST	LEA		
			Bott	om Hole L	ocation If Diff	ferent From Surfac	e	• • • • •			
UL or lot no.	Section	Township	Range	Lot Idn	Feet from the	North/South line	Feet from the	East/West line	County		
N	9	26S	33E		330	SOUTH	2150	WEST	LEA		
Dedicated Acres	Joint or	Infill	Consolidated Co	ie Order	No.		•	•	•		
160											


No allowable will be assigned to this completion until all interests have been consolidated or a non-standard unit has been approved by the division.

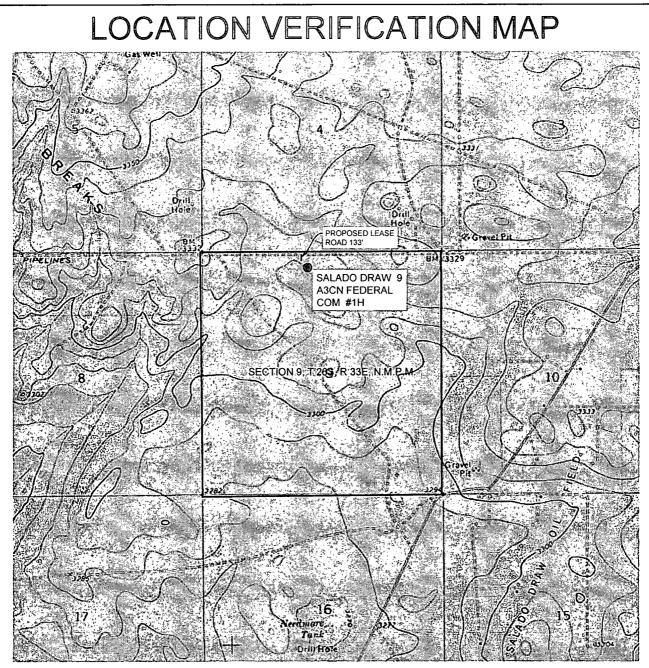
				OPERATOR CERTIFICATION
NW COR SEC 9 NMSP-E (NAD 27) N= 388234.6	55'		A3CN NMSP-E (NAD N≈ 38820	C ⁹ J hereby certify that the information contained herein is true and complete to the best of my knowledge and belief, and that this organization either ours a working interest or unleased mineral interest in the land including the proposed bottom hole location or has a right to dril this well at this location pursuant to a
E- 731724.2		LÁT.= 32°03'51.98"N LÓNG.= 103°34'41.4 NMSP-E (NAD 27) N (Y) = 387941.3'		contract with an owner of such a mineral or working interest, or to voluntary pooling agreement or a compulsory pooling order heretofore entered by the division.
		LAT.= 32,064313237 LONG.= 103.577700	998°W	Signature 5-21-74 Bradley Bishop Print Name
SW COR SEC 9 NMSP-E (NAD 27) TN= 385595.3 E= 731743.1			E1/4 COR SE NMSP-E (NAD N= 38562	 SURVEYORS CERTIFICATION I bereby certify that the well location shown on this
		PRODUC	CING AREA	plat was plotted from field notes of actual surveys made by me or under my supervision, and that the same is true and correct to the best of my belief. MAY 13, 2014 Date of Survey
	1			Signature and Seal of Protectional Streeton Office MEX CONTRACTOR NOT THE STREET OF TO
SW COR SEC 9 <u>NMSP-E (NAD 27)</u> 2 / 30 ' N= 382958.2 E= 731762.6	514. 330'	S1/4 COR SEC 9 JMSP- 5 (NAØ 27) N= 382568.7 E= 734405.7	NMSP-E (NAD N= 38298	29 27) Job No. WTC49888
	NW COR SEC 9 NMSP-E (NAD 27) N= 388234.6 E= 731724.2 SW COR SEC 9 NMSP-E (NAD 27) TN= 385595.3 E= 731743.1 SW COR SEC 9 NMSP-E (NAD 27) Z 150 '	2355' NW COR SEC 9 NMSP-E (NAD 27) NMSP-E (NAD 27) SW COR SEC 9 NMSP-E (NAD 27) NMSP-E (NAD 27) SW COR SEC 9 NMSP-E (NAD 27) NMSP-E (NAD 27) SW COR SEC 9 NMSP-E (NAD 27) SW COR SEC 9 SW	SW COR SEC 9 NMSP-E (NAD 27) N= 388234.6 E= 731724.2 SW COR SEC 9 NMSP-E (NAD 27) N= 385595.3 E= 731743.1 SW COR SEC 9 NMSP-E (NAD 27) N= 385595.2 SW COR SEC 9 NMSP-E (NAD 27) N= 385595.2 SW COR SEC 9 NMSP-E (NAD 27) NMSP-E (NAD	2355 SLADO DRAW 9 A3CN FEDERAL COM #1H SHL NMSPE (NAD 27) N= 38923.6 E = 731724.2 N= 38926 E = 73700 NMSPE (NAD 27) N= 38923.6 E = 731724.2 N (Y) = 387998.6' E (X) = 775268.3' L/T = 32:0351.98"N L/NG = 103:34'1.41"W NMSPE (NAD 27) N (Y) = 387941.3' E X) = 734061.3' L/AT = 32:064313237"N L/ONG = 103.577700998"W E144 COR SEC NMSPE (NAD 27) N = 38595 E = 731743.1 SW COR SEC 9 NMSPE (NAD 27) N = 38595.3 E144 COR SEC 9 NMSPE (NAD 27) N = 38595.3 SI/4 COR SEC 9 NMSPE (NAD 27) N = 38595.7

. .

FEB 1 3 2015'

7





1000 2000 4000 GRAPHIC SCALE 1" = 2000'

SECTION 9, T 26S, R 33E, N.M.P.M.

COUNTY: LEA STATE: NM

DESCRIPTION: 305' FNL & 2355' FWL

OPERATOR: MEWBOURNE OIL COMPANY

WELL NAME: SALADO DRAW 9 A3CN FEDERAL COM #1H



W CHARLES S

WTC, INC. 405 S.W. 1st. STREET ANDREWS, TEXAS 79714 (432) 523-2181

DRIVING DIRECTIONS:


FROM THE INTERSECTION OF US HWY 285 AND FARM RD 652 (ORLA, XT.), HEAD NORTHEAST ON FARM RD 652 17.0 MILES ENTERING NEW MEXICO. CONTINUE ON FARM RD 652/J-1 RD NEW MEXICO FOR 5.23 MILES TO LEASE ROAD TO THE RIGHT. GO EAST 5.6 MILES ON LEASE ROAD TO LOCATION 200 FEET TO THE RIGHT (SOUTH).



MEWBOURNE OIL COMPANY

JOB No.: WTC49888

.



GRAPHIC SCALE 1" = 2000'

SECTION 9, T 26S, R 33E, N.M.P.M.

COUNTY: <u>LEA</u> STATE: <u>NM</u>

DESCRIPTION: 305' FNL & 2355' FWL

OPERATOR: MEWBOURNE OIL COMPANY

WELL NAME: SALADO DRAW 9 A3CN FEDERAL COM #1H





WTC, INC. 405 S.W. 1st. STREET ANDREWS, TEXAS 79714 (432) 523-2181

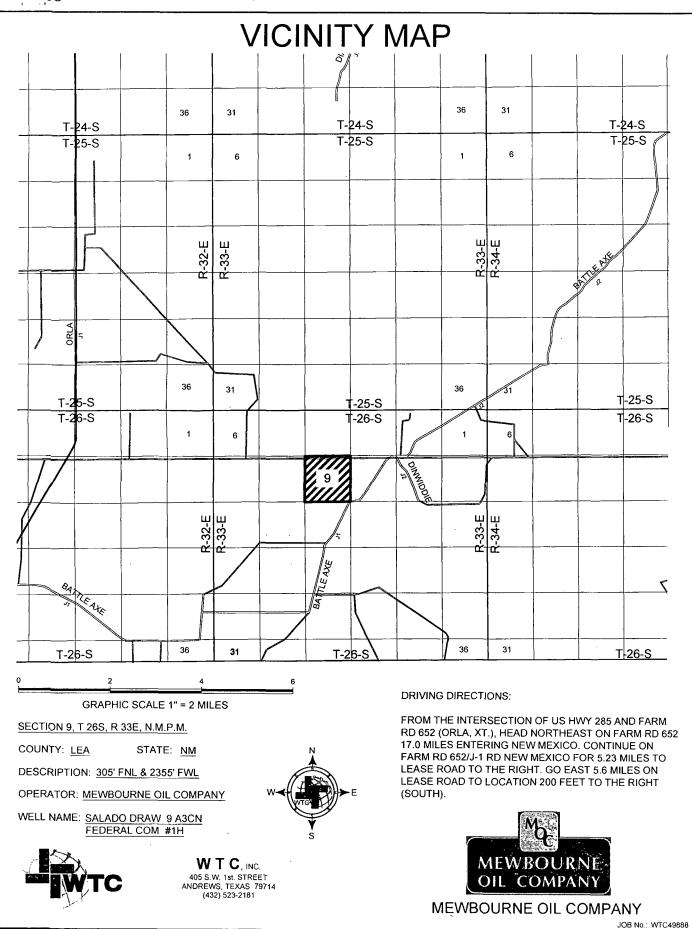
DRIVING DIRECTIONS:

FROM THE INTERSECTION OF US HWY 285 AND FARM RD 652 (ORLA, XT.), HEAD NORTHEAST ON FARM RD 652 17.0 MILES ENTERING NEW MEXICO. CONTINUE ON FARM RD 652/J-1 RD NEW MEXICO FOR 5.23 MILES TO LEASE ROAD TO THE RIGHT. GO EAST 5.6 MILES ON LEASE ROAD TO LOCATION 200 FEET TO THE RIGHT (SOUTH).

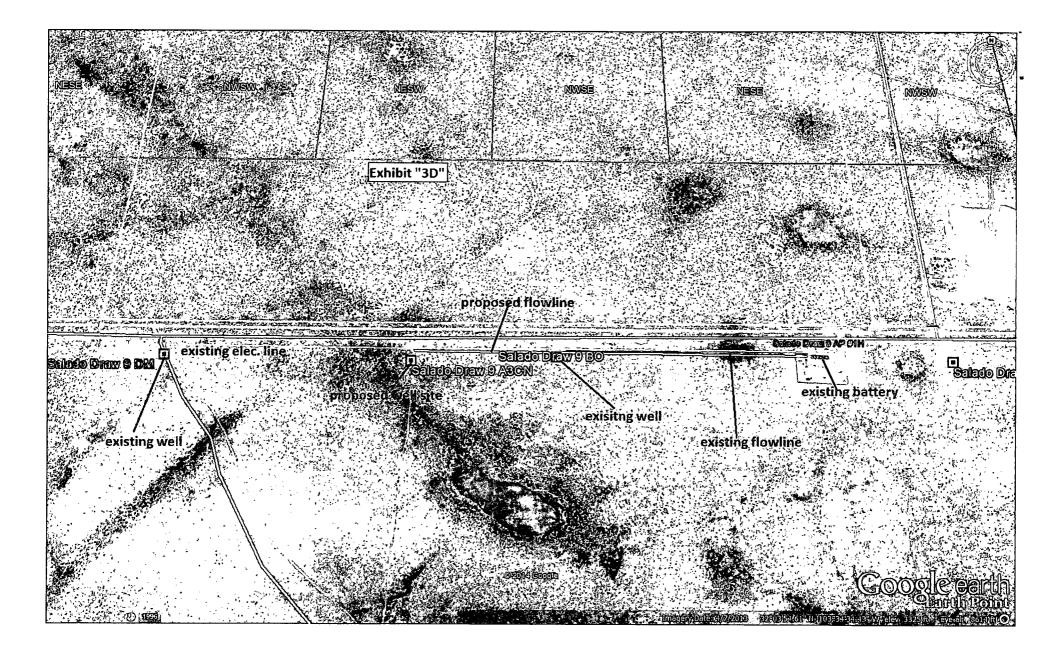


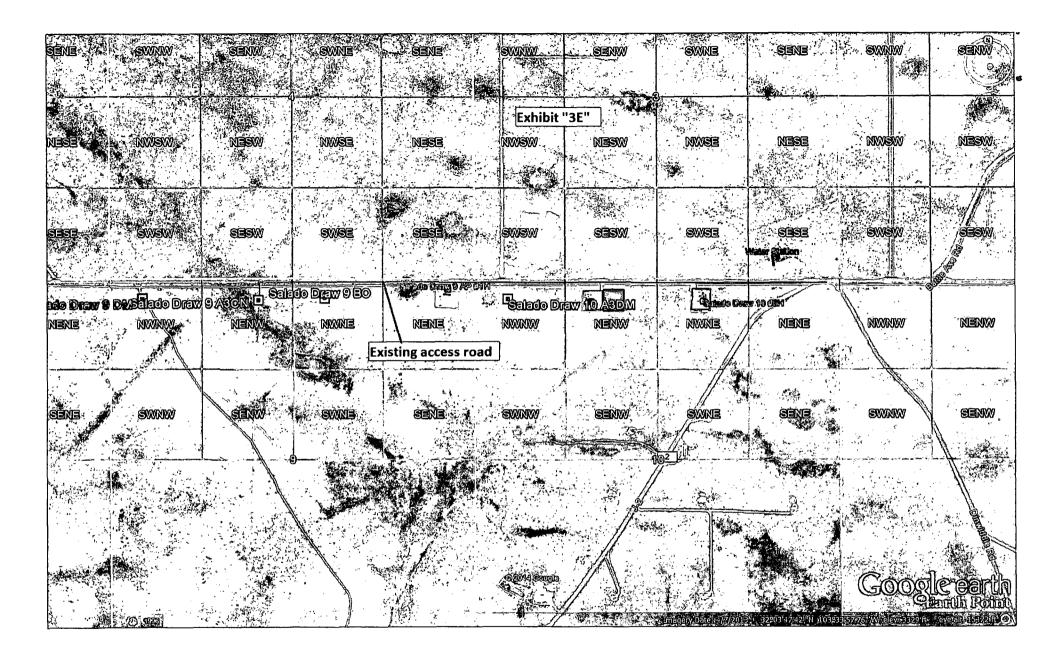
MEWBOURNE OIL COMPANY JOB No.: WTC49888

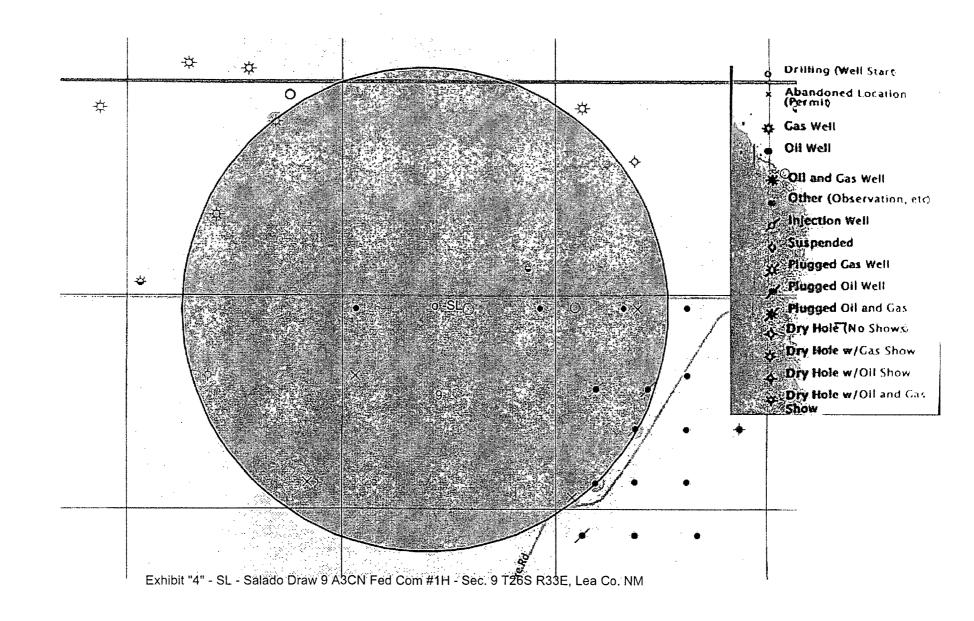
.



, _____3C










Exhibit "4A" - BHL - Salado Draw 9 A3CN Fed Com #1H - Sec. 9 T26S R33E, Lea Co. NM