DISTRICT I 1625 N. French Dr., Hobbs, NM 88240 Phone: (575) 393-6161 Fax: (575) 393-0720 DISTRICT II 811 S. First St., Artesia, NM 88210 Phone: (575) 748-1283 Fax: (575) 748-9720 DISTRICT III 1000 Rio Brazos Road, Aztec, NM 87410 Phone: (505) 334-6178 Fax: (505) 334-6170

DISTRICT IV 1220 S. St. Francis Dr., Santa Fe, NM 87505 Phone: (505) 476-3460 Fax: (505) 476-3462

Energy, Minerals & Natural Resources Department

OIL CONSERVATION DIVISION

1220 South St. Francis Dr. Santa Fe, New Mexico 87505 MAY 1 2 2015

Form C-102 Revised August 1, 2011 Submit one copy to appropriate District Office

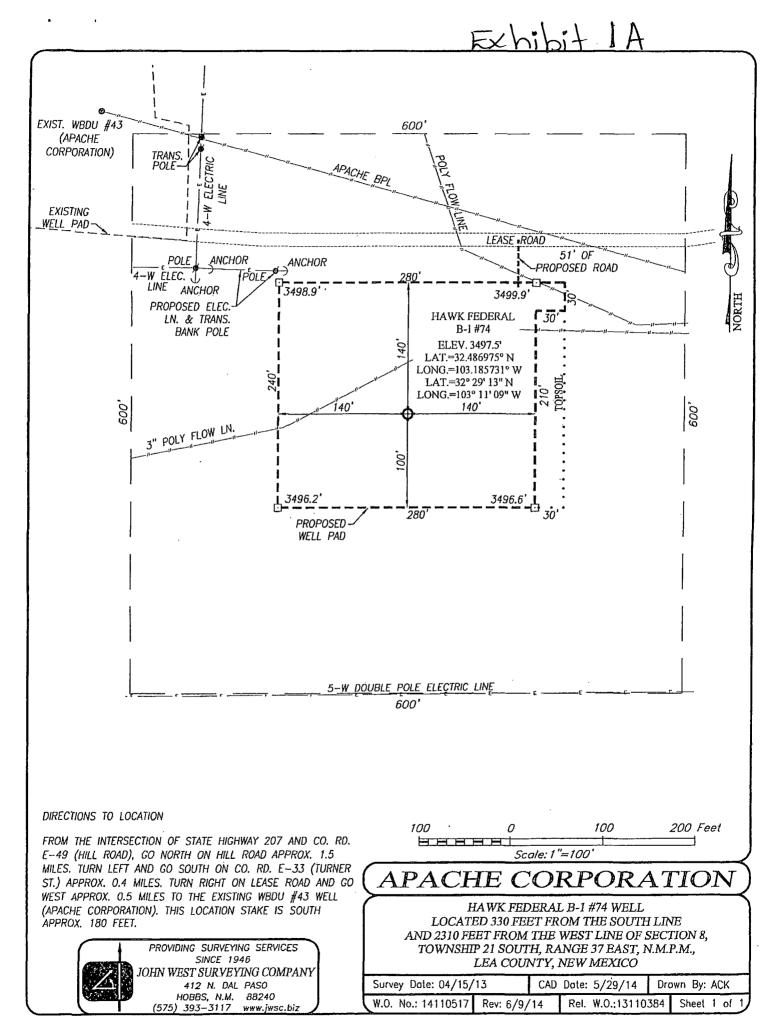
DAMENDED REPORT

WELL LOCATION AND ACREAGE DEDICATION PLAT

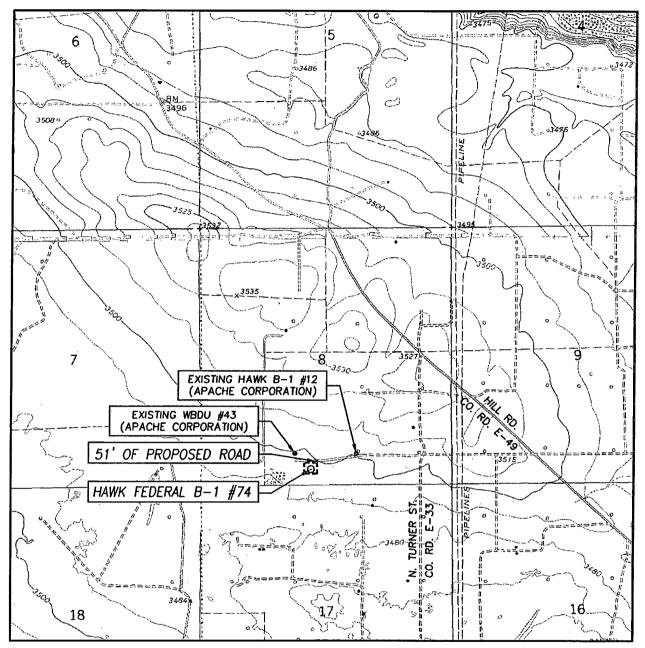
		ייוניד אא		LIJON	IND ACIUL	AGE DEDICA	ATIONTLEA	. J.			
A		Pool Code									
30-025- 42555 Property Code			6	62700 Wantz; ABD							
Property Code			Property Name							Well Number	
34427			HAWK FEDERAL B-1							74	
	OGRID No.		Operator Name							Elevation	
873			APACHE CORPORATION						3497'		
Surface Location											
UL or lot No.	Section	Township	Range	Lot Idn	Feet from the	North/South line	Feet from the	East/West line		County	
N	8	21-S	37-E		330	SOUTH	2310	WEST		LEA	
Bottom Hole Location If Different From Surface											
UL or lot No.	Section	Township	Range	Lot idn	Feet from the	North/South line	Feet from the	East/West line		County	
						ĺ					
Dedicated Acres Joint or Infill Consolidation Code Order No.											
40				ļ							
	-										

NO ALLOWABLE WILL BE ASSIGNED TO THIS COMPLETION UNTIL ALL INTERESTS HAVE BEEN CONSOLIDATED OR A NON-STANDARD UNIT HAS BEEN APPROVED BY THE DIVISION

	: 1	OPERATOR CERTIFICATION
		I hereby certify that the information herein is true and complete to the best of my knowledge and belief, and
j	İ	that this organization either owns a working interest or unleased mineral interest in the land including the
Ì	ĺ	proposed bottom hole location or has a right to drill this well at this location pursuant to a contract with an owner
[1	of such mineral or working interest, or to a voluntary
1	1	pooling agreement or a compulsory pooling order heretofore entered by the division.
<u> </u>	+	0 0 0
	!	Sorin Ften 13/14
	GEODETIC COORDINATES	Signature Date
	NAD 27 NME	Soring L Phres Printed Name Soring Flores eapache corp. wo
	SURFACE LOCATION	Printed Name
	Y= 542778.3 N	Sorra + lores earache corp. W
	X= 853867.6 E 	
i	LAT.=32.486975' N LONG.=103.185731' W	SURVEYOR CERTIFICATION
i		I hereby certify that the well location shown on this plat was plotted from field notes of actual surveys made by
1	LAT.=32' 29' 13" N	mc or under my supervision, and that the same is truc
1	LONG.=103' 11' 09" W	and correct to the best of my belief.
1	1	APRIL 15, 2013 Date of Survey
	!	Signature & Scal of Professional Surveyor:
		ALD J. E.
		W MET ON
		1 2 2
		D (3239 ₀)
	1 	Morright / Sulson Office /2014
2310	<u> </u>	Gertificate Turbler Gary G. Eidson 12641 Ropald J. Eidson 3239
330	<u> </u>	ACK REL. W.O. 13 10384 (14 14 15 17).



LOCATION VERIFICATION MAP



SCALE: 1" = 2000'

SEC. <u>8</u> TWP. <u>21-S</u> RGE. <u>37-E</u>

SURVEY_____N.M.P.M.

COUNTY LEA STATE NEW MEXICO

DESCRIPTION 330' FSL & 2310' FWL

ELEVATION_____3497'

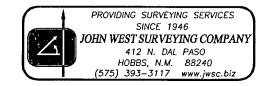
OPERATOR APACHE CORPORATION

LEASE HAWK FEDERAL B-1

U.S.G.S. TOPOGRAPHIC MAP

EUNICE, N.M.

CONTOUR INTERVAL: EUNICE, N.M. - 10' HOBBS SW, N.M. - 5'



VICINITY MAP

18	17	15	15	14	13	18	17	16	15 F.	MC CAS	SLAND	18	
9	20	21	22	23	₹ R 37 E	R 38 E	20	21	22	23	R 38 E	R 39 E	20
30	29 MADDOX	28	27 HILL	26	25	30	29	28	27	26	25	30	25
51	H41 32	ST. 33	H49	35 H	36 (<u>/</u>	31	32 T 20	33 S	34	35	36	31	3:
E31	ST. 14		3 2	1	6	5	T 21	S 3 +	\$\hat{\hat{\hat{\hat{\hat{\hat{\hat{	ST. 18	6	5	
r5]	OIL Ç		WK FEDEI	T T T	1 #74		9 5	104) 11	12	7	8	
E3		⊬ 15	14 ICE MUNICIPAL REATION AREA	E. 18. 1.3.	18	17 E36	16	15	14	13 PRIVATE RI	0.	PRIVATE R	(D.
E21 20	21	S7. 8		R 36 E	R37E	20	3EU		23	24 F	R 38 E	20	>
29	LE 28	A CO EUNICE	AP 26	25	ST. 38	29	28	E33	26 × R.R. ST. 253	81 25 LS PI	30 RIVATE RD.	29	
32	33	34	35	36	31	32	EUMICE EI E23 53/		ST. 23	4 36	31 S	T. 234	
5	4	3	2	1	6	5	T 22 S	3	77777111111111111111111111111111111111	,	6	5	
E21	9	10	11	12	7	8	9	10	81 15 14	12	7	8	
17	16	15	14	E21	18	17	16	15	14	13	18	17	

SCALE: 1" = 2 MILES

SEC. <u>8</u>	TWP. <u>21-S</u> RGE. <u>37-E</u>
SURVEY	N.M.P.M.
COUNTY	LEA STATE NEW MEXICO
DESCRIPTION	330' FSL & 2310' FWL
ELEVATION _	3497'
OPERATOR _	APACHE CORPORATION
LEASE	HAWK FEDERAL B-1

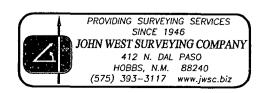
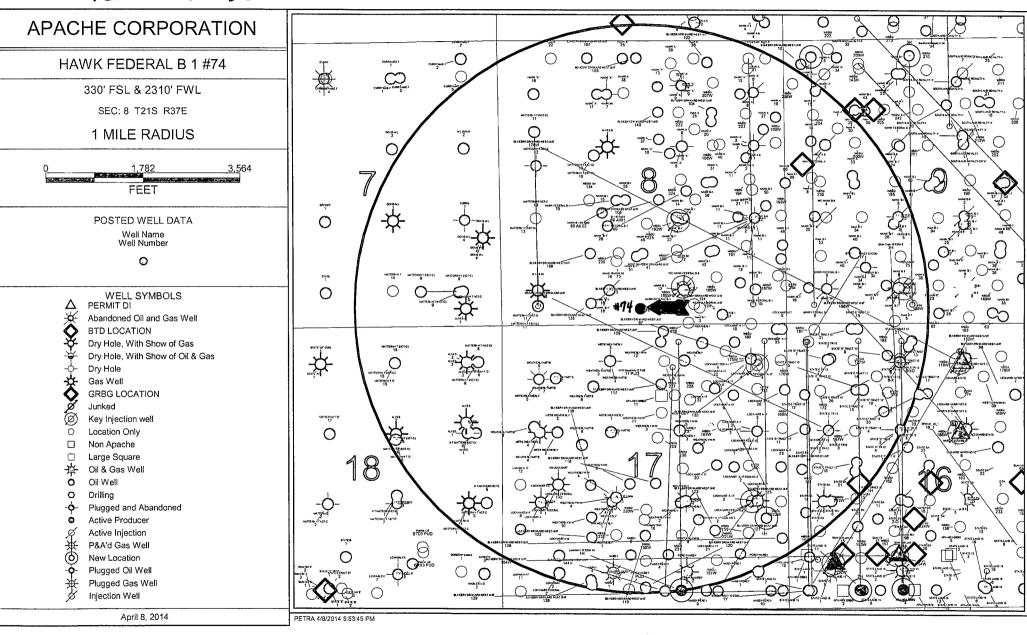




Exhibit #2



ACCESS ROAD & FLOW LINE PLAT HAWK FEDERAL B-1 #74 EXHIBIT #1

