DISTRICT 1
1625 N. French Dr., Hobbs, NM 88240
Phone: (575) 393-6161 Fax: (575) 393-0720
DISTRICT II
811 S. First St., Artesia, NM 88210
Phone: (575) 748-1283 Fax: (575) 748-9720
DISTRICT III
1000 Rio Brazos Road, Aztec, NM 87410
Phone: (505) 334-6178 Fax: (505) 334-6170
DISTRICT IV
1220 S. St. Francis Dr., Santa Fe, NM 87505
Phone: (505) 476-3460 Fax: (505) 476-3462

## State of New Mexico Energy, Minerals & Natural Resources Department OIL CONSERVATION DIVISION 1220 South St. Francis Dr. Santa Fe, NM 87505

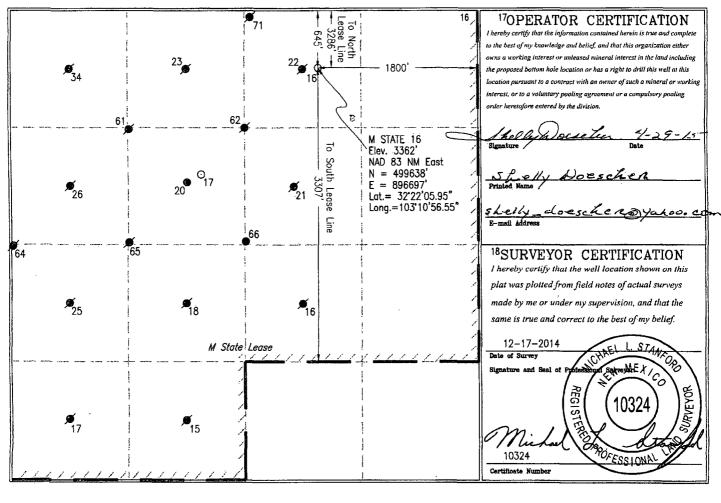
Form C-102 Revised August 1, 2011 Submit one copy to appropriate District Office

☐ AMENDED REPORT

WELL LOCATION AND ACREAGE DEDICATION PLAT

	'API Numbe	r			Code 6660	<sup>3</sup> Pool Name Blinebry Oil and Gas (Oil)				
Property Code 314022 M State			<sup>5</sup> Property Name					*Well Number 16		
<sup>7</sup> OGRID No. 370080 Breitburn			Operatii	*Elevation 3362'						
					<sup>10</sup> Surface	Location				
UL or lot no.	Section	Township	Range	Lot Idn	Feet from the	North/South line	Feet from the	East/West line	County	
В	29	22 S	37 E		645'	North	1800'	East	Lea	
			<sup>11</sup> Bott	om Hol	e Location I	f Different F	rom Surface			
JL or lot no.	Section	Township		Lot Idn	Feet from the	North/South line	Feet from the	East/West line	County	
<sup>12</sup> Dedicated Acre	s <sup>15</sup> Joint o	r Infill	14Consolidation (	Code 150	rder No.					
40	N									

No allowable will be assigned to this completion until all interests have been consolidated or a non-standard unit has been approved by the division.



5 Miles SW of Eunice , New Mexico. File No. A-10008

DISTRICT I
1625 N. French Dr., Hobbs, NM 88240
Phone: (575) 393-6161 Fax: (575) 393-0720
DISTRICT II
811 S. First St., Artesia, NM 88210
Phone: (575) 748-1283 Fax: (575) 748-9720
DISTRICT III
1000 Rio Brazos Road, Aztec, NM 87410
Phone: (505) 334-6178 Fax: (505) 334-6170
DISTRICT IV
1220 S. St. Francis Dr., Santa Fe, NM 87505
Phone: (505) 476-3460 Fax: (505) 476-3462

## State of New Mexico Energy, Minerals & Natural Resources Department OIL CONSERVATION DIVISION 1220 South St. Francis Dr. Santa Fe, NM 87505

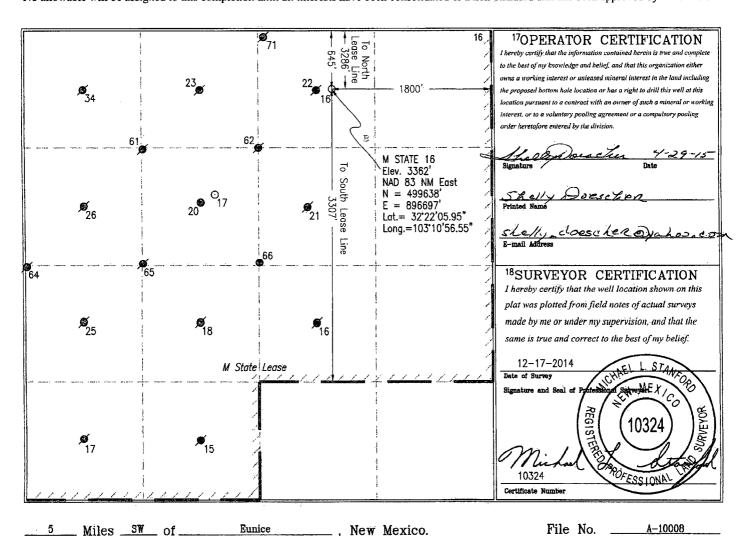
Form C-102 Revised August 1, 2011 Submit one copy to appropriate District Office

☐ AMENDED REPORT

WELL LOCATION AND ACREAGE DEDICATION PLAT

<sup>1</sup> API Number				<sup>2</sup> Poo	60240	<sup>3</sup> Pool Name Tubb Oil and Gas (Oil)				
Property Code 314022 M			M State		<sup>6</sup> Well Number 16					
<sup>7</sup> 0grid No. 370080 Brei			Breitburn	Operatii	Elevation 3362					
					<sup>10</sup> Surface	Location				
UL or lot no.	Section	Townshi	p Range	Lot Idn	Feet from the	North/South line	Feet from the	East/West line	County	
В	29	22 S	37 E		645'	North	1800'	East	Lea	
			11Bott	om Hol	e Location	f Different F	rom Surface			
UL or lot no.	Section	Townshi		Lot Idn	Feet from the	North/South line	Feet from the	East/West line	County	
12 Dedicated Acre	s <sup>13</sup> Joint o	or Infill	14Consolidation	Code 150	rder No.					
40		N								

No allowable will be assigned to this completion until all interests have been consolidated or a non-standard unit has been approved by the division.



DISTRICT I
1625 N. French Dr., Hobbs, NM 88240
Phone: (575) 393-6161 Fax: (575) 393-0720
DISTRICT II
811 S. First St., Artesia, NM 88210
Phone: (575) 748-1283 Fax: (575) 748-9720
DISTRICT III
1000 Rio Brazos Road, Aztec, NM 87410
Phone: (505) 334-6178 Fax: (505) 334-6170
DISTRICT IV
1220 S. St. Francis Dr., Santa Fe, NM 87505
Phone: (505) 476-3460 Fax: (505) 476-3462

## State of New Mexico Energy, Minerals & Natural Resources Department OIL CONSERVATION DIVISION 1220 South St. Francis Dr. Santa Fe, NM 87505

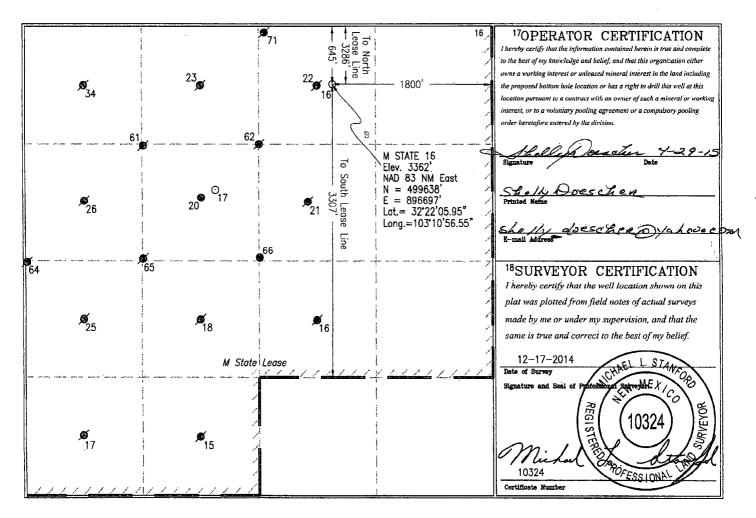
Form C-102 Revised August 1, 2011 Submit one copy to appropriate District Office

☐ AMENDED REPORT

WELL LOCATION AND ACREAGE DEDICATION PLAT

	API Number			<sup>2</sup> Pool	Code 19190	<sup>J</sup> Pool Name Drinkard				
*Property Code 314022 M State				<sup>5</sup> Property Name					<sup>8</sup> Well Number 16	
70grid №. 370080 Breitbur				Operatir	filevation 3362					
					<sup>10</sup> Surface	Location			-	
L or lot no.	Section	Township	Range	Lot Idn	Feet from the	North/South line	Feet from the	East/West line	County	
В	29	22 S	37 E		645'	North	1800'	East	Lea	
			11Bott	om Hol	e Location	If Different F	rom Surface			
L or lot no.	Section	Township	Range	Lot Idn	Feet from the	North/South line	Feet from the	East/West line	County	
Dedicated Acre	s 13 Joint or	Infill 14C	onsolidation (	Code 15Or	der No.					

No allowable will be assigned to this completion until all interests have been consolidated or a non-standard unit has been approved by the division.



5 Miles SW of Eunice New Mexico.

File No. \_\_\_\_\_A-10008

DISTRICT 1
1625 N. French Dr., Hobbs, NM 88240
Phone: (575) 393-6161 Fax: (575) 393-0720
DISTRICT II
811 S. First St., Artesia, NM 88210
Phone: (575) 748-1283 Fax: (575) 748-9720
DISTRICT III
1000 Rio Brazos Road, Aztec, NM 87410
Phone: (505) 334-6178 Fax: (505) 334-6170
DISTRICT IV
1220 S. St. Francis Dr., Santa Fe, NM 87505
Phone: (505) 476-3460 Fax: (505) 476-3462

## State of New Mexico Energy, Minerals & Natural Resources Department OIL CONSERVATION DIVISION 1220 South St. Francis Dr. Santa Fe, NM 87505

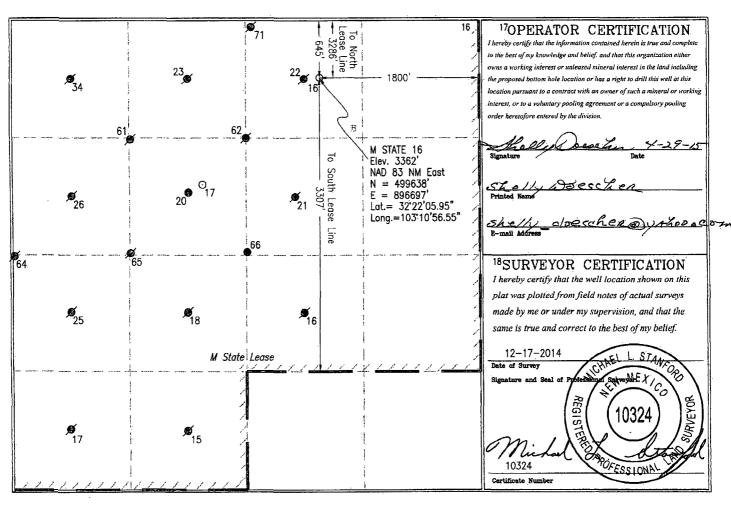
Form C-102 Revised August 1, 2011 Submit one copy to appropriate District Office

☐ AMENDED REPORT

WELL LOCATION AND ACREAGE DEDICATION PLAT <sup>1</sup>API Number Pool Code Wantz: Abo 62700 <sup>4</sup>Property Code Property Name 314022 M State 16 70GRID No. <sup>8</sup>Operator Name Elevation 370080 Breitburn Operating LP 3362

<sup>10</sup>Surface Location UL or lot no. Feet from the North/South line Feet from the East/West line County Section Township Range В 29 22 S 37 E 645 North 1800' East Lea

No allowable will be assigned to this completion until all interests have been consolidated or a non-standard unit has been approved by the division.



5 Miles SW of Eunice , New Mexico.

File No. <u>A-10008</u>