
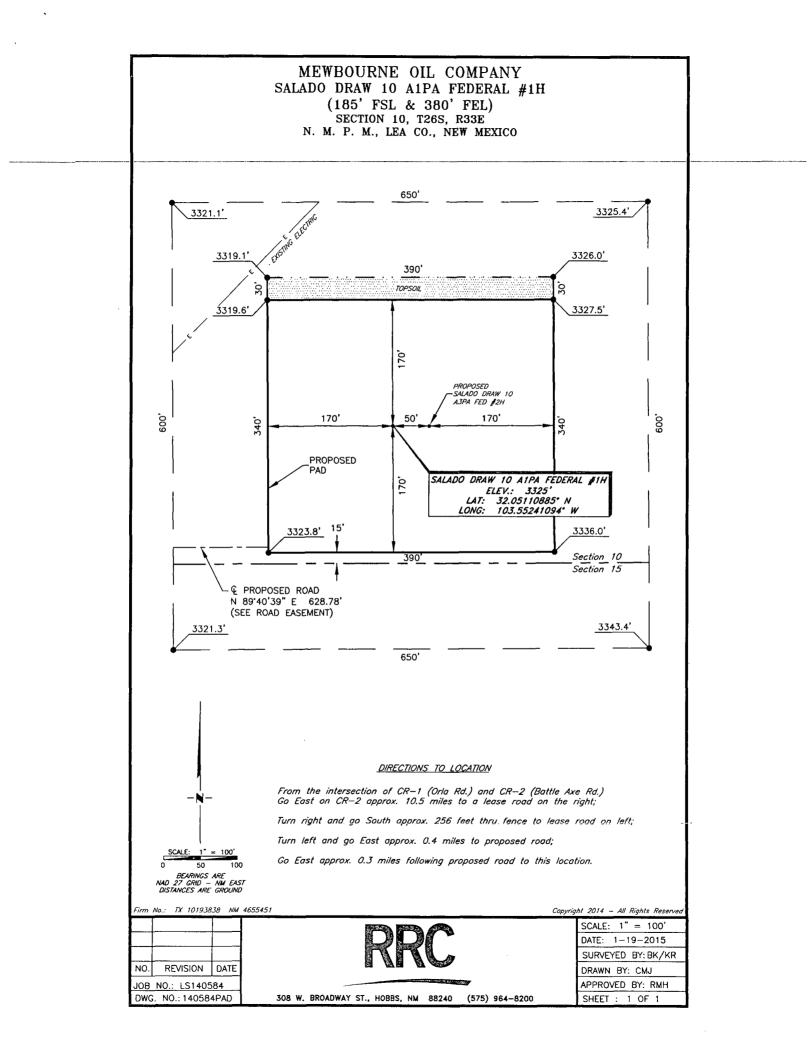
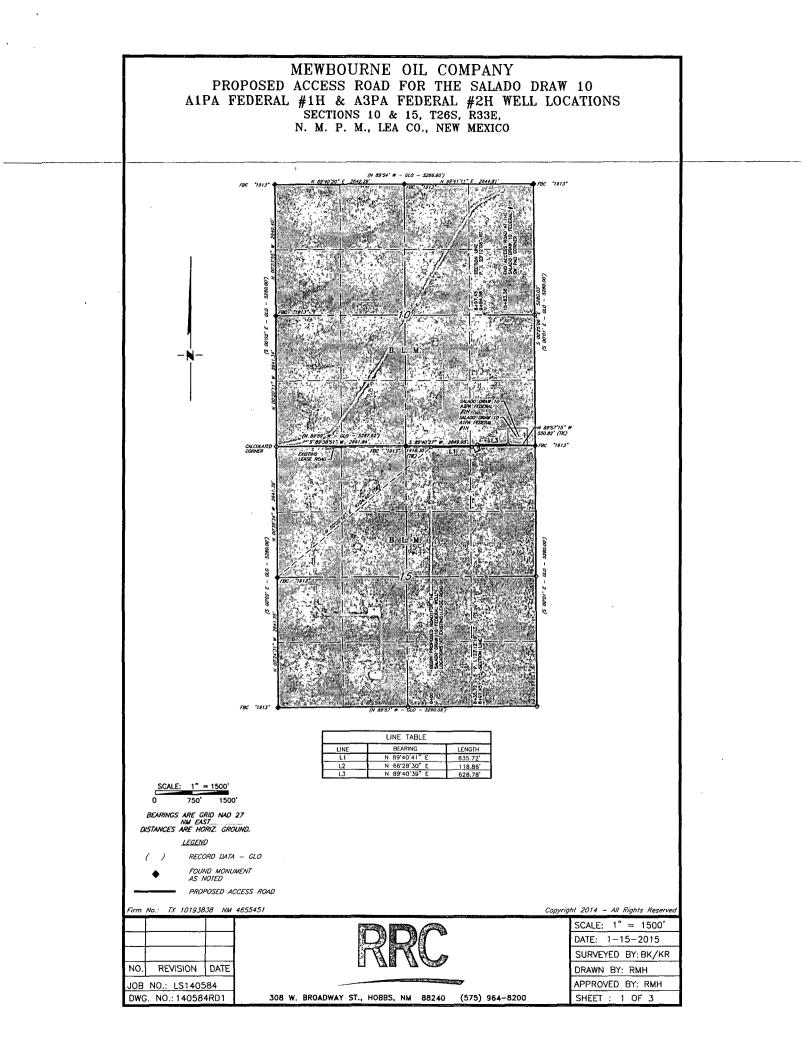
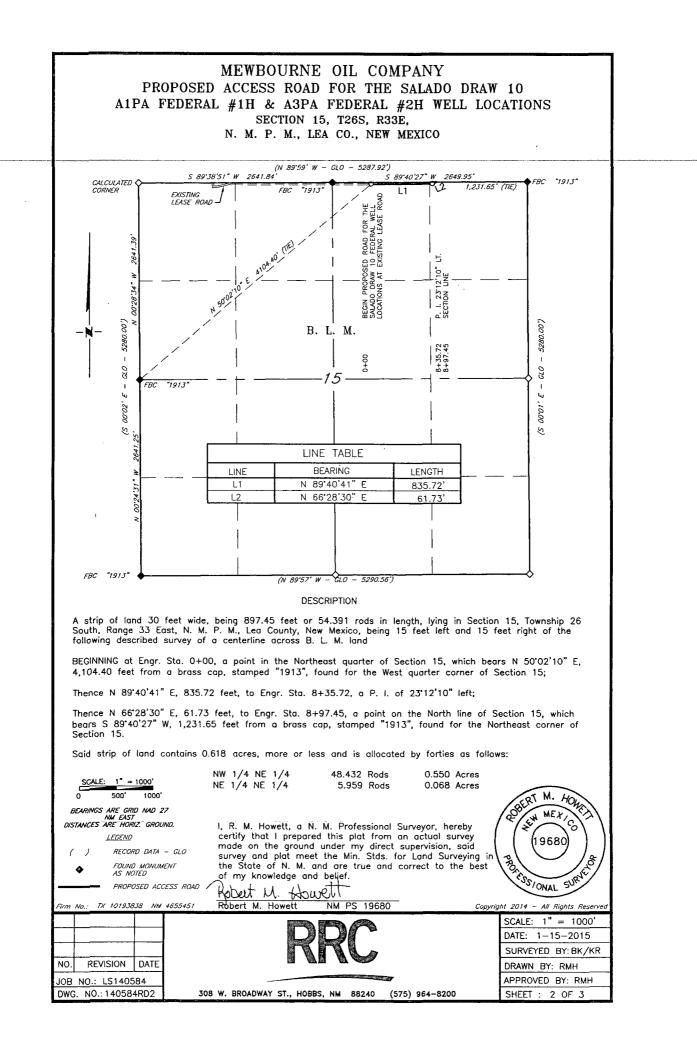
| District I 1625 N. French Dr., Hobbs, NM 88240 Phone: (575) 393-6161 Fax: (575) 393-0720 District II 811 S. First St., Artesia, NM 88210 Phone: (575) 748-1283 Fax: (575) 748-9720 District III 1000 Rio Brazos Road, Aztec, NM 87410 Phone: (505) 334-6178 Fax: (505) 334-6170 District IV | | | State of New Mexico Form Energy, Minerals & Natural Resources Departme riOBBS OCD Revised August 1 OIL CONSERVATION DIVISION Submit one copy to appro 1220 South St. Francis Dr. Santa Fe, NM 87505 | | | | | | opriate Office | | | |
|------------------------------------------------------------------------------------------------------------------------------------------------------------------------------------------------------------------------------------------------------------------------------------------------------------------------|----------|-----------|------------------------------------------------------------------------------------------------------------------------------------------------------------------------------------------------------------------------|----------|-------------------|----------|------------------|----------------------|-------------------|----------|----------------------------------------------|--|
| -1220 S. St. Francis Dr., Sant Phone: (505) 476-3460 Fax: | | | | | | | | RECE | IVED | | | |
| | | | WELL LO | OCAT | ION AND | ACR | REAGE DEDIC | CATION PLA | Т | | | |
| 30-025-4271 | | | 6 9 | 2 Pool C | | je je | LED HILLS | 3 Pool Na | | ENG. | SHALE | |
| ⁴ Property Code 315055 | | | ⁵ Property Name SALADO DRAW 10 A1PA FEDERAL | | | | | 6 Well Number 1 H | | | | |
| ⁷ OGRID N 14744 | D. | | | ME | | erator N | ame L COMPANY | | | 9 | Elevation 3325' | |
| | | | | | ¹⁰ Sur | face | Location | | | | | |
| UL or lot no. | Section | Townshi | p Range | Lot Idr | n Feet from | 1 the | North/South line | Feet From the | East/W | est line | County | |
| Р | 10 | 26S | 33E | | 185 | • | SOUTH | 380 | EA | ST | LEA | |
| | | | 11] | Bottom | Hole Loca | ation | If Different Fr | om Surface | | | | |
| UL or lot no. | Section | Townshi | p Range | Lot Idr | Feet fron | n the | North/South line | Feet from the | East/W | est line | County | |
| A | 10 | 26S | 33E | | 330 |) | NORTH | 330 | EA | ST | LEA | |
| ¹² Dedicated Acres | 13 Joint | or Infill | 14 Consolidation | Code | 15 Order No. | | | <u> </u> | | | <u>. </u> | |


No allowable will be assigned to this completion until all interest have been consolidated or a non-standard unit has been approved by the division.



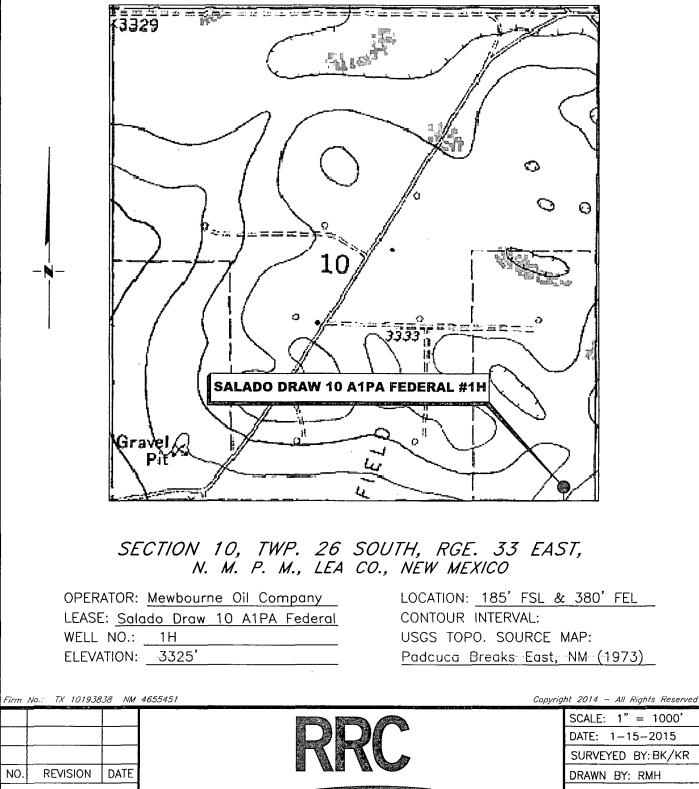








LOCATION VERIFICATION MAP.




JOB NO .: LS140584 DWG. NO.: 140584LVM 308 W. BROADWAY ST., HOBBS, NM 88240 DRAWN BY: RMH APPROVED BY: RMH SHEET : 1 OF 1

(575) 964-8200

VICINITY MAP

NOT TO SCALE



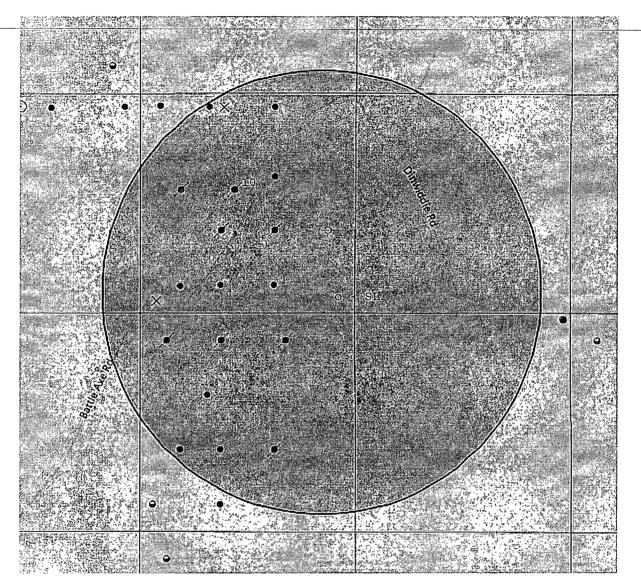


Exhibit 4 - SL - Salado Draw 10 A1PA Fed #1H - 185' FSL & 380' FEL, Sec. 10 T26S R33E

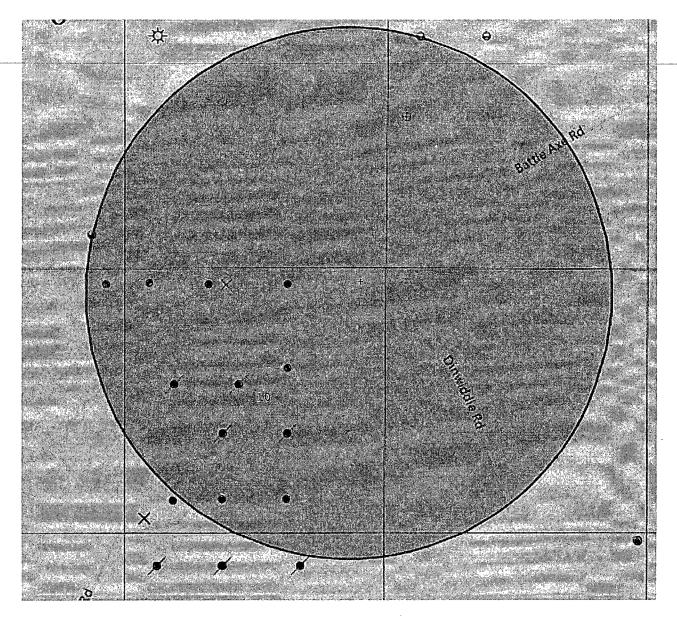
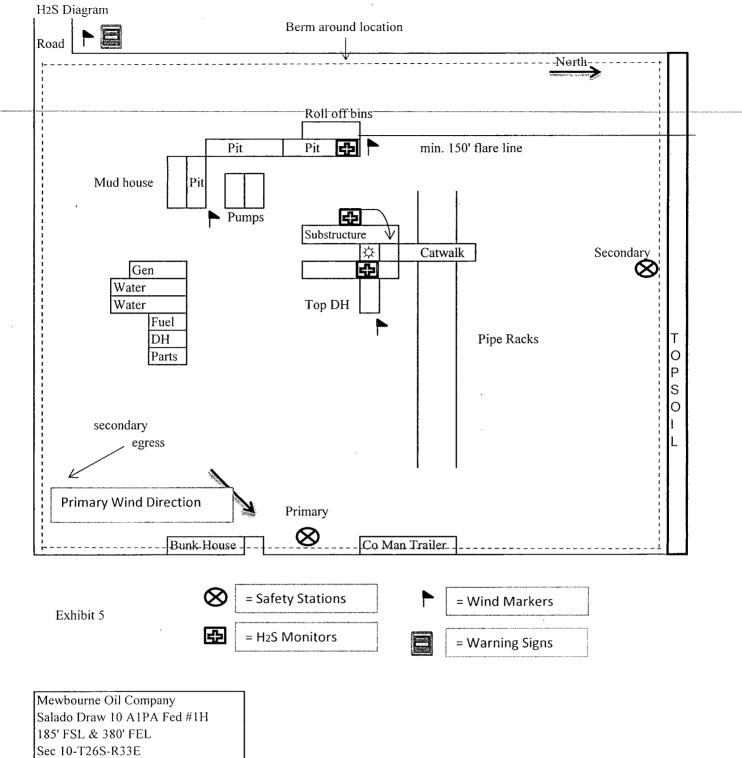


Exhibit 4A - BHL - Salado Draw 10 A1PA Fed #1H - 330' FNL & 330' FEL, Sec 10 T26S R33E



Sec 10-T26S-R33E Lea County, NM

.

Closed Loop Pad Dimensions 340' x 390'

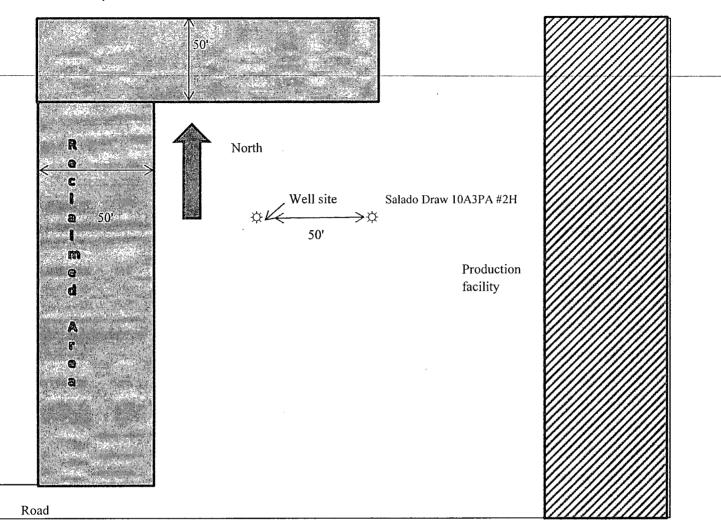


Exhibit 6

Mewbourne Oil Company Salado Draw 10 A1PA Fed #1H 185' FSL & 380' FEL Sec. 10 T26S R33E Lea County, NM

MEWBOURNE OIL COMPANY P O BOX 7698 TYLER TX 75711 7698

No. 229205

| · · | | | (903)561-2900 | | |
|------------------|----------------------------|---------------------------------------------------------------------------------------------------------------------------------|--------------------------------------------------------------------------------------------------------------------------|------------|------------------|
| | INVOICE DATE | INVOICE NUMBER | DESCRIPTION | VOUCHER | AMOUNT |
| | 12/17/14 | FILING.FEE-12/17/14B | APD APPLICATION FILING FEE FOR SALADO DRAW 10 A1AP FED #1H 185'FNL & 380'FEL,SECTION 10- T26S-R33E,LEA CO.,NM | 1412229205 | 6500.00 |
| | ••• | | | | |
| | | | | | |
| - | | | | | |
| | | | | | |
| | | | | | |
| | Lip <u>o - 11 - 11 - 1</u> | BUREAU OF LA | AND MANAGEMENT | TOTAL | 6,500.00 |
| - 1. | ***** ***** | Frost National Bank San Antonio, Texas *****6 .500*DOLLARS; AND** HE *BUREAU, OF JLAND, MANA 620 EAST GREENE STR | OXERTEENEMOKEROUNDANDANIARIIEMAKAWAIERMARK MEWBOURNE OIL COMPANY P.O.BOX 7698 TYLER TX 7571117698 ***0*CENTS | | ATAMANGUETIONIEW |
| N.W.W. | | CARLSBAD | | J. foe | Buckley |

#229205# #114000093# 010511722#

Form NM 8140-9 (March 2008) United States Department of the Interior Bureau of Land Management New Mexico State Office

Permian Basin Cultural Resource Mitigation Fund

The company shown below has agreed to contribute funding to the Permian Basin Cultural Resource Fund in lieu of being required to conduct a Class III survey for cultural resources associated with their project. This form verifies that the company has elected to have the Bureau of Land Management (BLM) follow the procedures specified within the Memorandum of Agreement (MOA) concerning improved strategies for managing historic properties within the Permian Basin, New Mexico, for the undertaking rather than the Protocol to meet the agency's Section 106 obligations.

| Company | Name: | Mewbourne Oil Company |
|-----------------|-----------------------|----------------------------------------------------|
| Address: | | PO Box 5270 |
| - | | Hobbs, NM 88241 |
| Project de | scription: | |
| | Locat | ion & lease road for Salado Draw 10 A1PA Fed #1H |
| | | |
| | | · · · · · · · · · · · · · · · · · · · |
| | | |
| | | |
| | | |
| T. <u>26s</u> , | R. <u>_33E</u> , Sect | tion <u>10</u> NMPM, <u>Lea</u> County, New Mexico |
| | | 166700 |

Amount of contribution: $\frac{552}{52}$

Provisions of the MOA:

A. No new Class III inventories are required of industry within the Project Area for those projects where industry elects to contribute to the mitigation fund.

B. The amount of funds contributed was derived from the rate schedule established within Appendix B of the MOA. The amount of the funding contribution acknowledged on this form reflects those rates.

C. The BLM will utilize the funding to carry out a program of mitigation at high-priority sites whose study is needed to answer key questions identified within the Regional Research Design.

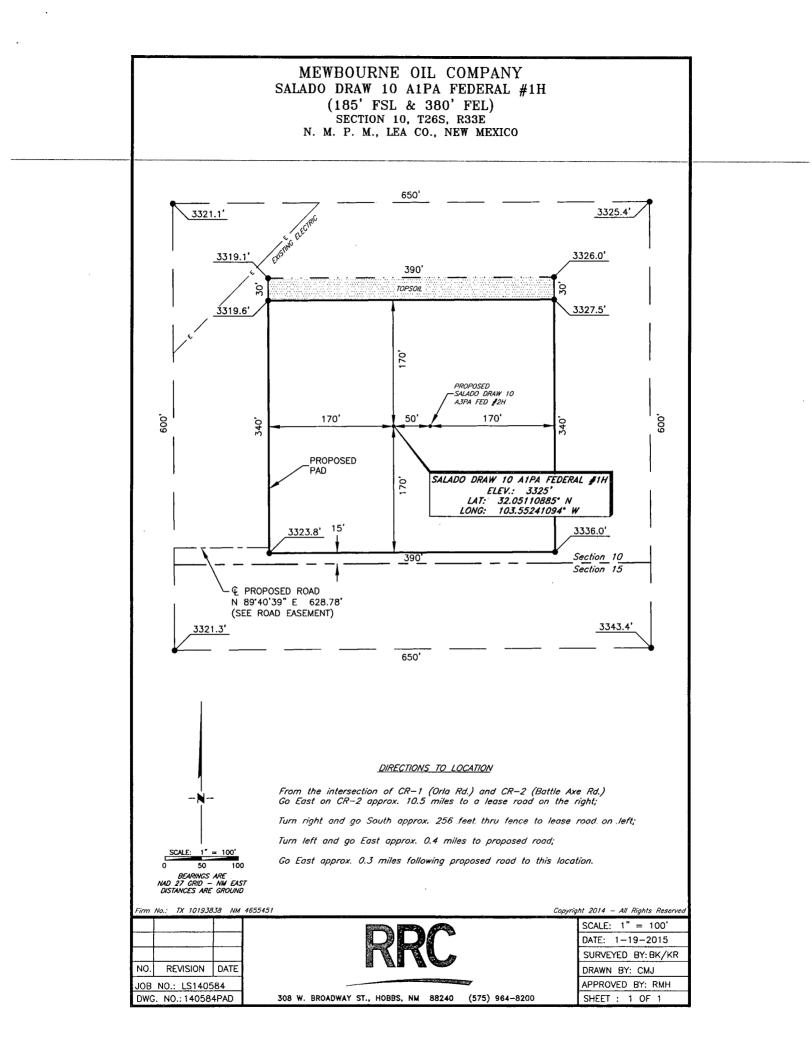
D. Donating to the fund is voluntary. Industry acknowledges that it is aware it has the right to pay for Class III survey rather than contributing to the mitigation fund, and that it must avoid or fund data recovery at those sites already recorded that are eligible for nomination to the National Register or whose eligibility is unknown and that any such payments are independent of the mitigation funds established by this MOA.

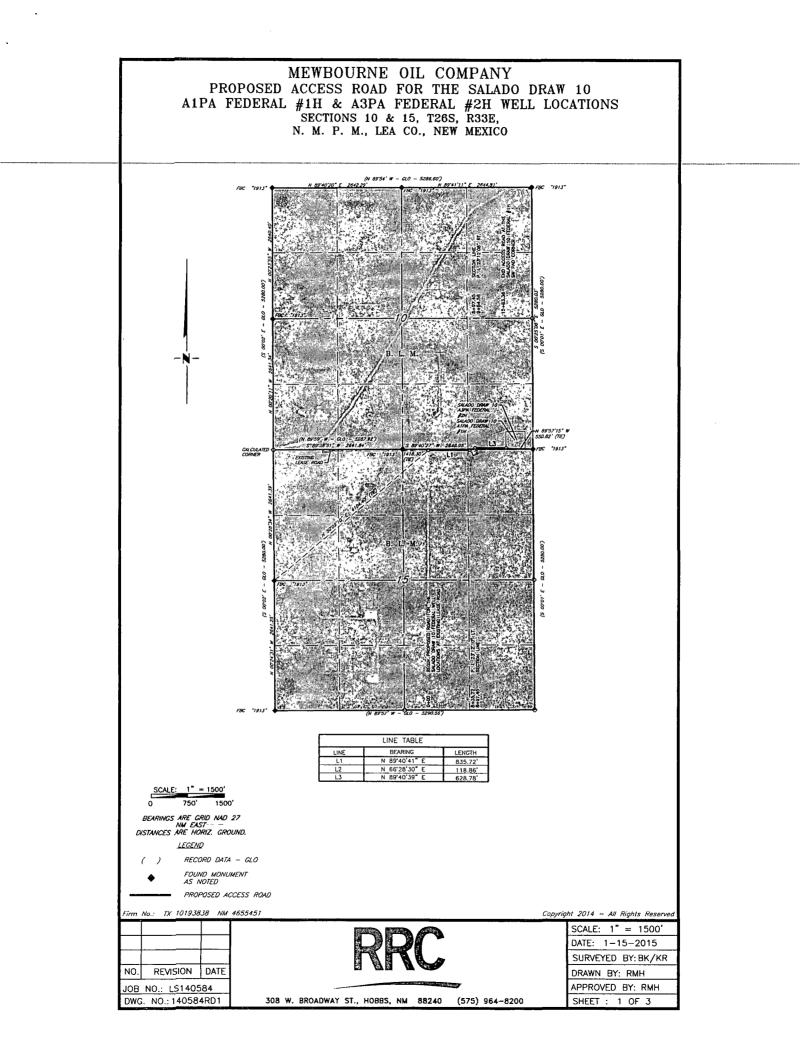
E. Previously recorded archeological sites determined eligible for nomination to the National Register or whose eligibility remains undetermined must be avoided or mitigated.

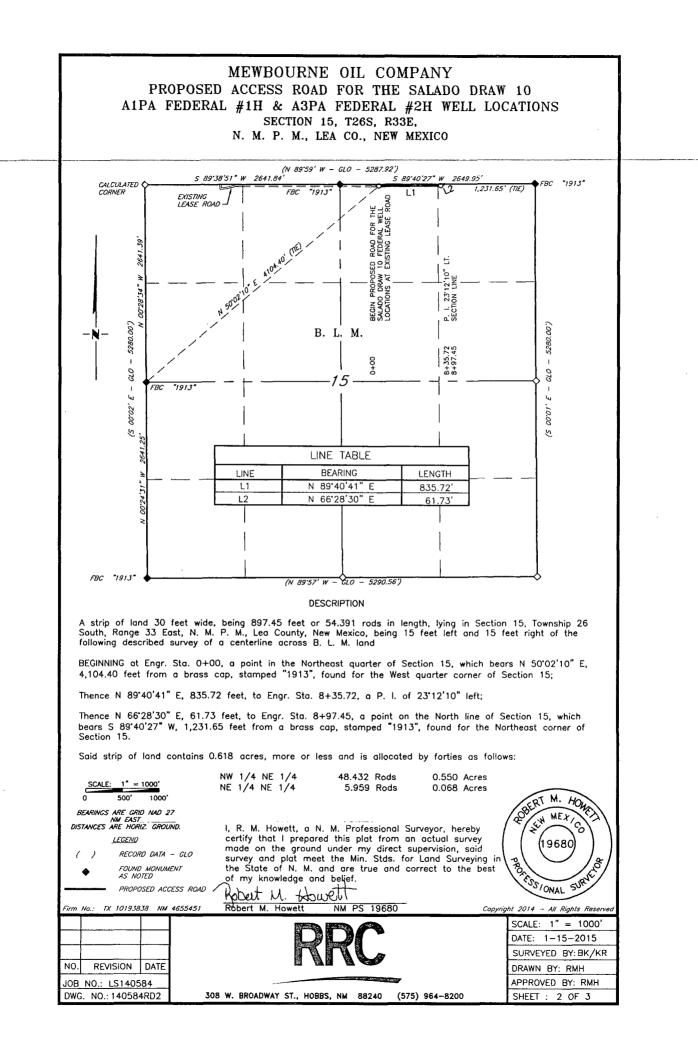
F. If any skeletal remains that might be human or funerary objects are discovered by any activities, the land-use applicant will cease activities in the area of discovery, protect the remains, and notify the BLM within 24 hours. The BLM will determine the appropriate treatment of the remains in consultation with culturally affiliated Indian Tribe(s) and lineal descendents. Applicants will be required to pay for treatment of the cultural items independent and outside of the mitigation fund.

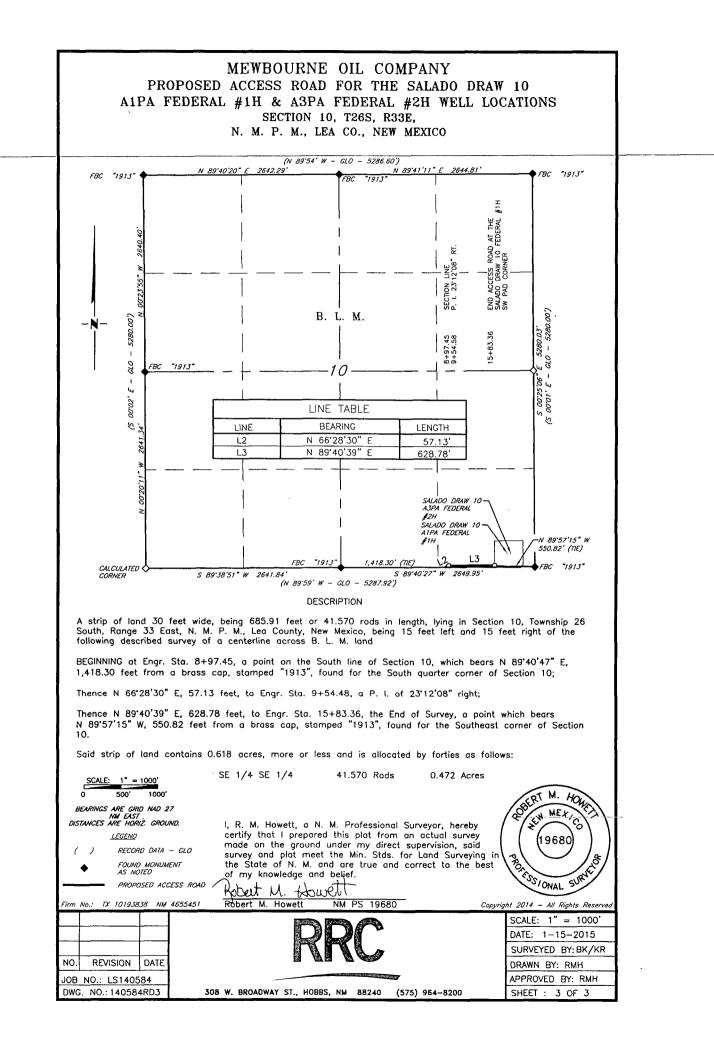
BLM-Authorized Officer

Date









MEWBOURNE OIL COMPANY P O BOX 7698 TYLER TX 75711 7698

No. 229222

| INVOICE | INVOICE NUMBER | (903)561-2900 DESCRIPTION | VOUCHER | AMOUNT | 1 |
|---------------------|-----------------------------------------|---------------------------------------------------------------|------------------------------------|------------------------------|-------------|
| DATE 2/17/14 | BLM.MOA-12/17/14.D | BLM MOA (MEMORANDUM OF AGREE- MENT) FOR THE SALADO DRAW 10 | 1412229222 | 1552.00 | |
| | | Alap fed #1H | | | |
| | | | | | |
| | | | | | |
| | | | | | |
| | | | | | |
| <u>.</u> | | | | | |
| | | | | | |
| | | . " | | | |
| | | | | | |
| | | | | | |
| | | | | | |
| | | | | | |
| | | | | | |
| | | | | | |
| | DEPT OF IN | TERIOR-BLM | TOTAL | 1,552.00 | _ |
| 11 1135 ST (F)/ | | NDIGREENBAGKGROUNDKANDANIARTIEIGIALWATIERMA | RKIONTHEIBACKSHOLDAT | AN ANGLE TO VIEW | よ た ど |
| | Frost National Bank SanAntonio Texas | MEWBOURNE OIL COMPANY PO BOX 7698 | | o | になる |
| | | TYLER TX 75711 7698 | | 5275309/1140 5275309/1140 | のは影 |
| | | | S L. MAN COR IS BAR MANY MARK STAR | PAY THIS AMOUNT | 後の公正 |
| | ****1 552*DOLLARS/ AND* | | 12/17/14 | ******1-1552:0 | |
| NY TO TI RDER OF | DEPT OF INTERIOR- E | SLM REET | | A 0 | 語に学 |
| | 34.620 EAST GREENE ST NCARLSBAD | M (88220) | Nhe 1 | S. Wor | 1000 |

#229222# #114000093# 010511722#