District 1
1625 N. French Dr., Hobbs, NM 88240
Phone: (575) 393-6161 Fax: (575) 393-0720
District II
811 S. First St., Artesia, NM 88210
Phone: (575) 748-1283 Fax: (575) 748-9720
District III
1000 Rio Brazzos Roed, Aztec, NM 87410
Phone: (505) 344-6178 Fax: (305) 334-6170
District IV
1220 S. St. Francis Dr., Santa Fe, NM 87505
Phone: (505) 476-3460 Fax: (505) 476-3462

State of New Mexico

Energy, Minerals & Natural Resources Departments Social CONSERVATION DIVISION

1220 South St. Francis Dr. Santa Fe, NM 87505 Form C-102

OCD Revised August 1, 2011

Submit one copy to appropriate

District Office

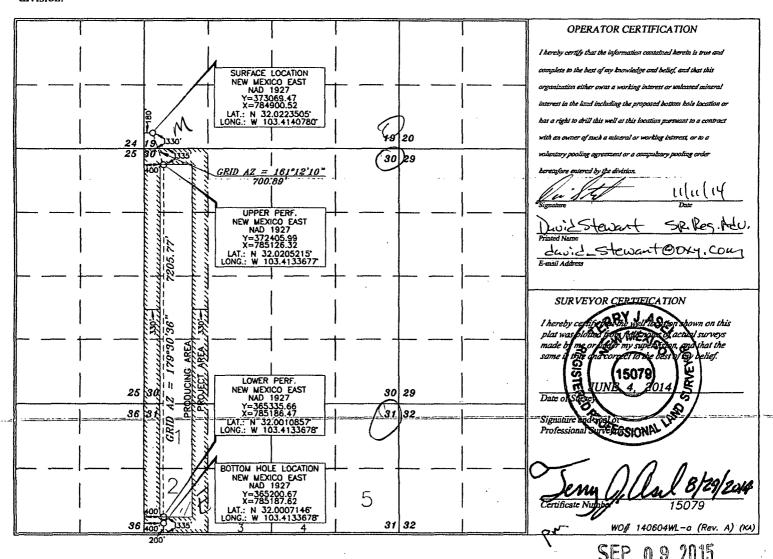
SEP 0 8 2015

☐ AMENDED REPORT

WELL LOCATION AND ACREAGE DEDICATION PLAT

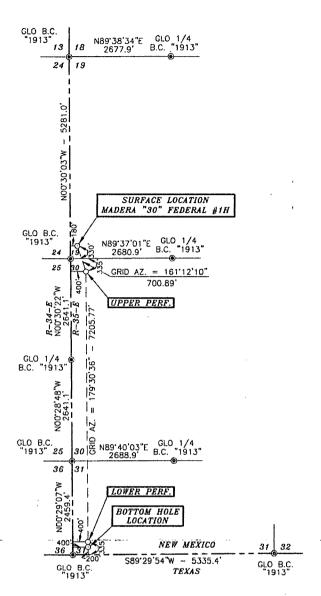
API Number				1	Pool Code		Pool Name							
30-025-				97	597	Jal	salina i	Jelaware, Southwest						
Рторе	rty Code	20		Property Name								Well Number		
304882				MADERA "30" FEDERAL								1H		
OGR	ID No.					Elevation								
الولو	۹۲,			OXY USA INC.								3188.41		
					Surf	ace L	ocation							
UL or lot no.	Section	Township		Rang	ge	Lot Idn	Feet from the	North/South line	Feet from the	East/We	st line	County		
MY	19	26 SOUTH	SOUTH 35 EAST, N.M.P.M.				330'	SOUTH	180'	WES	T	LEA		
				Bottom F	Hole Location	on If I	Different I	From Surfac	e			!		
UL or lot no.	Section	Township	_	Rang	ge	Lot Idn	Feet from the	North/South line	Feet from the	East/We	st line	County		
2 8	31	26 SOUTH	· 3	35 EAST,	N. M. P. M.		200'	SOUTH	400'	WES	T	LEA		
Dedicated	Acres	Joint or Infill	Con	solidation Cod	le Order No.									
240		N												
								44.44						

No allowable will be assigned to this completion until all interests have been consolidated or a non-standard unit has been approved by the division.



of Bearings (Zone (83)

SECTIONS 19, 30 & 31, TOWNSHIP 26 SOUTH, RANGE 35 EAST, N.M.P.M., LEA COUNTY NEW MEXICO



DRIVING DIRECTIONS: BEGINNING IN BENNETT GO SOUTHWEST ON COUNTY ROAD #3 FOR 4.6 MILES, TURN RIGHT ON BECKHAM ROAD AND GO WEST FOR 5.4 MILES, TURN RIGHT AND GO NORTHWEST/WEST FOR 4.4 MILES, TURN LEFT AND GO SOUTH FOR 0.4 MILES, TURN RIGHT AND GO WEST FOR 0.1 MILES, TURN LEFT ON PROPOSED ROAD AND GO SOUTH FOR 16.6 FEET TO LOCATION

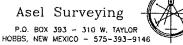


SURVEYORS CERTIFICATE

I, TERRY J. ASEL, NEW MEXICO PROFESSIONAL SURVEYOR I, TERRY J. ASEL, NEW MEXICO PROFESSIONAL SURVEYOR
NO. 15079, DO HEREBY CERTIFY THAT I CONDUCTED AND AM
RESPONSIBLE FOR THIS SURVEY, THAT THIS SURVEY IS
TRUE AND CORRECT TO THE BEST OF MY KNOWLEDGE AND
BELIEF, AND MEETS THE "MINIMUM STANDARDS FOR
"SURVEYING IN NEW MEXICO" AS "ADOPTED BY THE NEW MEXICO STATE BOARD OF REGISTRATION FOR PROFESSIONAL ENGINEERS AND SURVEYORS.

Uset Terry J. Asg. N.M. R.P.L.S. No. 15079

Asel Surveying



LEGEND

- DENOTES FOUND MONUMENT AS NOTED

2000' 2000 4000' FEET SCALE: 1"=2000

USA

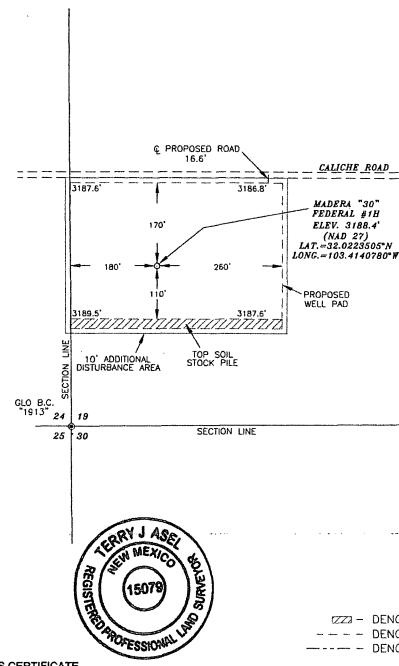
MADERA "30" FEDERAL #1H LOCATED AT 330' FSL & 180' FWL IN SECTION 19, TOWNSHIP 26 SOUTH, RANGE 35 EAST, N.M.P.M., LEA COUNTY, NEW MEXICO

Survey Date	: 06/04/14	•	Sheet	1	0	f 1	Sheets
W.O. Numbe	r: 140604WL-a (I	Rev. A)	Drawn	By:	KA	Rev:	A
Date: 08/2	27/14		1406	04WI	0	Scale	1"=2000

11

11

OXY USA INC. MADERA "30" FEDERAL #1H SITE PLAN



SURVEYORS CERTIFICATE

I, TERRY J. ASEL, NEW MEXICO PROFESSIONAL SURVEYOR NO. 15079, DO HEREBY CERTIFY THAT I CONDUCTED AND AM RESPONSIBLE FOR THIS SURVEY, THAT THIS SURVEY IS TRUE AND CORRECT TO THE BEST OF MY KNOWLEDGE AND BELIEF, AND MEETS THE "MINIMIUM STANDARDS FOR SURVEYING IN NEW MEXICO" AS ADOPTED BY THE NEW MEXICO STATE BOARD OF REGISTRATION FOR PROFESSIONAL ENGINEERS AND SURVEYORS

R.P.L.S. No. 15079

Asel Surveying

P.O. BOX 393 - 310 W. TAYLOR HOBBS, NEW MEXICO - 575-393-9146



LEGEND

ZZZ - DENOTES STOCK PILE AREA - - DENOTES PROPOSED WELL PAD DENOTES PROPOSED ROAD

200' 200' 400' FEET SCALE: 1"=200'

USA

MADERA "30" FEDERAL #1H WELL PAD LOCATED AT 330' FSL & 180' FWL IN SECTION 19. TOWNSHIP 26 SOUTH, RANGE 35 EAST, N.M.P.M., LEA COUNTY, NEW MEXICO

Surve	ey Date:	06/04/	14		Sheet	1	01	1	Sheets
W.O.	Number: 1	40604WL-a	(Rev.	A)	Drawn	Ву:	KA	Rev:	Α
Date:	09/26/	/14	٠		14060)4Wi	-0	Scale	:1"='?^^'

VICINITY MAP

27	26	BATTLE ?	30	29	28	27	25					~]
34	35	36 OF	31	32	33	34	35	36	31	32	33	34	
3	5	1	6	9		3	5	1	6	5	4	3	
10	11	12	7	8	9	ţ0	n	9 12 /	7	8	9	10	
15	14	13 E 13 E	S 18	17	16	15	14	13	18	17	16	15	
22	23	24	19	20	21	æ	23	24 %	ਲ 36 13 ਬ	50	51	55	
27	26	25	30	29	28	27	26	25	30	29	29	27	
34	35	36	31	32	33	34	35	36	31	32	33	34	NOKTH
3	z	ŧ	6	5	4	3	e	i	6	ş	4	3	
10	П	15	7	8	9	10	11	12	7	e	9	10 AN	.A.
MADERA	. "30" FE	DERAL #	IH ¹⁸	17	16	15	14	13	18	17	16	15	A PA
22	23	24 A	19	20	21	es	23		19 19 19	20	SI	22	Post Han.
27	26	25	30	29	58	27	26.	25	30	29	28	27	
34	379	36	31	35	33	34	35	36	31	32	33 /	34	

SEC. <u>19</u> T	WP. <u>26-S</u> RGE	. <u>35-E</u>
SURVEY	N.M.P.M.	
COUNTY	LEA	
DESCRIPTION	330' FSL &	180' FWL
ELEVATION	3188.4	,
OPERATOR	OXY USA	INC.

SCALE: 1" = 2 MILES

Asel Surveying

P.O. BOX 393 - 310 W. TAYLOR HOBBS, NEW MEXICO - 575-393-9146

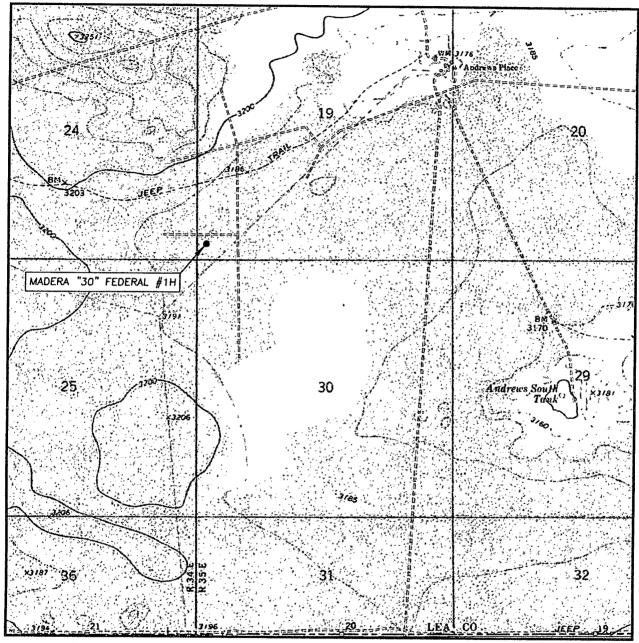
LEASE MADERA "30" FEDERAL #1H

85

DIRECTIONS BEGINNING IN BENNETT GO SOUTHWEST ON COUNTY ROAD #3 FOR 4.6 MILES, TURN RIGHT ON BECKHAM ROAD AND GO WEST FOR 5.4 MILES, TURN RIGHT AND GO NORTHWEST/WEST FOR 4.4 MILES, TURN LEFT AND GO SOUTH FOR 0.4 MILES, TURN RIGHT AND GO WEST FOR 0.1 MILES, TURN LEFT ON PROPOSED ROAD AND GO SOUTH FOR 16.6 FEET TO LOCATION.



LOCATION VERIFICATION MAP



SCALE: 1" = 2000'

CONTOUR INTERVAL: 10'

SEC. <u>19</u> TWP. <u>26-S</u> RGE. <u>35-E</u> SURVEY______N.M.P.M.

COUNTY_____LEA

DESCRIPTION 330' FSL & 180' FWL

ELEVATION 3188.4'

OPERATOR OXY USA INC.

LEASE MADERA "30" FEDERAL #1H

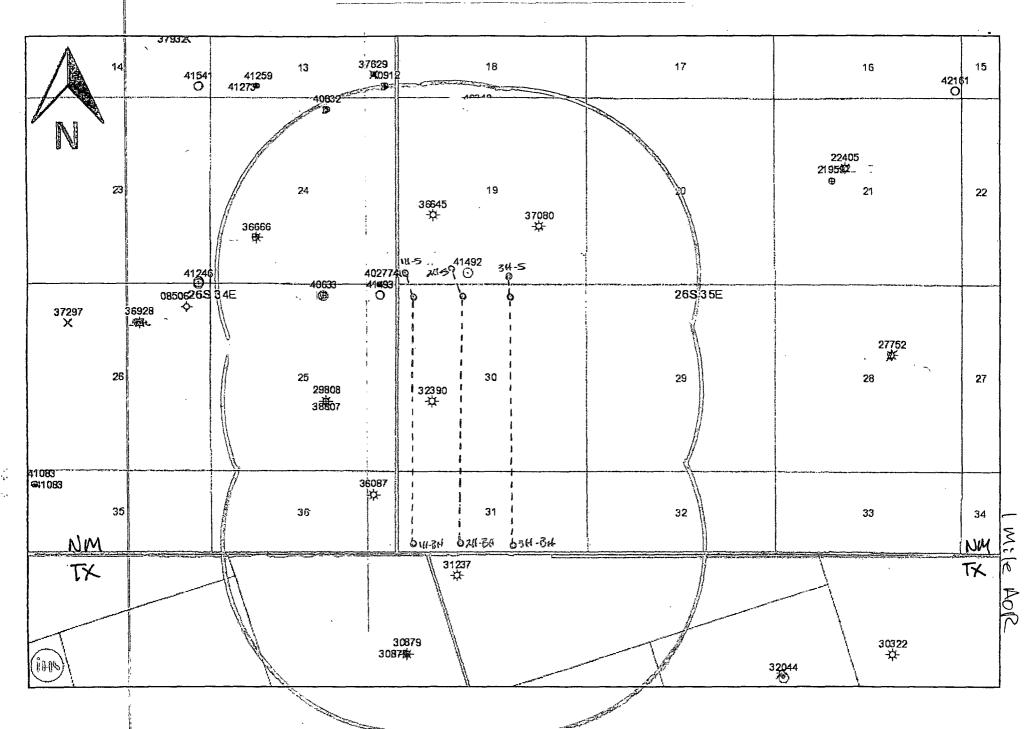
U.S.G.S. TOPOGRAPHIC MAP ANDREWS PLACE, N.M.

Asel Surveying


P.O. BOX 393 - 310 W. TAYLOR HOBBS, NEW MEXICO - 575-393-9146







Madera 30 Federal - 9 sec AOR



		BLM 95ec	- -
		88	
			16
T26S R34E			
	T26S R35E		
		runnunuu s	
0		32	
36		32	

Canadas Acodie Shear Matedial File pips Suriace/Durical Suriace Notes Will followna vroad Casteo Wadiaja Sore Laitan Madera 30 Fed CAH enset de les medall

Howline Route