District I 1625 N. French Dr., Hobbs, NM 88240 Phone: (575) 393-6161 Fax: (575) 393-0720 District II 811 S. First St., Artesia, NM 88210 Phone: (575) 748-1283 Fax: (575) 748-9720 District III 1000 Rio Brazos Road, Aztec, NM 87410 Phone: (505) 334-6178 Fax: (505) 334-6170 District IV 1220 S. St. Francis Dr., Sante Fe, NM 87505 Phone: (505) 476-3460 Fax: (505) 476-3462	Energy, Minera D OIL CONSEI 1220 Sou Sante	of New Mexico als & Natural Resources Department RVATION DIVISION of 1 6 205 of 1 6 205 of 1 6 205 of 1 6 205 received ACREAGE DEDICATION PLAT	AMENDED REPORT
¹ API Number	² Pool Code	³ Pool Name	
30-025- 42877	97900	Red Hills; Upper Bone Sprin	lg Shale

1

²Dedicated Acres

160.00


13 Joint or Infill

¹⁴Consolidation Code

*Property Co 3/57		⁵ Property Name STREETCAR 15 FED ⁸ Operator Name EOG RESOURCES, INC.					Well Number #2H		
70GRID No.								⁹ Elevation 3370'	
					¹⁰ Surface Loc	ation	10000	Sector March	
UL or lot no. M	Section 15	Township 25-S	Range 33–E	Lot Idn	Feet from the 250'	North/South line SOUTH	Feet from the 560'	East/West line WEST	County LEA
UL or lot no.	Section	Township	Range	Lot Idn	Feet from the 230'	North/South line	Feet from the 885'	East/West line	County

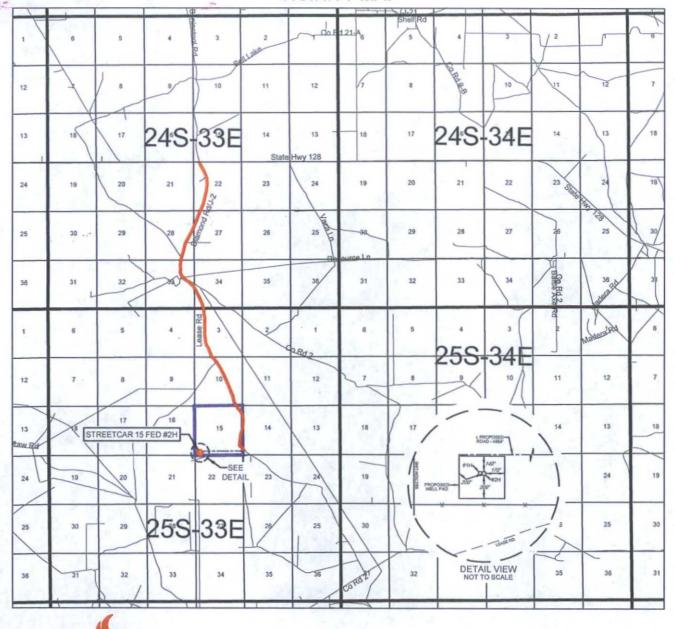
No allowable will be assigned to this completion until all interests have been consolidated or a non-standard unit has been approved by the division.

⁵Order No.



OCT 1 9 2015

EXHIBIT 2



eog resources, inc.

STREETCAR 15 FED #2H

CECTION	15	THUD	25.9	DOF	33 E	CUDVEV	NMDM
SECTION _ COUNTY	15		25-S EA	-	33-E STATE	SURVEY	N.M.P.M.
DESCRIPTION			250' F	SL & 560	FWL		

DESCRIPTION _____2


DISTANCE & DIRECTION

LEASE NAME & WELL NO .:

FROM INT. OF NM-18 N & NM-128, GO WEST ON NM-128 W ±23.9 MILES. THENCE SOUTH (LEFT) ON DIAMOND RD./J-2 ±2.5 MILES, THENCE SOUTHEAST (LEFT) ON CR. 2 ±0.2 MILE, THENCE SOUTH (RIGHT) ON LEASE RD. ±2.8 MILES, THENCE SOUTH (RIGHT) ±305 FEET ON LEASE RD., THENCE WEST (RIGHT) ON PROPOSED RD. 4964 FEET TO A POINT NORTH OF THE LOCATION.

THIS EASEMENT/SERVITUDE LOCATION SHOWN HEREON HAS BEEN SURVEYED ON THE GROUND UNDER MY SUPERVISION AND PREPARED ACCORDING TO THE EVIDENCE FOUND AT THE TIME OF SURVEY, AND DATA PROVIDED BY EOG RESOURCES, INC. THIS CERTIFICATION IS MADE AND LIMITED TO THOSE PERSONS OR ENTITIES SHOWN ON THE FACE OF THIS PLAT AND IS NON-TRANSFERABLE. THIS SURVEY IS CERTIFIED FOR THIS TRANSACTION ONLY.

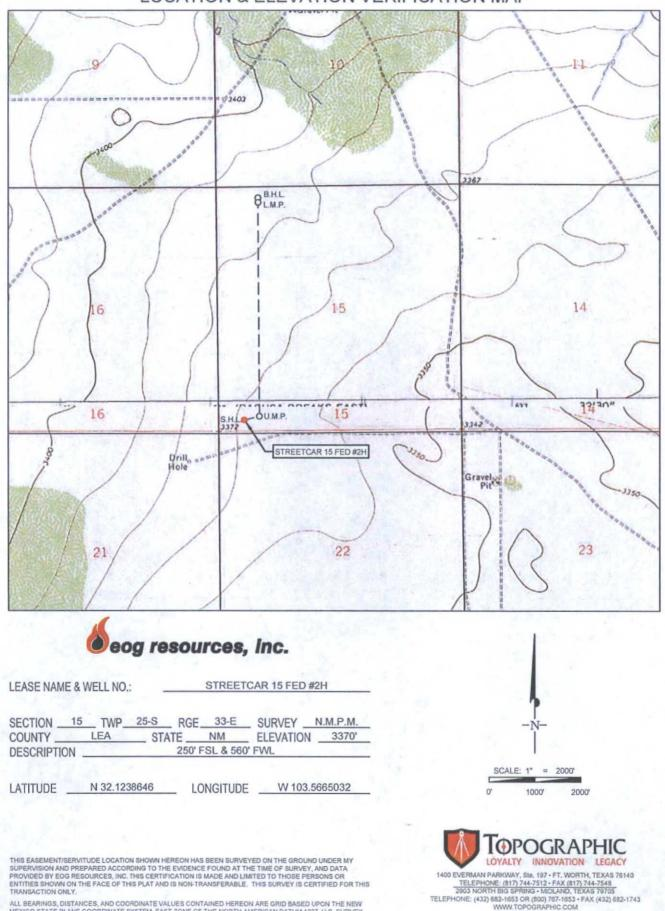
ALL BEARINGS, DISTANCES, AND COORDINATE VALUES CONTAINED HEREON ARE GRID BASED UPON THE NEW MEXICO STATE PLANE COORDINATE SYSTEM, EAST ZONE OF THE NORTH AMERICAN DATUM 1927, U.S. SURVEY FEET.



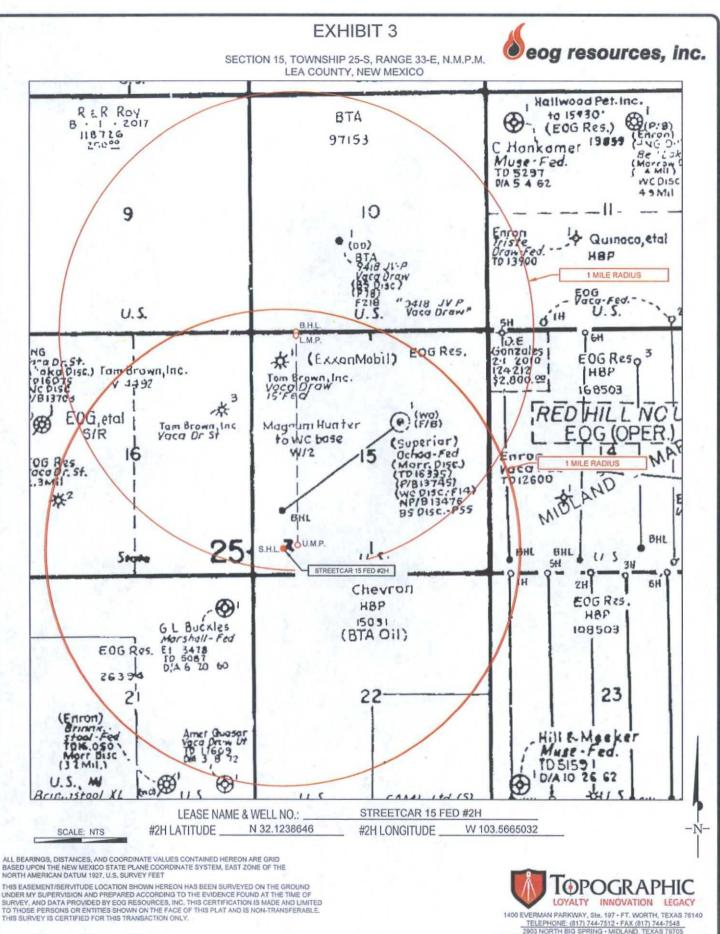


SISURVEYEOG_MIDLANDISTREETCAR_15_FEDIFINAL_PRODUCTSILO_STREETCAR15FED_2H.DWG 1/9/2015 10:28:16 AM svillagrana



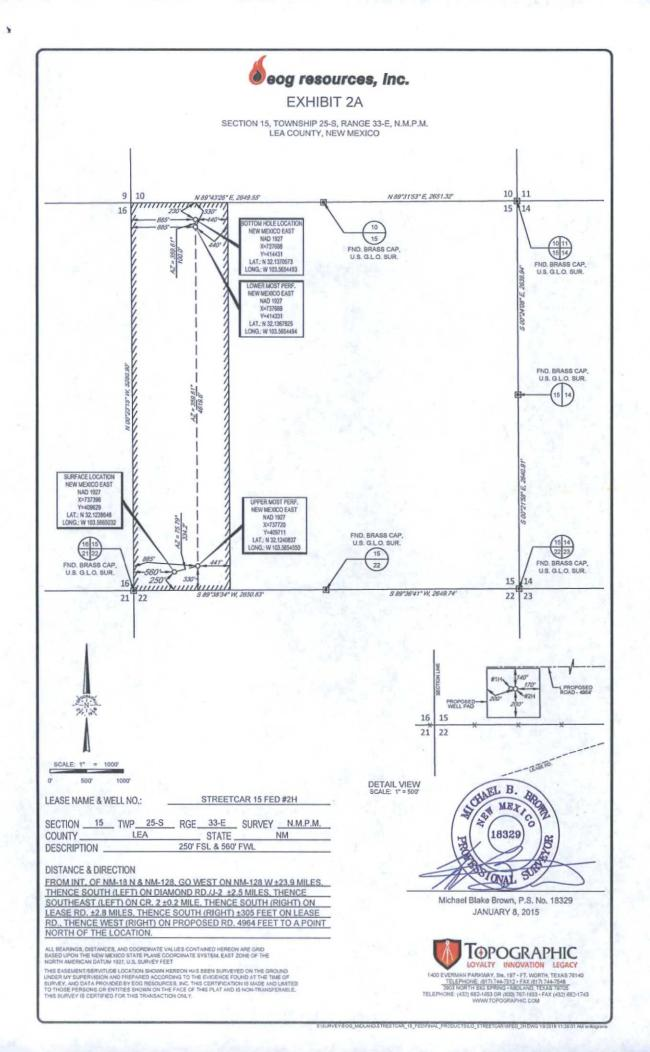


ALL BEARINGS, DISTANCES, AND COORDINATE VALUES CONTAINED HEREON ARE GRID BASED UPON THE NEW MEXICO STATE PLANE COORDINATE SYSTEM, EAST ZONE OF THE NORTH AMERICAN DATUM 1927, U.S. SURVEY FEET.



2903 NORTH BIG SPRING • MIDLAND, TEXAS 79705 TELEPHONE: (432) 682-1653 OR (800) 767-1653 • FAX (432) 682-1743 WWW.TOPOGRAPHIC.COM

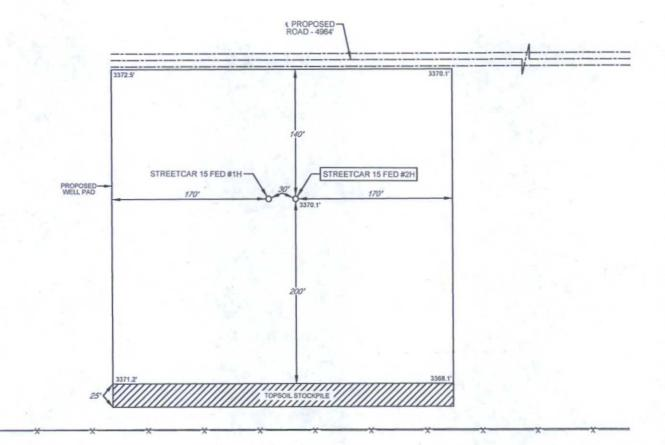
S.SURVEYLEOG MIDLANDISTREETCAR_15_FEDIFINAL_PRODUCTSILO_STREETCAR15FED_2H.DWG 19/2015 10/20157 AM evillagona





SECTION 15, TOWNSHIP 25-S, RANGE 33-E, N.M.P.M. LEA COUNTY, NEW MEXICO

DETAIL VIEW SCALE: 1" = 100"





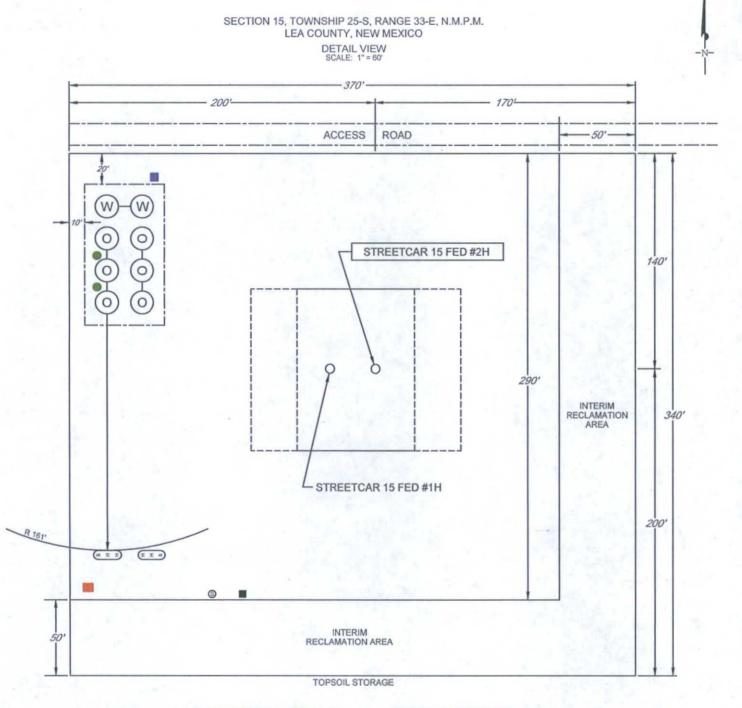
1400 EVERMAN PARKWAY, Sie. 197 • FT. WORTH, TEXAS 76140 TELEPHONE: (817) 744-7512 • FAX (817) 744-7548 2003 NORTH BIG SPRING • MIDLAND, TEXAS 76705 TELEPHONE: (432) 682-1653 OR (800) 787-1633 • FAX (432) 682-1743 WWW.TOPOGRAPHIC.COM

ALL BEARINGS, DISTANCES, AND COORDINATE VALUES CONTAINED HEREON ARE GRID BASED UPON THE NEW MEXICO STATE PLANE COORDINATE SYSTEM, EAST ZONE OF THE NORTH AMERICAN DATUM 1927, U.S. SURVEY FEET

THIS PROPOSED PAD SITE LOCATION SHOWN HEREON HAS BEEN SURVEYED ON THE GROUND UNDER MY SUPERVISION AND PREPARED ACCORDING TO THE EVIDENCE FOUND AT THE TIME OF SURVEY. AND DATA PROVIDED BY EOG RESOURCES, INC. THIS CERTIFICATION IS MADE AND LIMITED TO THOSE PERSONS OR ENTITIES SHOWN ON THE FACE OF THIS PLAT AND IS NON-TRANSFERABLE. THIS SURVEY IS CERTIFIED FOR THIS TRANSACTION ONLY.

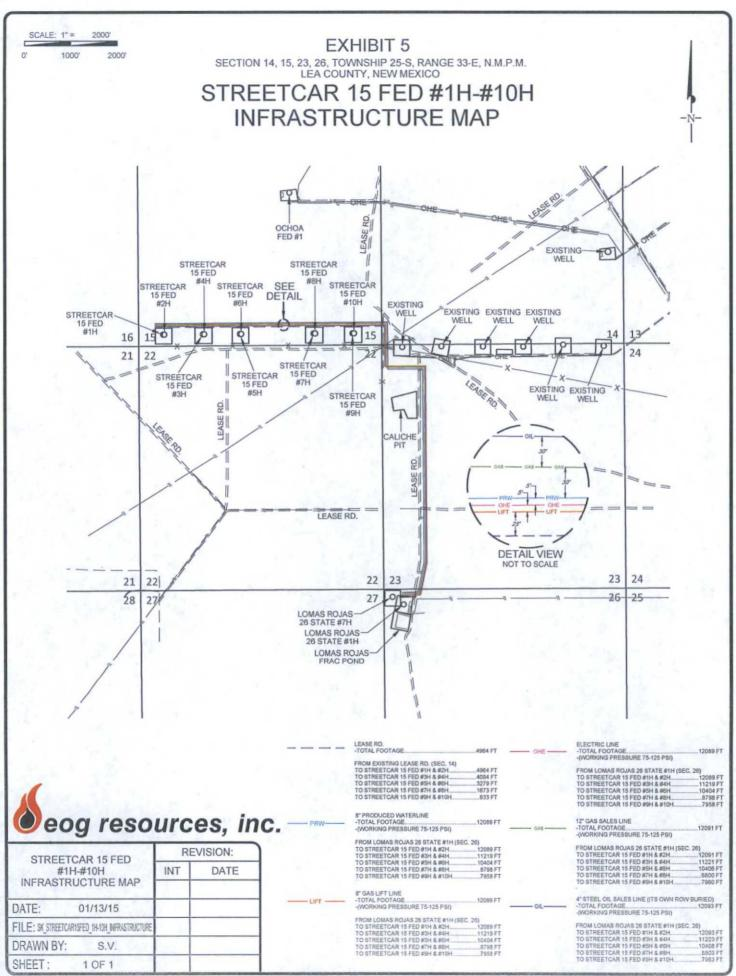
EXHIBIT 2C

RECLAMATION AND FACILITY DIAGRAM - PRODUCTION FACILITIES DIAGRAM



LEASE NAME & WELL NO.: _______ STREETCAR 15 FED #2H #2H LATITUDE _____ N 32.1238646 _____ #2H LONGITUDE _____ W 103.5665032





Y.SURVEYEOG_MIDIANDISTREETCAR_15_FEDIFINAL_PRODUCTSISKETCHTSK_STREETCAR15FED_1H-10H_INFRASTRUCTURE.DWG_1/2012015.8:22:38 AM_/IDINV88