District I

 1625 N. French Dr., Hobbs, NM 88240

 Phone: (575) 393-6161 Fax: (575) 393-0720

 District II

 811 S. First St., Artesia, NM 88210

 Phone: (575) 748-1283 Fax: (575) 748-9720

 District III

 1000 Rio Brazos Road, Aztec, NM 87410

 Phone: (505) 334-6178 Fax: (505) 334-6170

 District IV

 1220 S. St. Francis Dr., Sante Fe, NM 87505

 Phone: (505) 476-3460 Fax: (505) 476-3462

Energy, Minerals & Natural Resources OIL CONSERVATION DIVISION OCT 19 2015 1220 South St. Francis Dr. Sante Fe, NM 87505

FORM C-102

Revised August 1, 2011

Submit one copy to appropriate **District Office**

RECEIVED

AMENDED REPORT

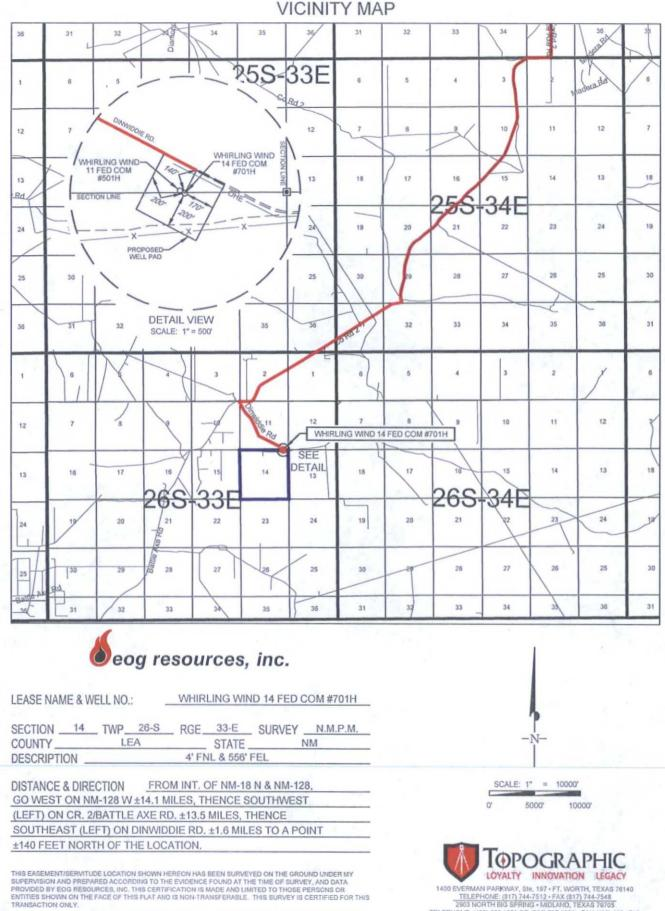
		W	ELL LO	CATION	AND ACRE	AGE DEDICA	TION PLAT	1		
¹ API Number				² Pool Code		³ Pool Name				
30-025-42886			98094	•	WC-	WC-025 G-09 S253336D; Upper Wolfcamp				
⁴ Property Code 39955		⁵ Property Name WHIRLING WIND 14 FED COM							⁶ Well Number #701H	
⁷ OGRID No. 7377		⁸ Operator Name EOG RESOURCES, INC.							⁹ Elevation 3340'	
					¹⁰ Surface Loc	cation				
UL or lot no.	Section	Township	Range	Lot Idn	Feet from the	North/South line	Feet from the	East/West line	County	
Α	14	26-S	33-E	-	4'	NORTH	556'	EAST	LEA	
							R		0	
UL or lot no. I	Section 2	Township 26-S	Range 33-E	Lot Idn —	Feet from the 2408'	North/South line	Feet from the 330'	East/West line EAST	LEA	
¹² Dedicated Acres 240.00	¹³ Joint or	Infill ¹⁴ Co	asolidation Code	¹⁵ Order	No.					

No allowable will be assigned to this completion until all interests have been consolidated or a non-standard unit has been approved by the division.

3	X=746237.95 Y=390955.09 330' X=747558.99 Y=390953.39 AZ = 359.58'' 777777 330' BOTTOM HOLE LOCATION NEW MEXICO EAST NAD 1927 330' 330' X=747231 30' 330' Y=390731 LAT: N 32.0717220 X=747231 LONG: W 103.5351908 X=747231 X=747231 Z X=747231 X=747231	ST Atan Way 6/12/15 Signature Date
10	11 x=747578.05	Printed Name
	PROJUCING AREA 330', X=747597.89 Y=3858884.32	E-mail Address ¹⁸ SURVEYOR CERTIFICATION I hereby certify that the well location shown on this plat was plotted from field notes of actual surveys made by me or under my supervision, and that the
	UPPER MOST PERF. NEW MEXICO EAST X=747285 Y=383372 LAT.: N 32.0514929 LONG: W 103.5351913	same is true to the best of my belief.
10	11 SURFACE LOCATION Y=38308.05 Y=38308.05	18329
15	14 NAD 1927 X=747061 Y=383037 LAT:: N 32.0505754 LONG:: W 103.5359207	Certificate Number

S\SURVEY\E0G_MIDLAND\WHIRLING_WIND_14_FED_COM/FINAL_PRODUCTS\L0_WHIRLINGWIND14FEDCOM_701H_REV4.DWG 5/8/2015 10:05:34 AM ccaston

2040



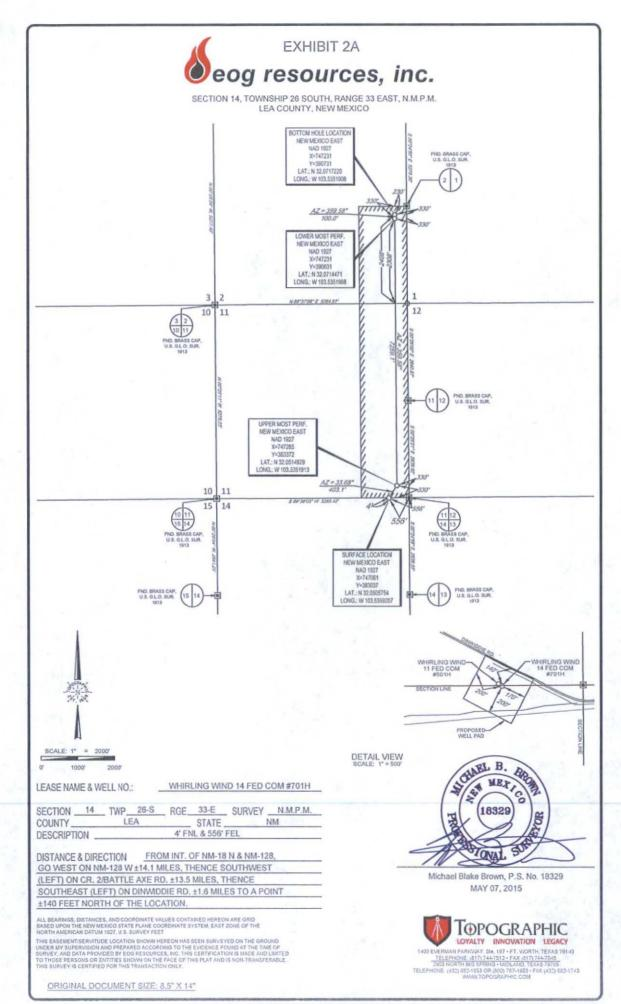
ALL BEARINGS, DISTANCES, AND COORDINATE VALUES CONTAINED HEREON ARE GRID BASED UPON THE NEW MEXICO STATE PLANE COORDINATE SYSTEM, EAST ZONE OF THE NORTH AMERICAN DATUM 1927, U.S. SURVEY FEET.

EXHIBIT 2

SISURVEYIEOG_MIDLAND/WHIRLING_WIND_14_FED_COM/FINAL_PRODUCTS/LO_WHRLING/WIND14FEDCOM_701H_REV4.DWB 5/2/2015 9:57:51 AM mlewin

TELEPHONE: (432) 682-1853 OR (800) 767-1653 + FAX (432) 682-1743 WWW.TOPOGRAPHIC.COM

٩



۲

^{5.} SURVEY EGG_MIDLAND WHIRLING_WIND_14_FED_COMFINAL_PRODUCT31.0_WHIRLINGWIND14FEDCOM_T01H_REV4.DWG353201510.07.04 AM sea

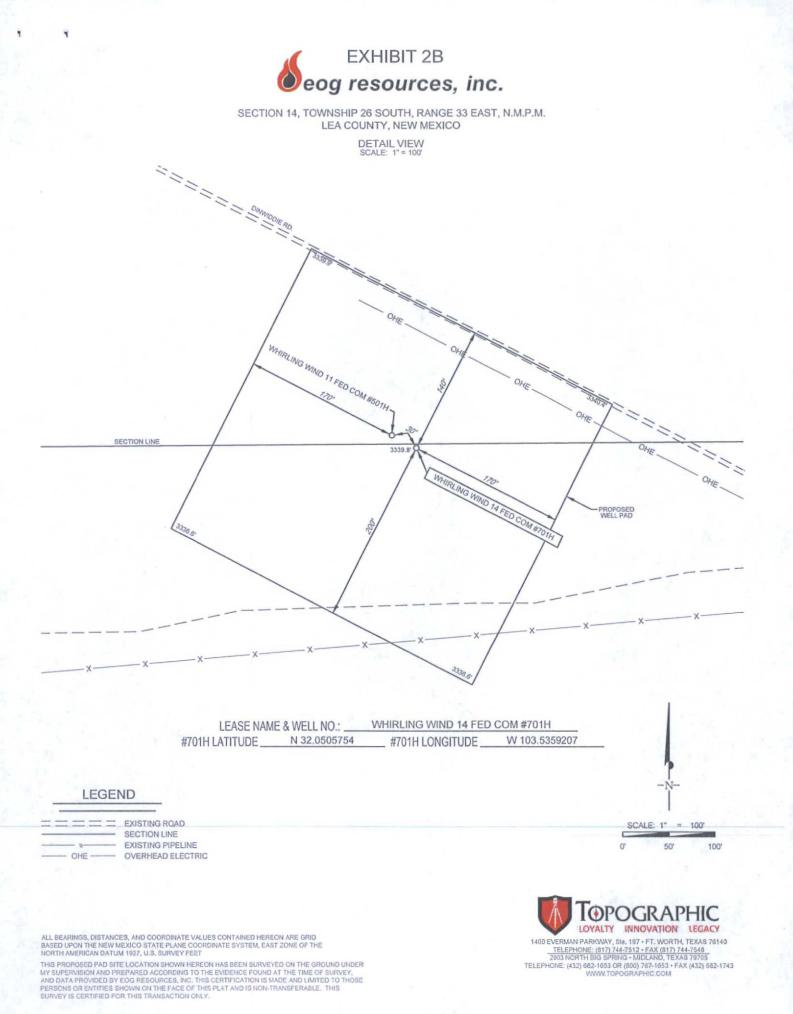
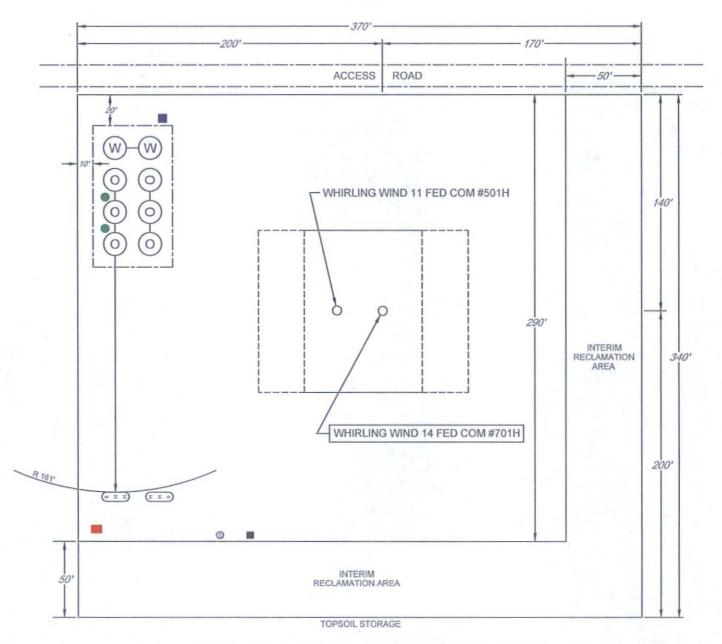


EXHIBIT 2C

RECLAMATION AND FACILITY DIAGRAM - PRODUCTION FACILITIES DIAGRAM

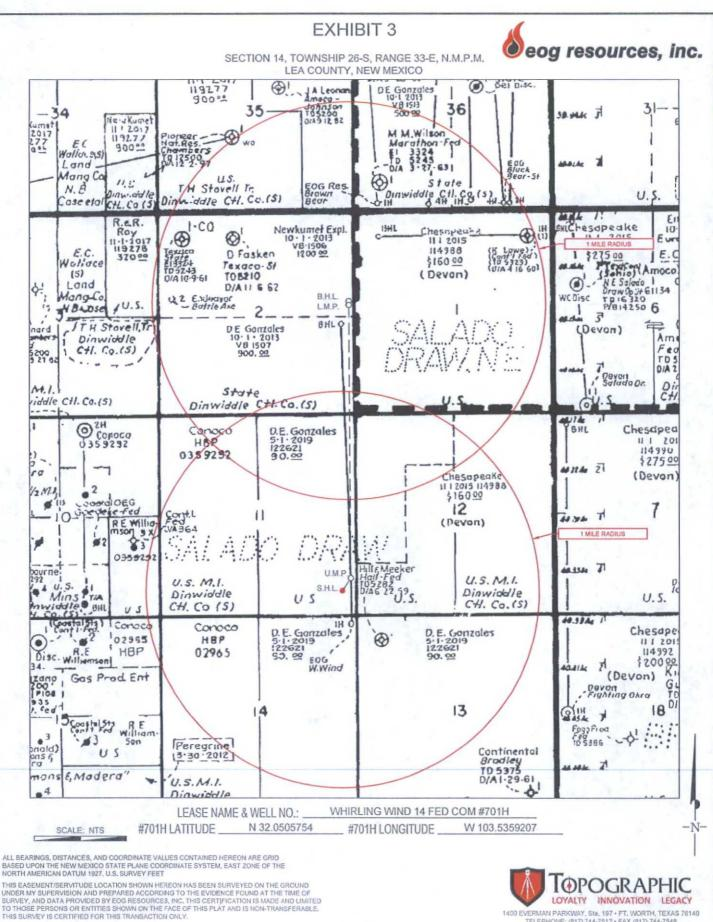
SECTION 14, TOWNSHIP 26 SOUTH, RANGE 33 EAST, N.M.P.M. LEA COUNTY, NEW MEXICO DETAIL VIEW SCALE: 1" = 60'



LEASE NAME & WELL NO.: WHIRLING WIND 14 FED COM #701H #701H LATITUDE ____N 32.0505754 ____ #701H LONGITUDE ____W 103.5359207

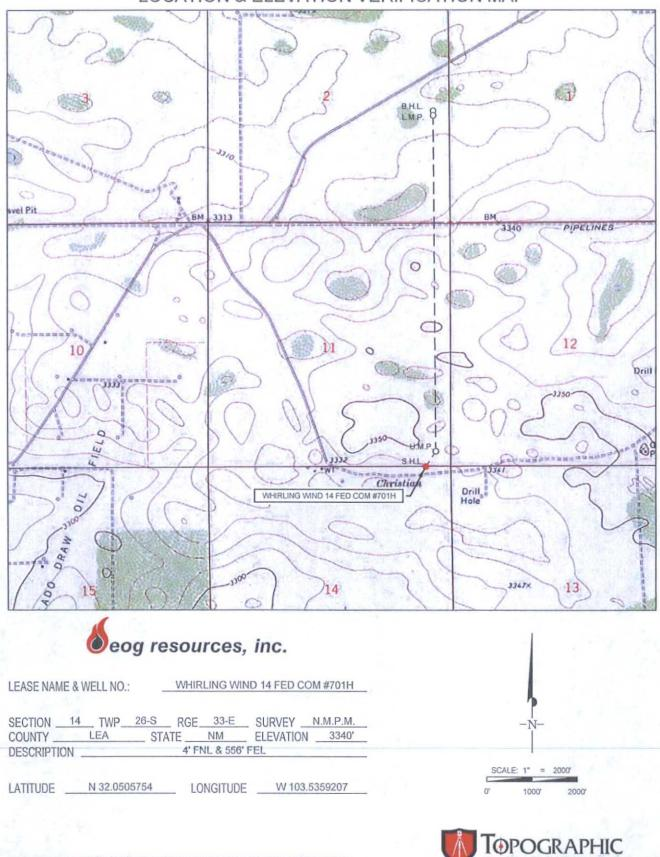


l.



*

1400 EVERMAR PARKWAT, SIG. 197 + FL, WORTH, TEXAS 76140 <u>TELEPHONE:</u> (61) 744-7512 • FAX (617) 744-7548 2903 NORTH BIG SPRING • MIDLAND, TEXAS 76705 TELEPHONE: (42) 682-1553 OR (600) 767-1653 • FAX (432) 682-1743 WWW DPORGRAPHIC COM




LOCATION & ELEVATION VERIFICATION MAP

THIS EASEMENT/SERVITUDE LOCATION SHOWN HEREON HAS BEEN SURVEYED ON THE GROUND UNDER MY SUPERVISION AND PREPARED ACCORDING TO THE EVIDENCE FOUND AT THE TIME OF SURVEY, AND DATA PROVIDED BY EGG RESOURCES, INC. THIS CERTIFICATION IS MADE AND LIMITED TO THOSE PERSONS OR ENTITIES SHOWN ON THE FACE OF THIS PLAT AND IS NON-TRANSFERABLE. THIS SURVEY IS CERTIFIED FOR THIS TRANSACTION ONLY.

ALL BEARINGS, DISTANCES, AND COORDINATE VALUES CONTAINED HEREON ARE GRID BASED UPON THE NEW MEXICO STATE PLANE COORDINATE SYSTEM, EAST ZONE OF THE NORTH AMERICAN DATUM 1927, U.S. SURVEY FEET.

LOYALTY INNOVATION LEGACY 1400 EVERMAN PARKWAY, Sin, 197 • FT, WORTH, TEXAS 76140 TELEPHONE: (817) 744-7512 • FAX (817) 744-7548 2903 NORTH BIG SPRING • MIDLAND, TEXAS 78705 TELEPHONE: (432) 682-1653 OR (800) 787-1653 • FAX (432) 682-1743 WWW.TOPOGRAPHIC COM



3

S ISURVEY EOG_MIDLANDINHIRLING_WIND_14_FED_COMFINAL_PRODUCTSISKETCHISK_WHIRLING_WIND_FED_COM_INTRASTRUCTURE_UAP_REVI.DVG_53001514843 PM_mbula