District I
1625 N. French Dr., Hobbs, NM 88240
Phone: (575) 393-6161 Fax: (575) 393-0720
District II
811 S. First St., Artesia, NM 88210
Phone: (575) 748-1283 Fax: (575) 748-9720
District III
1000 Rio Brazos Road, Aztec, NM 87410
Phone: (505) 334-6178 Fax: (505) 334-6170
District IV
1220 S. St. Francis Dr., Sante Fe, NM 87505
Phone: (505) 476-3460 Fax: (505) 476-3462

State of New Mexico
Energy, Minerals & Natural Resources
Department
OIL CONSERVATION DIVISION
1220 South St. Francis Dr.
Sante Fe, NM 87505

HOBBS OCT

FORM C-102

OCT 1 9 2015

Revised August 1, 2011

Submit one copy to appropriate

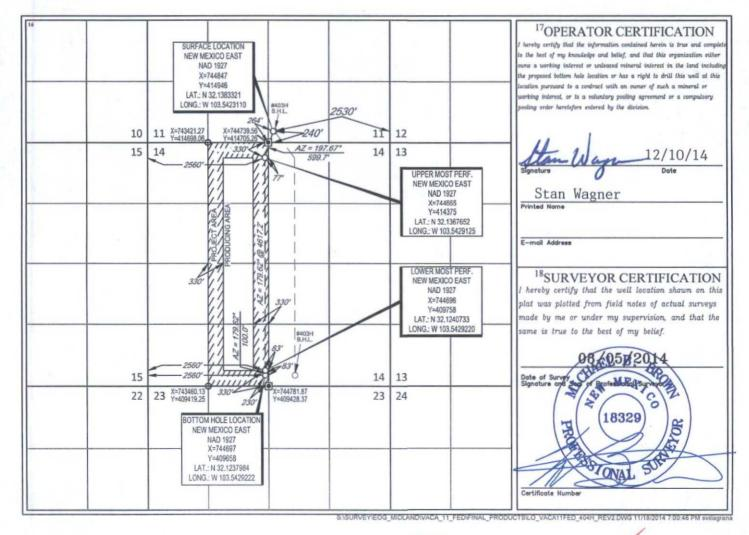
District Office

RECEIVED

AMENDED REPORT

WELL LOCATION AND ACREAGE DEDICATION PLAT API Number 30-025- 4288 51020 Red Hills; Lower Bone Spring <sup>4</sup>Property Code Well Number 40259 VACA 11 FED #404H OGRID No. Operator Name <sup>9</sup>Elevation 3364 7377 EOG RESOURCES, INC. <sup>10</sup>Surface Location East/West line UL or lot no. Township Lot Idn Feet from the North/South lin-Feet from the County 25-S 240' SOUTH 2530' LEA 0 11 33-E EAST North/South line Feet from the East/West lin UL or lot no. Lot Ide Feet from the Section Township Range 25-S 230' SOUTH 2560 WEST LEA N 14 33-E 12 Dedicated Acres Joint or Infill <sup>4</sup>Consolidation Code Order No. 160.00

No allowable will be assigned to this completion until all interests have been consolidated or a non-standard unit has been approved by the division.



### VICINITY MAP

VIOLUTI WA										
4 3 2	1	6	5	4	3	ALAKA 2	dof	121-A <sub>6</sub>	5	4
9 / 1,407 64230	12	7	) a	9/	10	11	12	/1	8	Dan Ball Ball
404H 200	PROPOSED WELL PRO	18	17	16	15	14	13 -	18	17	16
1 PROPOSED SECTO	DO TIME			219	33 <b>⊏</b>	State	Hwy 128		245	34F
21	24	19	20	21	DJE 22	23	24	19	20	21
DETAIL VIEW NOT TO SCALE 28 27 26	25	30	29	28	27	26	25 45	-80	29	28
<sup>3</sup> 24S-32	E 36	31 L	32	Diampod Fet	34	35	38	Resource Ln	32	33
4 3 2	1	6	5	4	3	K	1	6	5	4
9 710 11	12	7		9 VACA 11 I	10 FED #404H	- F	12	77	8	*
16 16 14	Cotton Dtaw Ro	>0	17	16	SEE	14	13	18	17	16
255-32	L LIAW RA			25S.	-33F				25S.	-34E-
	\	19	20	21	22	23	24	19	20	21
28 27 26		30	29	28	27	20/	25	30	29	28
33 34 35	36	31	32	33	34	35	36	Balle Ava P	32	33
		1	N		1	1,	1	6	5	4

## Seog resources, inc.

LEASE NAME & WELL NO.:				VACA 11 FED #404H					
SECTION	11	TWP_	25-S	_ RGE_	33-E	SURVEY .	N.M.P.M.		
COUNTY		LEA			STATE.	1	IM		
DESCRIPTION			240' FS						

#### **DISTANCE & DIRECTION**

FROM INT, OF NM-18 N & NM-128, GO WEST ON NM-128 W ±22.0 MILES. THENCE SOUTH (LEFT) ON VACA LN, ±4.4 MILES, THENCE SOUTHEAST (LEFT) ON LEASE RD, ±1.5 MILES, THENCE WEST (RIGHT) ON LEASE RD, ±0.5 MILES, THENCE NORTHWEST (RIGHT) ON LEASE RD, ±0.5 MILES, THENCE NORTH (RIGHT) ON PROPOSED RD, ±352 FEET TO A POINT SOUTH OF THE LOCATION.

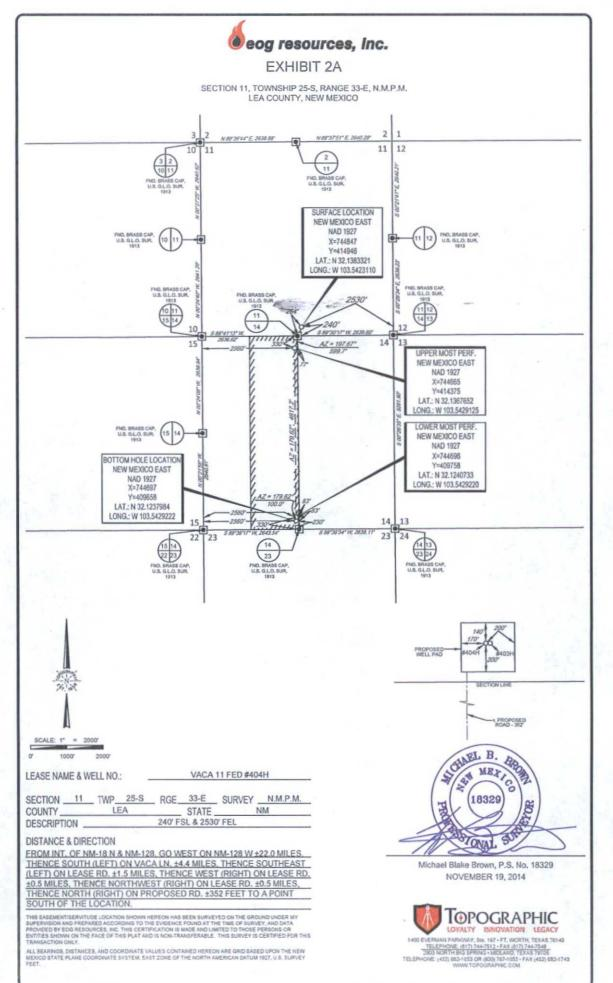
THIS EASEMENT/SERVITUDE LOCATION SHOWN HEREON HAS BEEN SURVEYED ON THE GROUND UNDER MY SUPERVISION AND PREPARED ACCORDING TO THE EVIDENCE FOUND AT THE TIME OF SURVEY, AND DATA PROVIDED BY EGG RESOURCES, INC. THIS CERTIFICATION IS MADE AND LIMITED TO THOSE PERSONS OR ENTITIES SHOWN ON THE FACE OF THIS PLAT AND IS NON-TRANSFERABLE. THIS SURVEY IS CERTIFIED FOR THIS TRANSACTION ONLY.

ALL BEARINGS, DISTANCES, AND COORDINATE VALUES CONTAINED HEREON ARE GRID BASED UPON THE NEW MEXICO STATE PLANE COORDINATE SYSTEM, EAST ZONE OF THE NORTH AMERICAN DATUM 1927, U.S. SURVEY FEET.





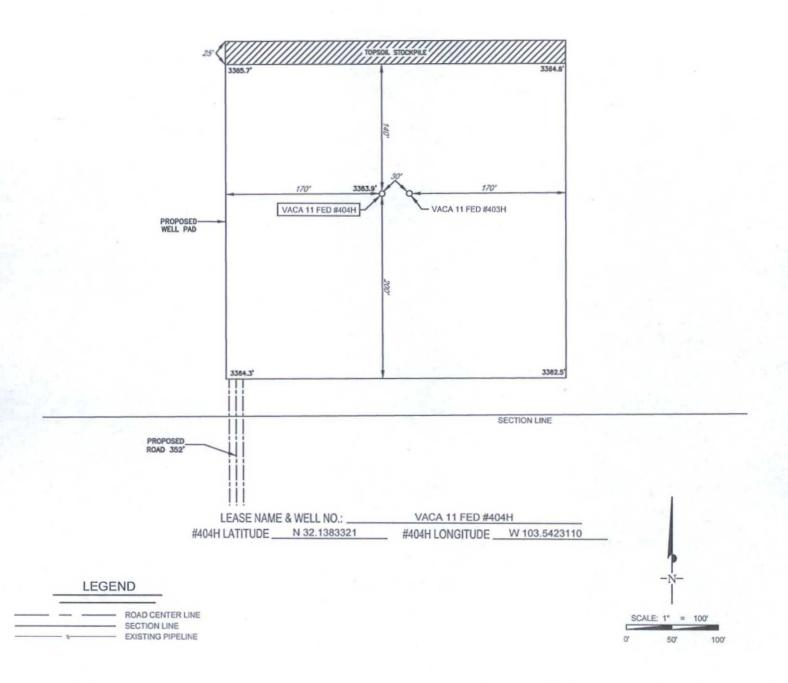
1400 EVERMAN PARKWAY, Ste. 197 • FT, WORTH, TEXAS 76140 TELEPHONE; (817) 744-7512 • FAX (817) 744-7548 2503 NORTH BIG SPRING • MIDLAND, TEXAS 76705 TELEPHONE: (432) 682-1653 OR (800) 767-1653 • FAX (432) 682-1743 WWW.TOPOGRAPHIC.COM





SECTION 11, TOWNSHIP 25-S, RANGE 33-E, N.M.P.M. LEA COUNTY, NEW MEXICO

DETAIL VIEW



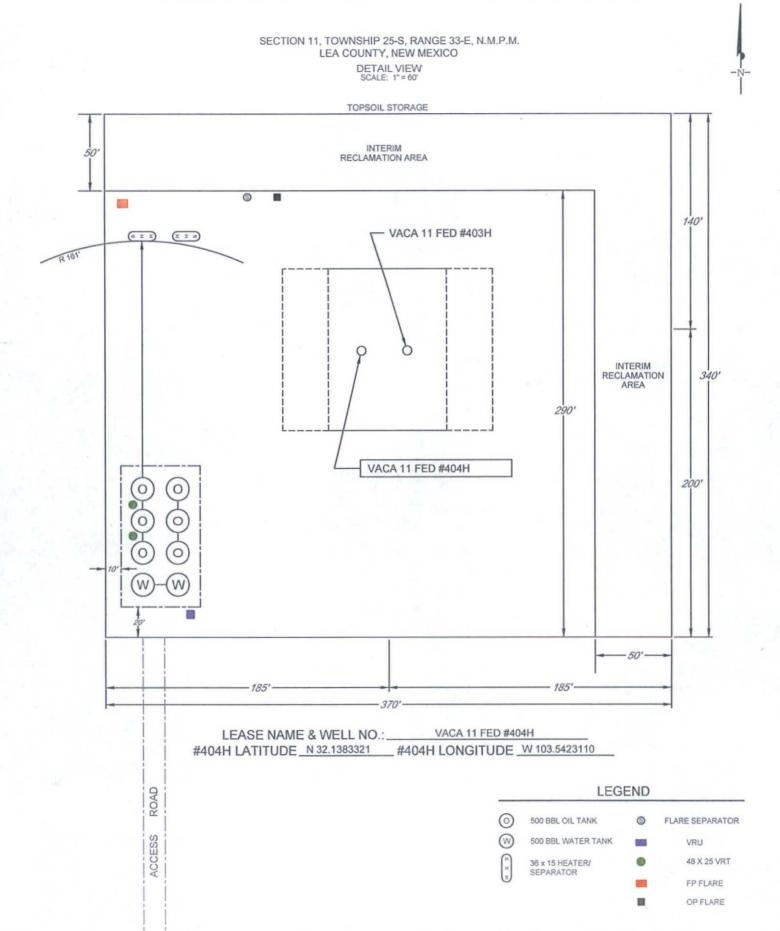
ALL BEARINGS, DISTANCES, AND COORDINATE VALUES CONTAINED HEREON ARE GRID BASED UPON THE NEW MEXICO STATE PLANE COORDINATE SYSTEM, EAST ZONE OF THE NORTH AMERICAN DATUM 1927, U.S. SURVEY FEET

THIS PROPOSED PAD SITE LOCATION SHOWN HEREON HAS BEEN SURVEYED ON THE GROUND UNDER MY SUPERVISION AND PREPARED ACCORDING TO THE EVIDENCE FOUND AT THE TIME OF SURVEY, AND DATA PROVIDED BY EGG RESOURCES, INC. THIS CERTIFICATION IS MADE AND LIMITED TO THOSE PERSONS OR ENTITIES SHOWN ON THE FACE OF THIS PLAT AND IS NON-TRANSFERABLE. THIS SURVEY IS CERTIFIED FOR THIS TRANSACTION ONLY.



1400 EVERMAN PARKWAY, Ste. 197 - FT. WORTH, TEXAS 76140
TELEPHONE: (817) 744-7512 - FAX (817) 744-7548
2903 NORTH BIG SPRING - MIDLAND, TEXAS 79705
TELEPHONE: (432) 682-1633 OR (800) 767-7653 - FAX (432) 682-1743
WWW.TOPOGRAPHIC.COM

### EXHIBIT 2C RECLAMATION AND FACILITY DIAGRAM - PRODUCTION FACILITIES DIAGRAM

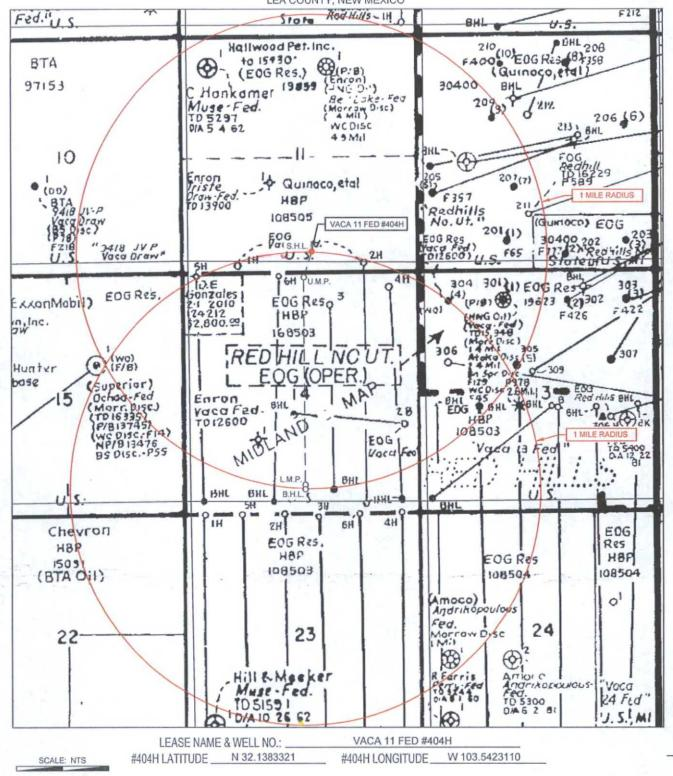


SISURVEYEOG\_MIDLANDIVACA\_11\_FEDIFINAL\_PRODUCTSILO\_VACATIFED\_404H\_REVI.DWG 10/6/2014/3:26/40 PM mismin

#### **EXHIBIT 3**

eog resources, inc.

SECTION 11, TOWNSHIP 25-S, RANGE 33-E, N.M.P.M. LEA COUNTY, NEW MEXICO



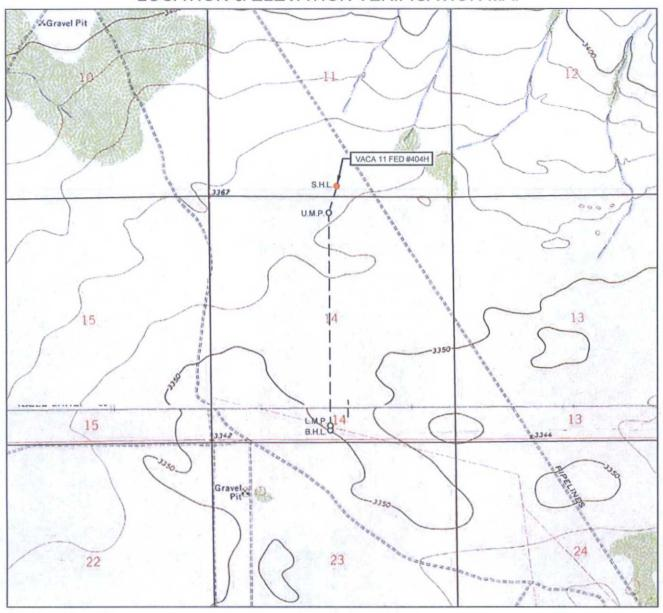
ALL BEARINGS, DISTANCES, AND COORDINATE VALUES CONTAINED HEREON ARE GRID BASED UPON THE NEW MEXICO STATE PLANE COORDINATE SYSTEM, EAST ZONE OF THE NORTH AMERICAN DATUM 1927, U.S. SURVEY FEET.

THIS EASEMENT/SERVITUDE LOCATION SHOWN HEREON HAS BEEN SURVEYED ON THE GROUND UNDER MY SUPERVISION AND PREPARED ACCORDING TO THE EVIDENCE FOUND AT THE TIME OF SURVEY, AND DATA PROVIDED BY EGG RESOURCES, INC. THIS CERTIFICATION IS MADE AND LIMITED TO THOSE PERSONS OR ENTITIES SHOWN ON THE FACE OF THIS PLAT AND IS NON-TRANSFERABLE. THIS SURVEY IS CERTIFIED FOR THIS TRANSACTION ONLY.



1400 EVERMAN PARKWAY, SIe. 197 - FT. WORTH, TEXAS 76140
TELEPHONE: (817) 744-7512 - FAX (817) 744-7548
2903 NORTH BIG SPRING - MIDLAND, TEXAS 79705
TELEPHONE: (432) 682-1653 OR (800) 767-1653 - FAX (432) 682-1743
WWW.TOPOGRAPHIC.COM

#### LOCATION & ELEVATION VERIFICATION MAP



## Seog resources, inc.

 LEASE NAME & WELL NO.:
 VACA 11 FED #404H

 SECTION \_\_11 \_ TWP \_\_25-S \_\_ RGE \_\_33-E \_\_ SURVEY \_\_N.M.P.M.
 SURVEY \_\_N.M.P.M.

 COUNTY \_\_\_ LEA \_\_\_ STATE \_\_ NM \_\_ ELEVATION \_\_3364'
 DESCRIPTION \_\_\_\_ 240' FSL & 2530' FEL

 LATITUDE \_\_\_ N 32.1383321 \_\_\_ LONGITUDE \_\_\_ W 103.5423110



THIS EASEMENT/SERVITUDE LOCATION SHOWN HEREON HAS BEEN SURVEYED ON THE GROUND UNDER MY SUPERVISION AND PREPARED ACCORDING TO THE EVIDENCE FOUND AT THE TIME OF SURVEY, AND DATA PROVIDED BY EOG RESOURCES, INC. THIS CERTIFICATION IS MADE AND LIMITED TO THOSE PERSONS OR ENTITIES SHOWN ON THE FACE OF THIS PLAT AND IS NON-TRANSFERABLE. THIS SURVEY IS CERTIFIED FOR THIS TRANSACTION ONLY.

ALL BEARINGS, DISTANCES, AND COORDINATE VALUES CONTAINED HEREON ARE GRID BASED UPON THE NEW MEXICO STATE PLANE COORDINATE SYSTEM, EAST ZONE OF THE NORTH AMERICAN DATUM 1927, U.S. SURVEY FEET.



1400 EVERMAN PARKWAY, Ste. 197 • FT, WORTH, TEXAS 78140 TELEPHONE: (817) 744-7512 • FAX (817) 744-7548 2903 NORTH BIG SPRING • MIDLAND, TEXAS 78705 TELEPHONE: (432) 882-1653 OR (800) 767-1653 • FAX (432) 682-1743 WWW.TOPOGRAPHIC.COM

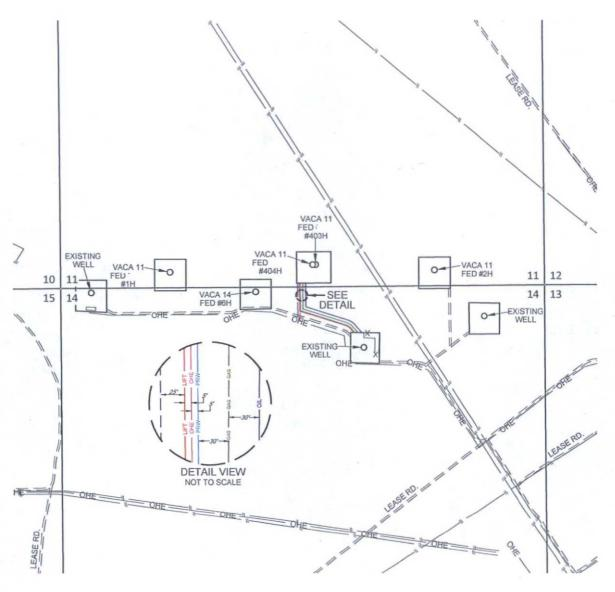


#### **EXHIBIT 5**

SECTION 11, TOWNSHIP 25-S, RANGE 33-E, N.M.P.M. LEA COUNTY, NEW MEXICO

#### VACA 11 FED #403H-#404H **INFRASTRUCTURE MAP**





# eog resources, inc.

VACA 11 FED	REVISION:		
#403H-#404H INFRASTRUCTURE MAP	S.V.	01/12/15	
DATE: 12/18/14			
FILE: SK_VACATIFED_403H-404H_INFRASTRUCTURE_REVI	A		
DRAWN BY: E.A.H.			
SHEET: 1 OF 1			

LEASE RD.	OHE	-(WORKING PRESSURE 75-125 PSI)
FROM LAUNCH PAD RD. TO VACA 11 FED COM #403H & #404H 352 FT		FROM VACA 11 FED COM #403H & #404H TO VACA 14 FED #4H

5" GAS LIFT LINE -(WORKING PRESSURE 75-125 PSI)

FROM VACA 11 FED COM #403H & #404H TO VACA 14 FED #4H

12" GAS SALES LINE -(WORKING PRESSURE 75-125 PSI) FROM VACA 11 FED COM #403H & #404H TO VACA 14 FED #4H..... 409 FT

4" STEEL OIL SALES LINE (ITS OWN ROW BURIED) -(WORKING PRESSURE 75-125 PSI)