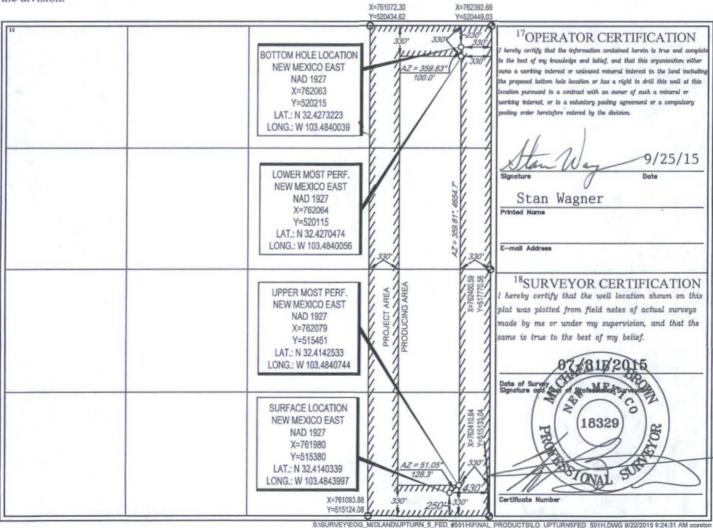
<u>District I</u> 1625 N. French Dr., Hobbs, NM 88240 Phone: (575) 393-6161 Fax: (575) 393-0720 <u>District II</u> 811 S. First St., Artesia, NM 88210 Phone: (575) 748-1283 Fax: (575) 748-9720 District III	State of New Mexico Energy, Minerals & Natural Resources Department	FORM C-102 Revised August 1, 2011 Submit one copy to appropriate District Office		
Dioto Rio Brazos Road, Aztec, NM 87410 Phone: (505) 334-6178 Fax: (505) 334-6170 <u>District IV</u> 1220 S. St. Francis Dr., Sante Fe, NM 87505 Phone: (505) 476-3460 Fax: (505) 476-3462	OIL CONSERVATION DIVISION 1220 South St. Francis Dr. Sante Fe, NM 87505	AMENDED REPORT		

			ELL LO		AND ACRI	EAGE DEDICA			
¹ API Number			² Pool Code		³ Pool Name				
30-025	-429	57	2843	2	Gram	a Ridge; Bon	e Spring,	West	
⁴ Property C	Code				⁵ Property Na				ll Number
3150	673				UPTURN 5	FED		#	501H
OGRID !	No.				⁸ Operator Na	ame			llevation
7377 EOG				G RESOURC	ESOURCES, INC.		3	3606'	
					¹⁰ Surface Lo	cation			1.1
UL or lot no.	Section	Township	Range	Lot Idn	Feet from the	North/South line	Feet from the	East/West line	County
Р	5	22-S	34-E	-	250'	SOUTH	430'	EAST	LEA
UL or lot no.	Section	Township	Range	Lot Idn	Feet from the	North/South line	Feet from the	East/West line	County
A	5	22-S	34-E	-	230'	NORTH	330'	EAST	LEA
² Dedicated Acres	¹³ Joint or I	nfill ¹⁴ Co	nsolidation Code	¹⁵ Order	No.				

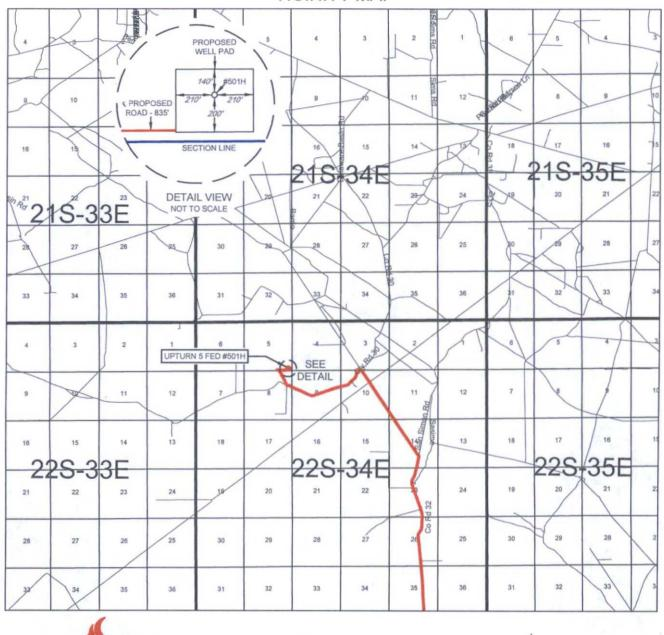
No allowable will be assigned to this completion until all interests have been consolidated or a non-standard unit has been approved by the division.

160.00



NOV 3 0 200

EXHIBIT 2



eog resources, inc.

UPTURN 5 FED #501H

SECTION5		RGE	SURVEY N.M.P.M.		
COUNTY	LEA	STATE	NM		
DESCRIPTION		250' FSL & 430' FEL			


DISTANCE & DIRECTION

LEASE NAME & WELL NO .

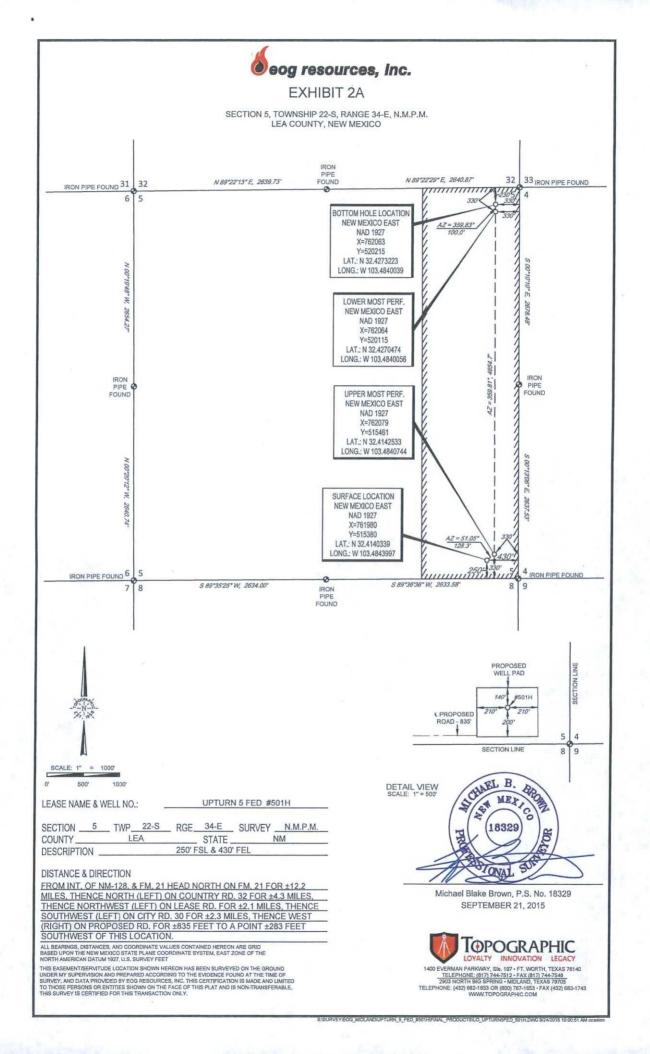
EROM INT, OF NM-128, & FM, 21 HEAD NORTH ON FM, 21 FOR ±12.2 MILES, THENCE NORTH (LEFT) ON COUNTRY RD, 32 FOR ±4.3 MILES, THENCE NORTHWEST (LEFT) ON LEASE RD. FOR ±2.1 MILES, THENCE SOUTHWEST (LEFT) ON CITY RD, 30 FOR ±2.3 MILES, THENCE WEST (RIGHT) ON PROPOSED RD. FOR ±835 FEET TO A POINT ±283 FEET SOUTHWEST OF THIS LOCATION.

THIS EASEMENT/SERVITUDE LOCATION SHOWN HEREON HAS BEEN SURVEYED ON THE GROUND UNDER MY SUPERVISION AND PREPARED ACCORDING TO THE EVIDENCE FOUND AT THE TIME OF SURVEY, AND DATA PROVIDED BY EOG RESOURCES, INC. THIS CERTIFICATION IS MADE AND LIMITED TO THOSE PERSONS OR ENTITIES SHOWN ON THE FACE OF THIS PLAT AND IS NON-TRANSFERABLE. THIS SURVEY IS CERTIFIED FOR THIS TRANSACTION ONLY.

ALL BEARINGS, DISTANCES, AND COORDINATE VALUES CONTAINED HEREON ARE GRID BASED UPON THE NEW MEXICO STATE PLANE COORDINATE SYSTEM, EAST ZONE OF THE NORTH AMERICAN DATUM 1927, U.S. SURVEY FEET.









SECTION 5, TOWNSHIP 22-S, RANGE 34-E, N.M.P.M. LEA COUNTY, NEW MEXICO

> DETAIL VIEW SCALE: 1" = 100'

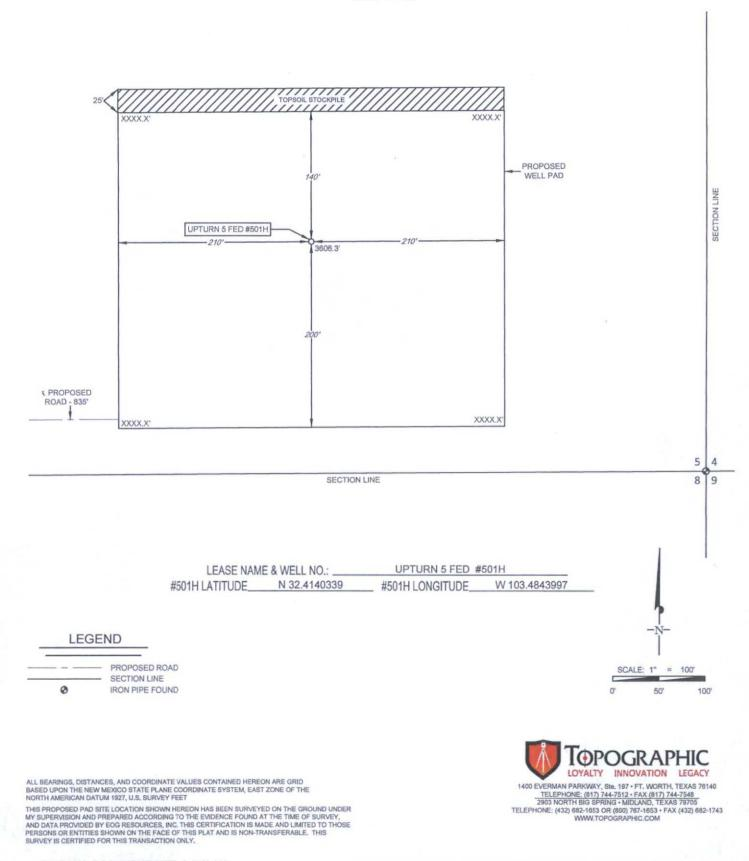
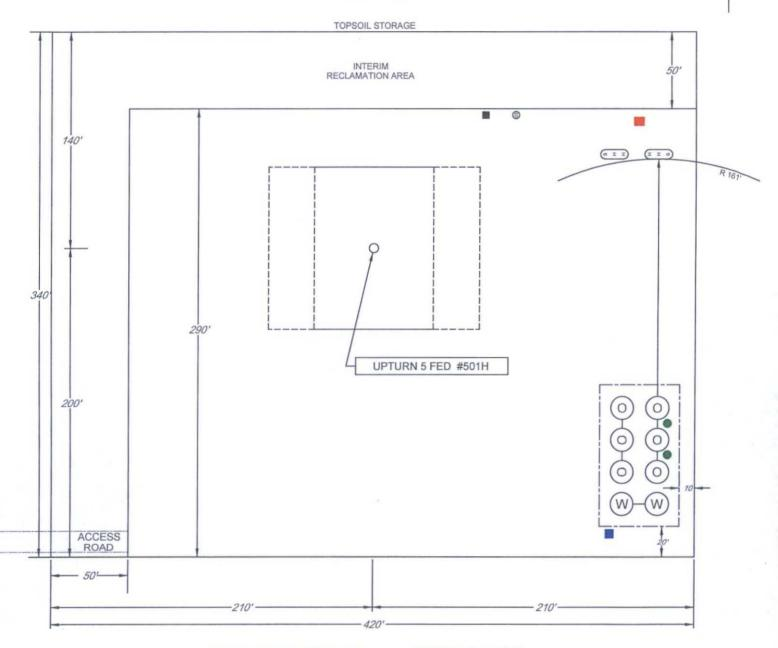


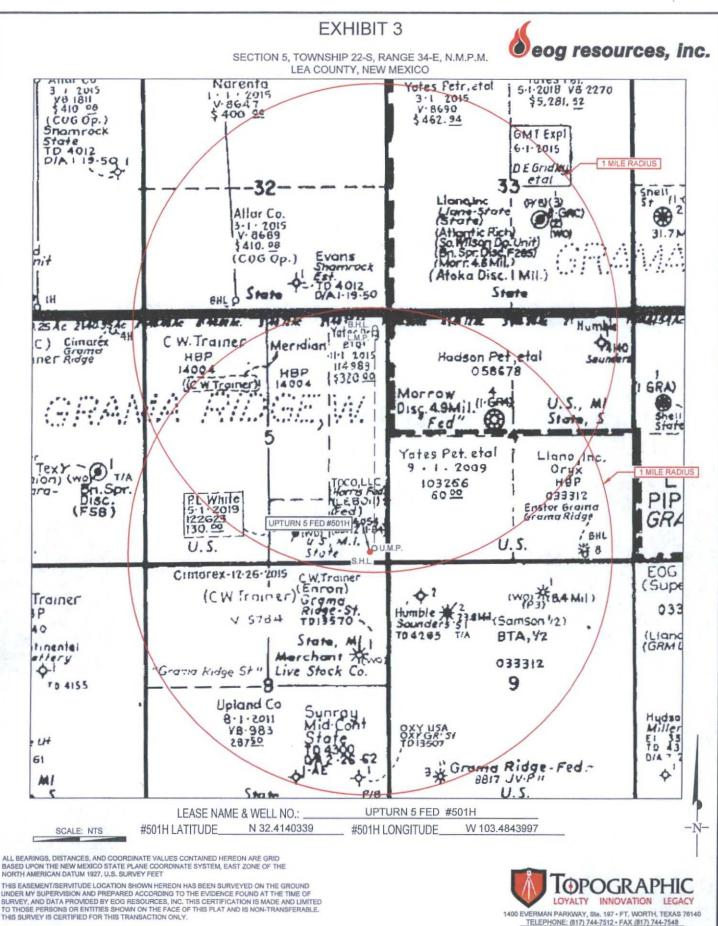
EXHIBIT 2C RECLAMATION AND FACILITY DIAGRAM - PRODUCTION FACILITIES DIAGRAM

SECTION 5, TOWNSHIP 22-S, RANGE 34-E, N.M.P.M. LEA COUNTY, NEW MEXICO DETAIL VIEW SCALE: 1" = 60'



LEASE NAME & WELL NO .: UPTURN 5 FED #501H #501H LATITUDE N 32.4140339 #501H LONGITUDE W 103.4843997

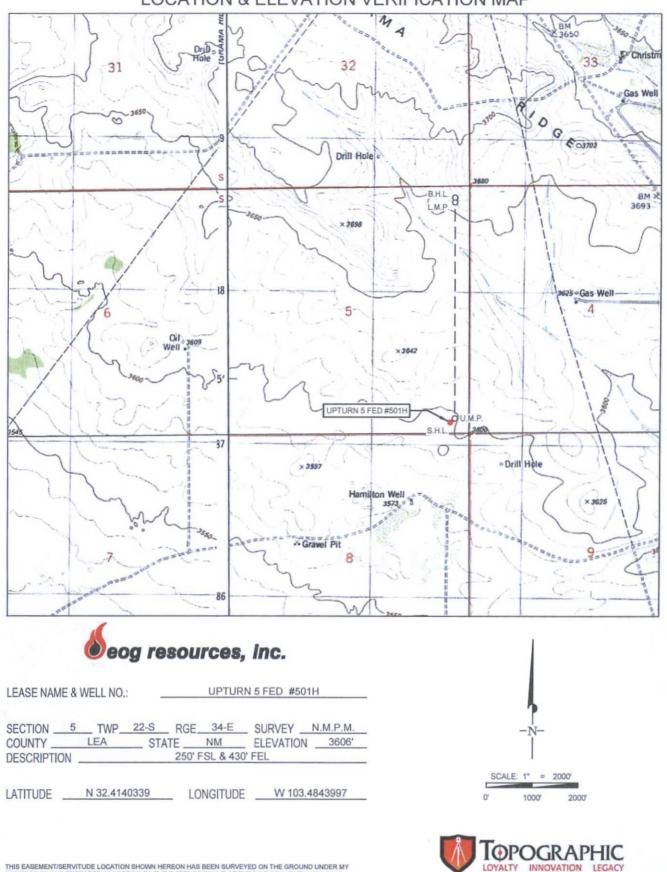




TELEPHONE: (617) 744-7512 FAX (817) 744-7548 2903 NORTH BIG SPRING • MIDLAND, TEXAS 79705 TELEPHONE: (432) 682-1653 OR (900) 767-1653 • FAX (432) 682-1743 WWW.TOPOGRAPHIC.COM

S1SURVEY/EOG_MIDLAND/UPTURN_5_FED_#501H/FINAL_PRODUCTS/LO_UPTURN5FED_501H.DWG 9/22/2015 7:58:04 AM mlewi





THIS EASEMENT/SERVITUDE LOCATION SHOWN HEREON HAS BEEN SURVEYED ON THE GROUND UNDER MY SUPERVISION AND PREPARED ACCORDING TO THE EVIDENCE FOUND AT THE TIME OF SURVEY, AND DATA PROVIDED BY EOG RESOURCES, INC. THIS CERTIFICATION IS MADE AND LIMITED TO THOSE PERSONS OR ENTITIES SHOWN ON THE FACE OF THIS PLAT AND IS NON-TRANSFERABLE. THIS SURVEY IS CERTIFIED FOR THIS TRANSACTION ONLY.

ALL BEARINGS, DISTANCES, AND COORDINATE VALUES CONTAINED HEREON ARE GRID BASED UPON THE NEW MEXICO STATE PLANE COORDINATE SYSTEM, EAST ZONE OF THE NORTH AMERICAN DATUM 1927, U.S. SURVEY FEET. 1400 EVERMAN PARKWAY, Sie. 197 • FT. WORTH, TEXAS 76140 <u>TELEPHONE:</u> (817) 744-7512 • FAX (817) 744-7548 2903 NORTH BIG SPRING • MIDLAND, TEXAS 78765 TELEPHONE: (432) 682-1683 OR (800) 767-1653 • FAX (432) 682-1743 WWW.TOPOGRAPHIC.COM