1625 N. French Dr., Hobbs, NM 88240 Phone: (575) 393-6161 Fax: (575) 393-0720 811 S. First St., Artesia, NM 88210 Phone: (575) 748-1283 Fax: (575) 748-9720 1000 Rio Brazos Road, Aztec, NM 87410 Phone: (505) 334-6178 Fax: (505) 334-6170 1220 S. St. Francis Dr., Sante Fe, NM 87505

Phone: (505) 476-3460 Fax: (505) 476-3462

State of New Mexico

Energy, Minerals & Natural Resources Submit one copy to appropriate

OIL CONSERVATION DIVISION JAN 1 1 2016 RECEIVED

**District Office** 

**FORM C-102** 

1220 South St. Francis Dr. Sante Fe, NM 87505

AMENDED REPORT

WELL LOCATION AND ACREAGE DEDICATION PLAT

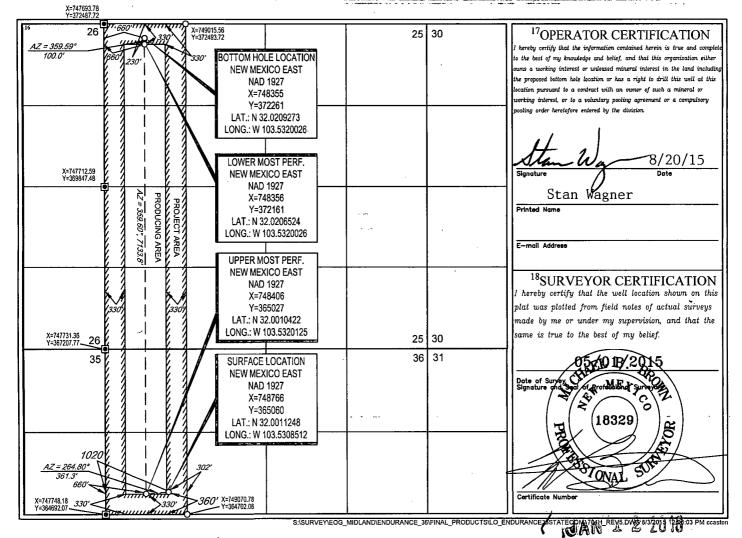
<sup>1</sup> API Number		<sup>2</sup> Pool Code	<sup>3</sup> Pool Name				
30-025- 4	3019	98097	WC-025 G-09 S263327G; Upper Wo	1fcamp			
<sup>4</sup> Property Code		<sup>5</sup> Pr	operty Name	<sup>6</sup> Well Number			
38129	ENDURANCE 36 STATE COM #704H						
OGRID No.		<sup>9</sup> Elevation					
7377		EOG RES	SOURCES, INC.	3334'			

<sup>10</sup>Surface Location

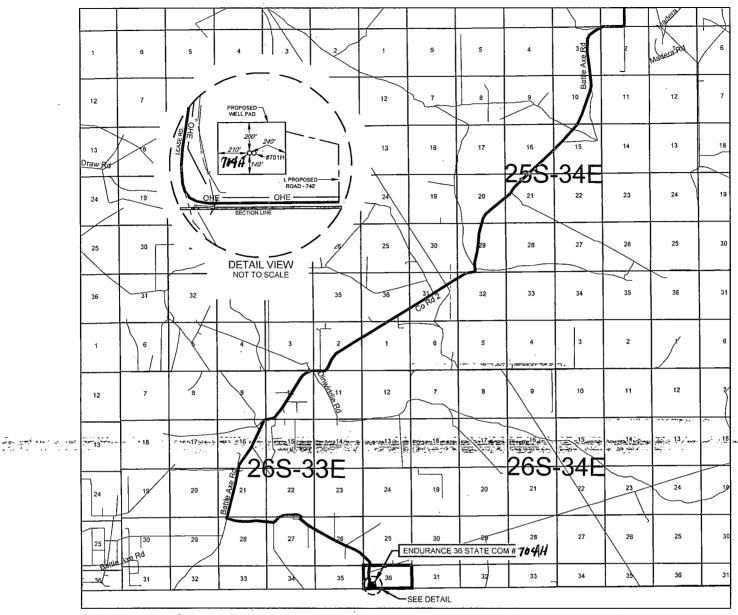
	UL or lot no.	Section	Township	Range	Lot Idn	Feet from the	North/South line	Feet from the	East/West line	County
	E	36	26-S	33-E	4	360'	SOUTH	1020'	WEST	LEA
€.	/ may 749 / Trummar /				<u> </u>	710 3 700 700			<del></del>	

-Claudi		V. The Line	क्ष्या स्टब्स् इ.स.च्या	P-Museum		action/Till		in and distance	a Claim Chris	inisekold ask
	UL or lot no. Section Township			Range	Lot Idn	Feet from the	North/South line	Feet from the	East/West line	County
	D	25	26-S	33-E	-	230'	NORTH	660'	WEST	LEA
	<sup>12</sup> Dedicated Acres	icated Acres 13 Joint or Infill 14 Consolidation Cod				er No.	•	•		
	236.50							Manufacture desired and a second		

No allowable will be assigned to this completion until all interests have been consolidated or a non-standard unit has been approved by the division.



### EXHIBIT 2 VICINITY MAP



# **Seog resources, inc.**

LEASE NAME & WELL NO.: ENDURANCE 36 STATE COM # 704 H

 SECTION
 J 36
 TWP
 26-S
 RGE
 33-E
 SURVEY
 N.M.P.M.

 COUNTY
 LEA
 STATE
 NM

 DESCRIPTION
 360' FSL & 990' FWL

DISTANCE & DIRECTION \_FROM INT. OF NM-18 N & NM-128, GO WEST ON NM-128 W ±14.1 MILES, THENCE SOUTHWEST (LEFT) ON CR, 2 / BATTLE AXE RD. ±17.2 MILES, THENCE EAST (LEFT) ON LEASE RD. ±1.0 MILE, THENCE EAST (LEFT) ON LEASE RD. ±0.2 MILES, THENCE NORTH (LEFT) ON PROPOSED RD. ±740 FEET TO A POINT NORTHEAST OF THE LOCATION.

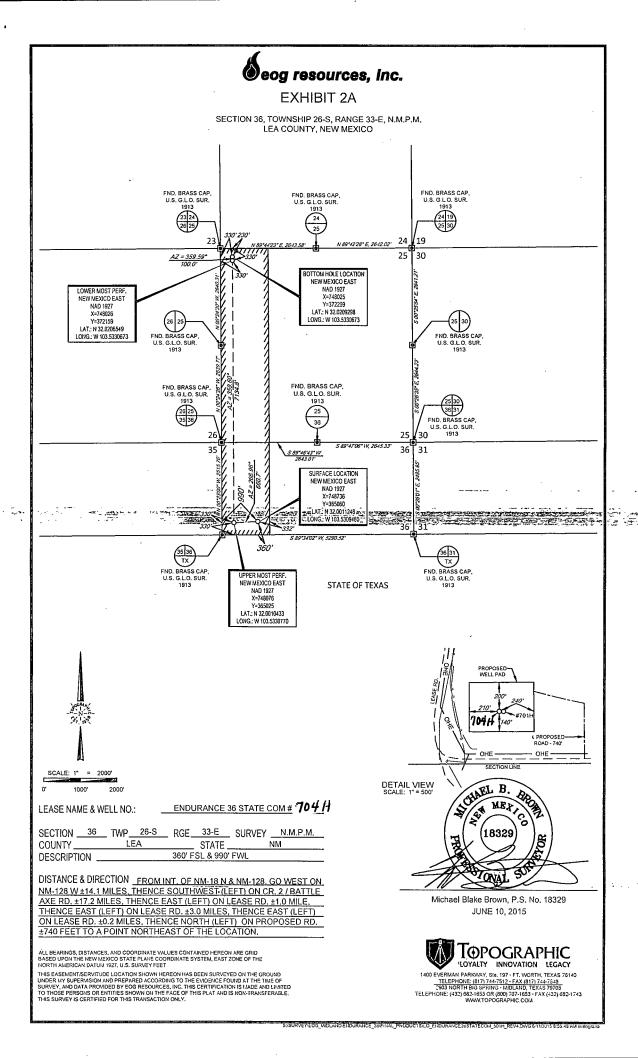
ALL BEARINGS, DISTANCES, AND COORDINATE VALUES CONTAINED HEREON ARE GRID BASED UPON THE NEW MEXICS STATE PLANE COORDINATE SYSTEM, EAST ZONE OF THE NORTH AMERICAN DATUM 1927, U.S. SURVEY FEET

THIS EASEMENT/SERVITUDE LOCATION SHOWN HEREON HAS BEEN SURVEYED ON THE GROUND UNDER MY SUPERVISION AND PREPARED ACCORDING TO THE EVIDENCE FOUND AT THE TIME OF SURVEY, AND DATA PROVIDED BY EOG RESOURCES, INC. THIS CERTIFICATION IS MADE AND LIMITED TO THOSE PERSONS OR ENTITIES SHOWN ON THE FACE OF THIS PLAT AND IS NON-TRANSFERABLE. THIS SURVEY IS CERTIFIED FOR THIS TRANSACTION ONLY.






1400 EVERMAN PARKWAY, Ste. 197 • FT. WORTH, TEXAS 76140 TELEPHONE: (817) 744-7512 • FAX (817) 744-7548 2903 NORTH BIG SPRING • MIDLAND, TEXAS 7578 TELEPHONE: (432) 682-1653 OR (800) 767-1653 • FAX (432) 682-1743 WWW.TOPOGRAPHIC.COM





SECTION 36, TOWNSHIP 26-S, RANGE 33-E, N.M.P.M. LEA COUNTY. NEW MEXICO

> DETAIL VIEW SCALE: 1" = 100"



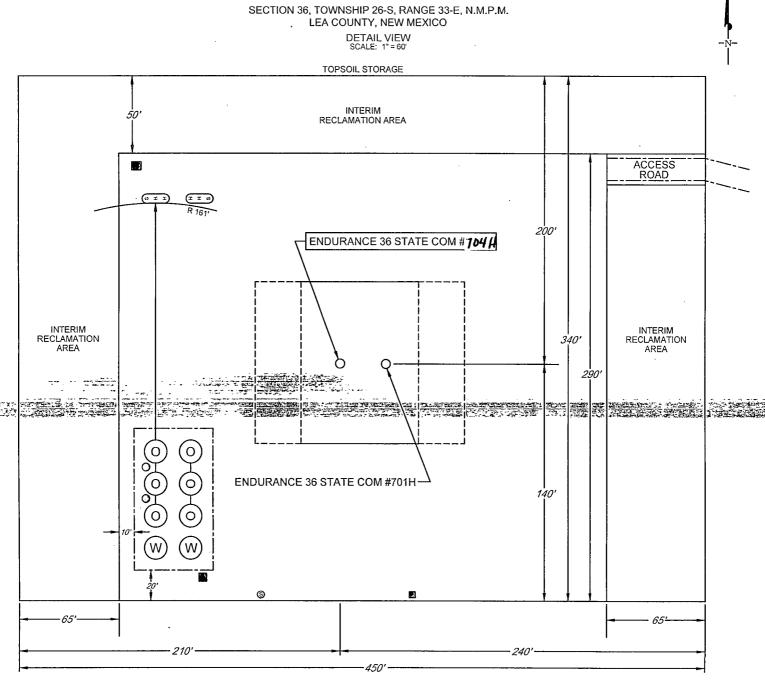
ALL BEARINGS, DISTANCES, AND COORDINATE VALUES CONTAINED HEREON ARE GRID  $\Box$  BASED UPON THE NEW MEXICO STATE PLANE COORDINATE SYSTEM; EAST ZONE OF THE NORTH AMERICAN DATUM 1927, U.S. SURVEY FEET

THIS PROPOSED PAD SITE LOCATION SHOWN HEREON HAS BEEN SURVEYED ON THE GROUND UNDER MY SUPERVISION AND PREPARED ACCORDING TO THE EVIDENCE FOUND AT THE TIME OF SURVEY, AND DATA PROVIDED BY EGG RESOURCES, INC. THIS CERTIFICATION IS MADE AND LIMITED TO THOSE PERSONS OR ENTITIES SHOWN ON THE FACE OF THIS PLAT AND IS NON-TRANSFERABLE. THIS SURVEY IS CERTIFIED FOR THIS TRANSACTION ONLY.




1400 EVERMAN PARKWAY, Ste. 197 • FT. WORTH, TEXAS 76140 "
TELEPHONE: (817) 744-7512 • FAX (817) 744-7548
2903 NORTH BIG SPRING • MIDLAND, TEXAS 79705
TELEPHONE: (432) 682-1653 OR (800) 767-1653 • FAX (432) 682-1743
WWW.TOPOGRAPHIC.COM

## EXHIBIT 2C RECLAMATION AND FACILITY DIAGRAM - PRODUCTION FACILITIES DIAGRAM



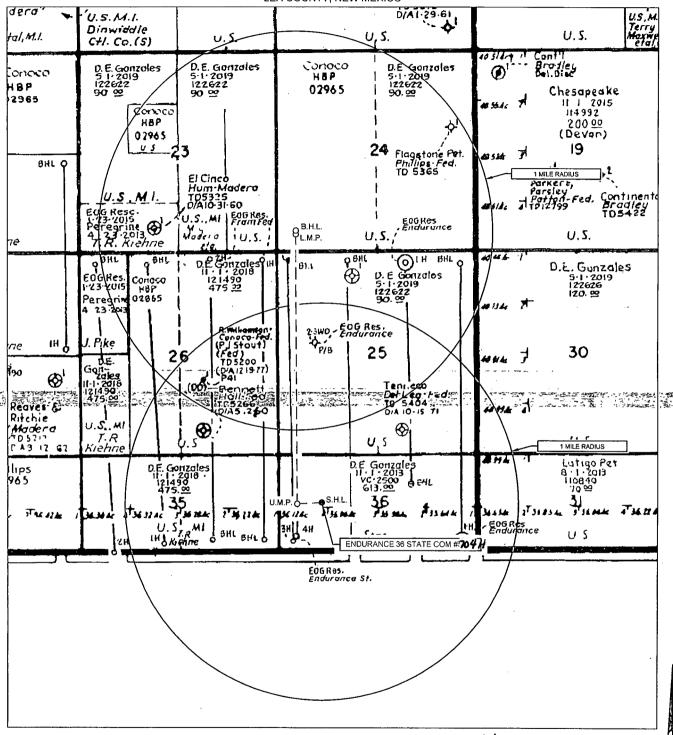
LEASE NAME & WELL NO.: <u>ENDURANCE 36 STATE COM # 704 H</u>
#501H LATITUDE <u>N 32.0011248</u> #501H LONGITUDE W 103.5309480



#### **EXHIBIT 3**

SECTION 36, TOWNSHIP 26-S, RANGE 33-E, N.M.P.M. LEA COUNTY. NEW MEXICO





LEASE NAME & WELL NO.: ENDURANCE 36 STATE COM # 704 /+

ALL BEARINGS, DISTANCES, AND COORDINATE VALUES CONTAINED HEREON ARE GRID BASED UPON THE NEW MEXICO STATE PLANE COORDINATE SYSTEM, EAST ZONE OF THE NORTH AMERICAN DATUM 1927, U.S. SURVEY FEET

SCALE: NTS

THIS EASEMENT/SERVITUDE LOCATION SHOWN HEREON HAS BEEN SURVEYED ON THE GROUND UNDER MY SUPERVISION AND PREPARED ACCORDING TO THE EVIDENCE FOUND AT THE TIME OF SURVEY, AND DATA PROVIDED BY EOG RESOURCES, INC. THIS CERTIFICATION IS MADE AND LIMITED TO THOSE PERSONS OR ENTITIES SHOWN ON THE FACE OF THIS PLAT AND IS NON-TRANSFERABLE.

THIS SURVEY IS CERTIFIED FOR THIS TRANSACTION ONLY.



1400 EVERMAN PARKWAY, Ste. 187 · FT. WORTH, TEXAS 76140

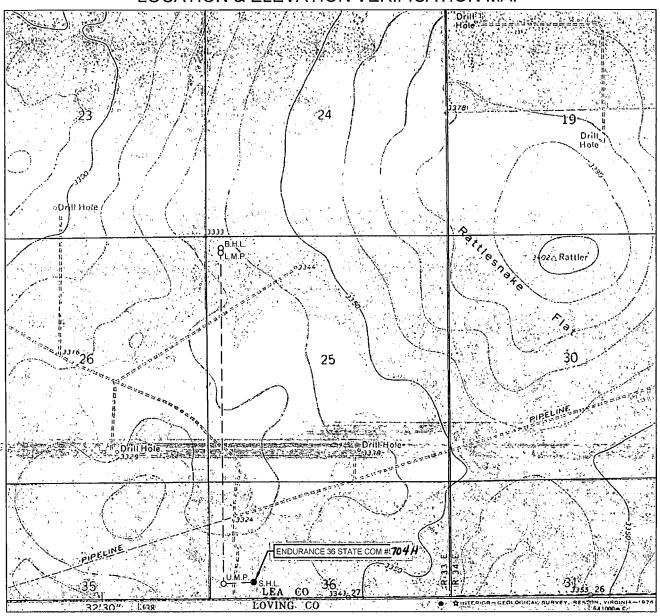
TELEPHONE: (817) 744-7512 · FAX (817) 744-7548

2003 NORTH BIG SPRING · MIDLAND, TEXAS 78705

TELEPHONE: (432) 682-1633 OR (809) 767-1653 · FAX (432) 682-1743

WWW.TOPOGRAPHIC.COM

#### LOCATION & ELEVATION VERIFICATION MAP



## Seog resources, inc.

LEASE NAME & WELL NO.:

ENDURANCE 36 STATE COM # 704 H

 SECTION
 36
 TWP
 26-S
 RGE
 33-E
 SURVEY
 N.M.P.M.

 COUNTY
 LEA
 STATE
 NM
 ELEVATION
 3335'

 DESCRIPTION
 360' FSL & 990' FWL

LATITUDE N 32.0011248 LONGITUDE W 103.5309480



THIS EASEMENT/SERVITUDE LOCATION SHOWN HEREON HAS BEEN SURVEYED ON THE GROUND UNDER MY SUPERVISION AND PREPARED ACCORDING TO THE EVIDENCE FOUND AT THE TIME OF SURVEY, AND DATA PROVIDED BY EOG RESOURCES, INC. THIS CERTIFICATION IS MADE AND LIMITED TO THOSE PERSONS OR ENTITIES SHOWN ON THE FACE OF THIS PLAT AND IS NON-TRANSFERBLE. THIS SURVEY IS CERTIFIED FOR THIS TRANSACTION ONLY.

ALL BEARINGS, DISTANCES, AND COORDINATE VALUES CONTAINED HEREON ARE GRID BASED UPON THE NEW MEXICO STATE PLANE COORDINATE SYSTEM, EAST ZONE OF THE NORTH AMERICAN DATUM 1927, U.S. SURVEY EEST.



1400 EVERMAN PARKWAY, Ste. 197 • FT, WORTH, TEXAS 76140

TELEPHONE: (817) 744-7512 • FAX (817) 744-7548

2903 NORTH BIG SPRING • MIDLAND, TEXAS 79705

TELEPHONE: (432) 682-1653 OR (800) 767-1653 • FAX (432) 682-1743

WWW.TOPOGRAPHIC.COM

