
Submit 3 Copies To Appropriate District	State of New Me	xico	Form C-103		
Office District I	Energy, Minerals and Natural Resources		May 27, 2004		
1625 N. French Dr., Hobbs, NM 88240 District II	OIL CONSERVATION DIVISION		WELL API NO. 30-025-32749	1	
1301 W. Grand Ave., Artesia, NM 88210 District III	1220 South St. Francis Dr.		5. Indicate Type of Lease		
1000 Rio Brazos Rd., Aztec, NM 87410	Santa Fe, NM 87505		STATE FEE ✓ 6. State Oil & Gas Lease No.		
District IV 1220 S. St. Francis Dr., Santa Fe, NM				•	
87505 SUNDRY NOTICES AND REPORTS ON WELLS			7. Lease Name or Unit Agreement Name		
(DO NOT USE THIS FORM FOR PROPOSALS TO DRILL OR TO DEEPEN OR PLUG BACK TO DIFFERENT RESERVOIR. USE "APPLICATION FOR PERMIT" (FORM CORPORATION FOR DECIDING			7. Lease Name or Unit Agree Ammons Madera 8. Well Number		
PROPOSALS.) 1. Type of Well: Oil Well 🔀 Gas Well 🗌 Other			8. Well Number		
2. Name of Operator	MAR 1 4 2016		0 OGPID Number		
Southwest Royalties	······································		21355		
3. Address of Operator	RECEIVED		10. Pool name or Wildcat		
6 Desta Dr., Ste. 2100 Midland, TX	018102		Salado Draw - Madera		
4. Well Location	Frank From Al O I I	1 1000	the West P	/	
	feet from the South line ar				
Section 15 Township 26 S Range 33-E NMPM County LEA 11. Elevation (Show whether DR, RKB, RT, GR, etc.) 11.					
11. Elevation (Snow whether DK, KKB, KI, GK, etc.)					
Pit or Below-grade Tank Application	Closure 🗌				
Pit typeDepth to GroundwaterDistance from nearest fresh water wellDistance from nearest surface water					
Pit Liner Thickness: mil Below-Grade Tank: Volumebbls; Construction Material					
12. Check Appropriate Box to Indicate Nature of Notice, Report or Other Data					
NOTICE OF INTENTION TO: SUBSEQUENT I INT TO PA					
TEMPORARILY ABANDON CHANGE PLANS COMMENCE DRILLING OPNS. P&A R					
PULL OR ALTER CASING	MULTIPLE COMPL	CASING/CEMEN	II JOB		
OTHER:		OTHER:			
of starting any proposed wor	rk). SEE RULE 1103. For Multip	le Completions: A	ttach wellbore diagram of prop	osed completion	
or recompletion.	woc TAG				
 Describe proposed or completed operations. (Clearly state all pertinent details, and give pertinent dates, including estimated date of starting any proposed work). SEE RULE 1103. For Multiple Completions: Attach wellbore diagram of proposed completion or recompletion. MIRU P&A equip. Set CIBP @ 5120' cap w/155x cmt. CIRC Mud lader. Fund & pressure Perf 5 ½ esg @ 3720' sqz 60sx of class C cmt. Perf & sqz 45sx @ 2450'. WOC & tag. Perf & sqz 45sx @ 1200'. WOC & tag. Perf 5 % below 8 5/8 shoe @ 485' sqz 125sx of cmt. Verify cmt to surf. Cut WH off & MO 					
1. MIRU P&A equip. Set	CIBP @ 5120' cap w/15sx c	mt. CIRC MU	Id laden twid & pr	ressure	
2. Perf 5 1/2 esg @ 3720' s	qz 60sx of class C cmt.	test csq			
3. Perf & sqz 45sx @ 2450'. WOC & tag.					
4. Perf & sqz 45sx @, 120	0'. WOC & tag.	~			
5. Ten 50 below 6 5/6 shoe a 405 sq2 1255x of ent. Vengy ent to suit. Out with on a with.					
Fill inside /outside 51/2					
TIV 145102 10213102 -12					
		North			
		PLUGGING OD	4 HOURS PRIOR TO BEGIN	ING	
Closed Loop System					
10lb gelled brine between all plugs					
I hereby certify that the information a grade tank has been/will be constructed or					
SIGNATURE OCHER	TITLE	+BENT	DATE 🤇	3-9-16	
5	TENA		Dese Por LINE. Com Telephone N		
Type or print name OBCAR For State Use Only	E-mail a	ddress: OSEACTE	Telephone N	0.432-962 4276	
N I	DII D	h h m	Sall	alielan	
APPROVED BY: Markel	TITLE TITLE	erroleumen	V. Specialist PATED	5/15/2016	
Conditions of Approval (if any):			1 1010 10 2010	m	
			MAR 1 5 2016	11	


Southwost Legallies 3/12/16 Before PtA

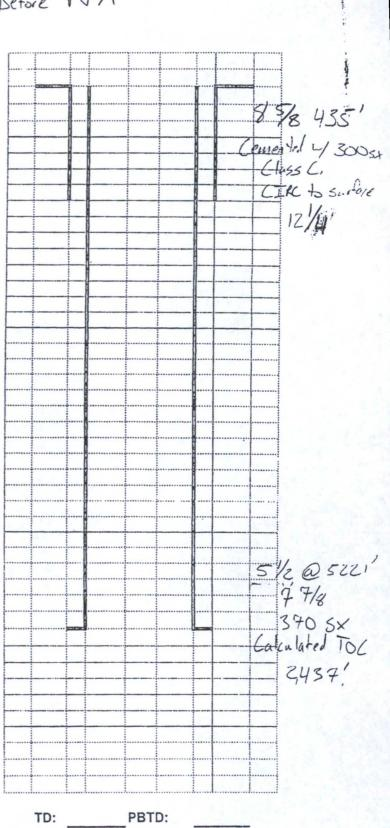
WELL# Ammons Madera #3

TUBING DETAIL R.C.



ROD DETAIL





Salting Junities 3/10/16 After PJA

