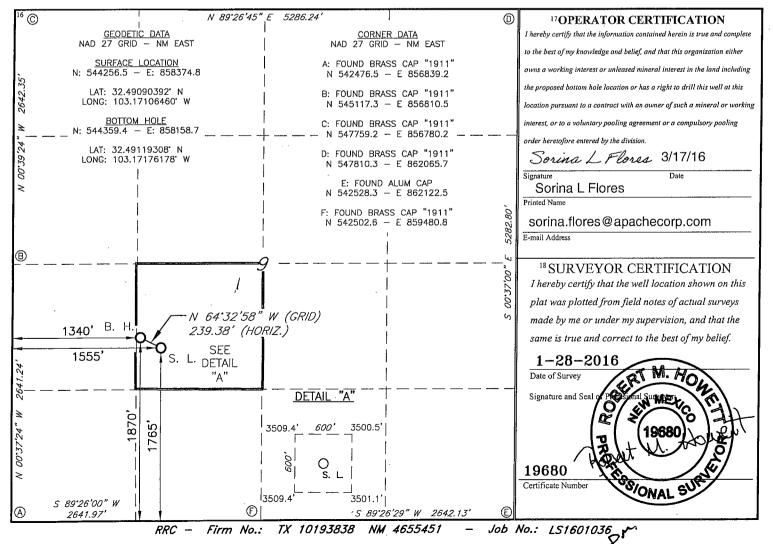
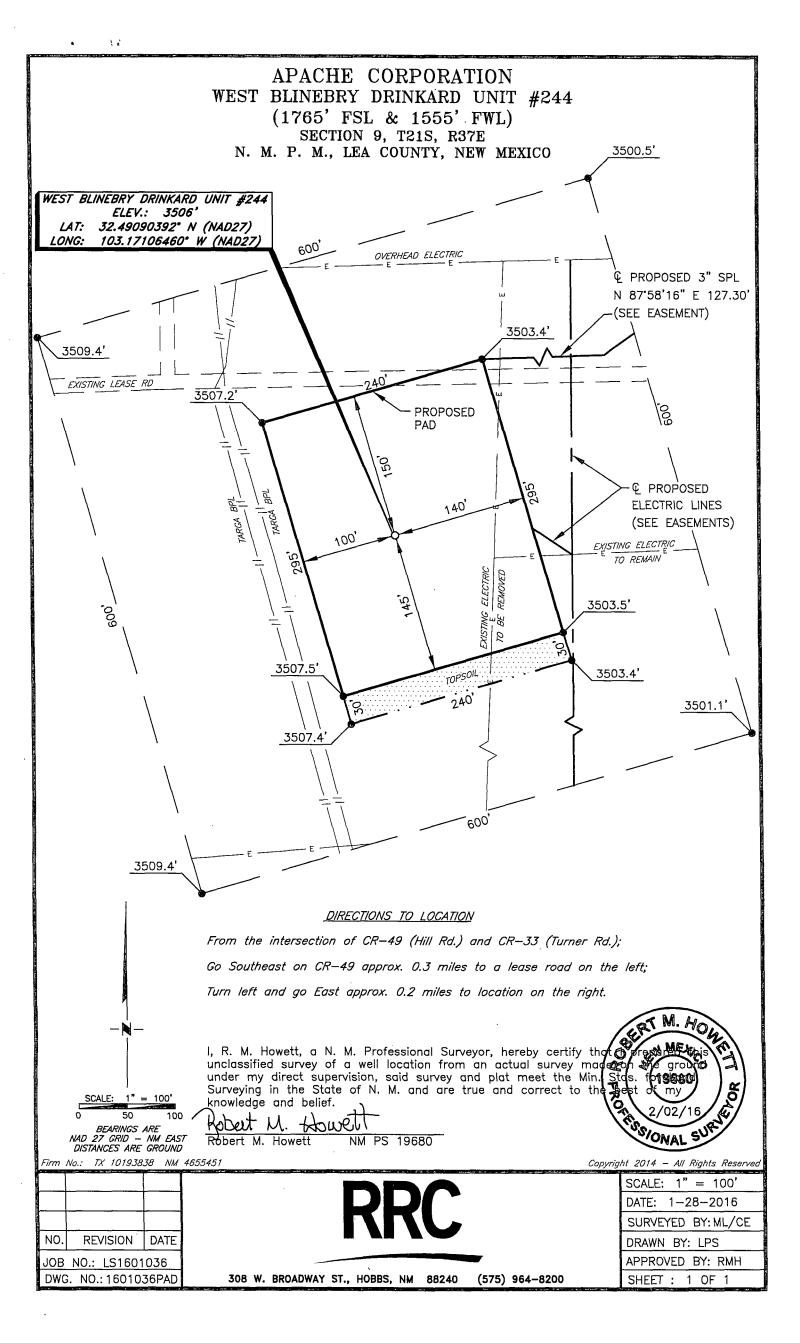
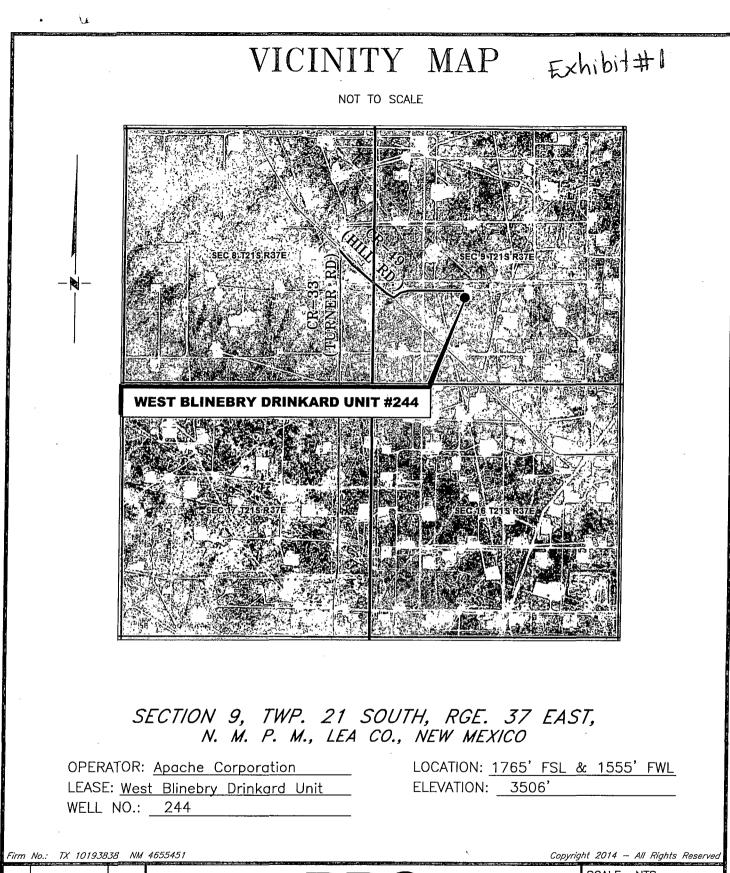
| District I 625 N. French Dr., Hobb hone: (575) 393-6161 Fi District II 11 S. First St., Artesia, N hone: (575) 748-1283 Fa District III 000 Rio Brazos Road, Az hone: (505) 334-6178 Fa District IV 220 S. St. Francis Dr., Sa hone: (505) 476-3460 Fa: | s, NM 88240 ix: (575) 393- M 88210 x: (575) 748-5 tec, NM 8741 x: (505) 334-6 nta Fe, NM 87 | 0720 0720 0720 0 5170 N 7505 462 | BBS C AY 092 RECEN | OIL OIL VED | State of N rals & Natur CONSERV 1220 South Santa Fe, | Jew Mexico ral Resources De ATION DIVISIO 1 St. Francis Dr. NM 87505 | partment DN | Su | ıbmit one | Form C-10 vised Aùgust 1, 201 e copy to appropriat District Offic MENDED REPOR |
|--|---|---|--------------------------|--|--|--|---------------------------------|--------|--|--|
| | | - | WELL L | OCATIC | N AND AC | CREAGE DEDIC | CATION PLA | ΔT | / | |
| | 30-025- 43 22 3 22900 22900 EUNICE; BLI-TU-DR, N. | | | | | ume | | | | |
| ⁴ Property Cod 37346 | ⁴ Property Code 37346 WEST BLINEBRY DLINKARD UNIT | | | | | | ⁶ Well Number 244 | | | |
| 70grid no. 873 | | | | ⁸ Operator Name APACHE CORPORATION | | | | | ⁹ Elevation 3506' | |
| L | | | | | ¹⁰ Surface | e Location | | | | |
| UL or lot no. | Section | Township | Range | Lot Idn | Feet from the | North/South line | Feet From the | East/W | est line | County |
| K | 9 | 215 | 37E | | 1765 | SOUTH | 1555 | WE | ST | LEA 🦯 |
| <u> </u> | | • | 11 I | Bottom H | Iole Locatio | n If Different Fr | om Surface | | | |
| UL or lot no. | Section | Township | Range | Lot Idn | Feet from the | North/South line | Feet from the | East/W | est line | County |
| К | 9 | 21S | 37E | | 1870 | SOUTH | 1340 | WE | ST | LEA |
| ¹² Dedicated Acres | 13 Joint | or Infill 1 | 4 Consolidation | Code 15 (| Drder No. | | | | | |

No allowable will be assigned to this completion until all interest have been consolidated or a non-standard unit has been approved by the division.



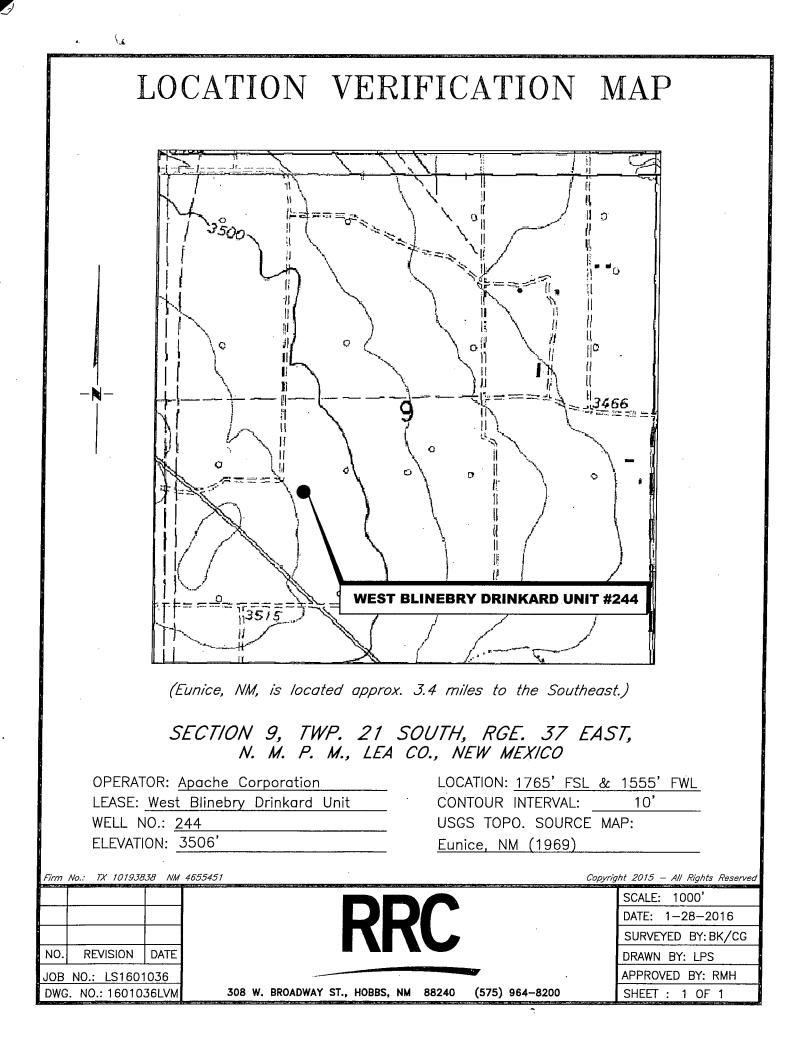
MAY 1 2 2016

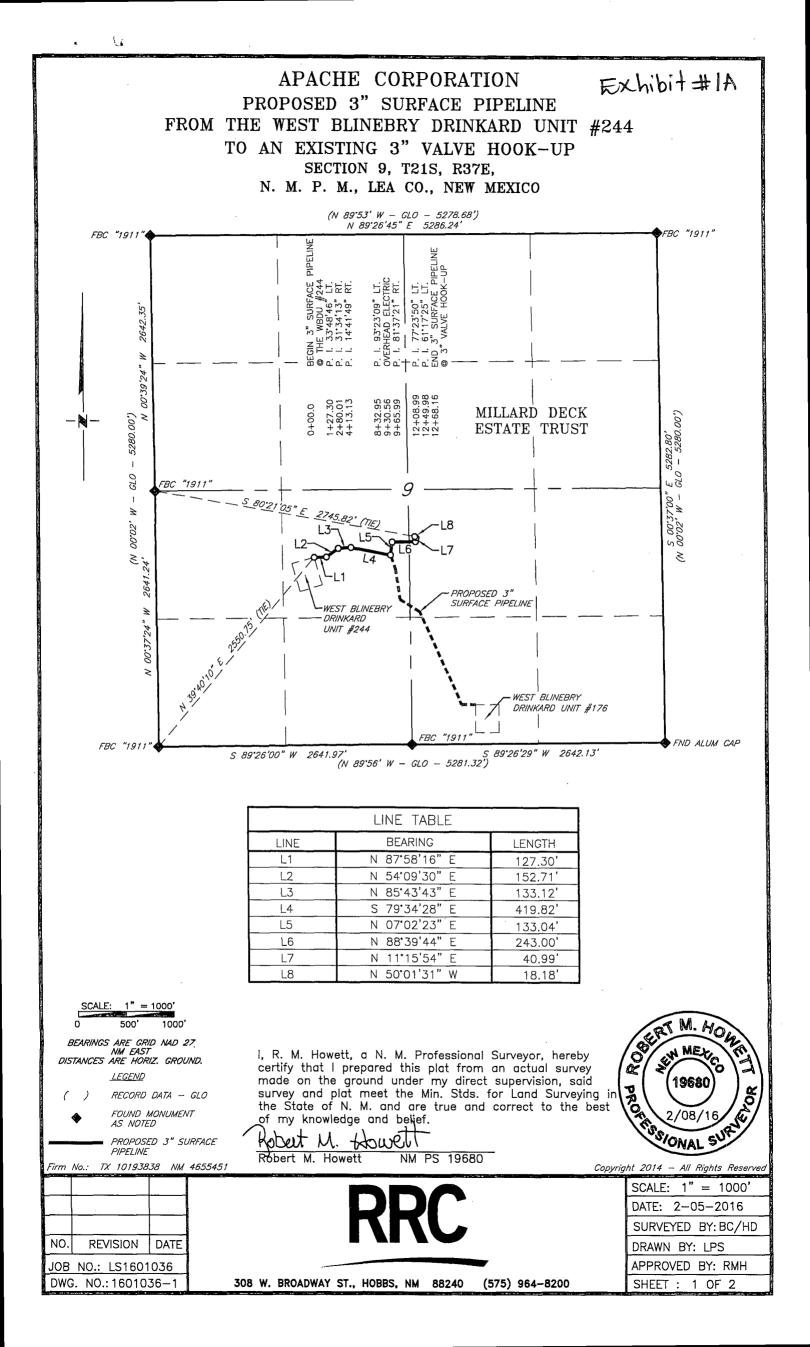




| | | SCALE: NTS |
|---------------------|---|--------------------|
| | | DATE: 1-28-2016 |
| | | SURVEYED BY: BK/CG |
| NO. REVISION DATE | | DRAWN BY: LPS |
| JOB NO .: LS1601036 | | APPROVED BY: RMH |
| DWG. NO.: 1601036VM | 308 W. BROADWAY ST., HOBBS, NM 88240 (575) 964-8200 | SHEET : 1 OF 1 |

~





APACHE CORPORATION PROPOSED 3" SURFACE PIPELINE FROM THE WEST BLINEBRY DRINKARD UNIT #244 TO AN EXISTING 3" VALVE HOOK-UP SECTION 9, T21S, R37E,

N. M. P. M., LEA CO., NEW MEXICO

DESCRIPTION

A strip of land 30 feet wide, being 1,268.16 feet or 76.858 rods in length, lying in Section 9, Township 21 South, Range 37 East, N. M. P. M., Lea County, New Mexico, being 15 feet left and 15 feet right of the following described survey of a centerline across lands of the Millard Deck Estate Trust:

BEGINNING at Engr. Sta. 0+00.00, a point in the Southwest quarter of Section 9, which bears N 39'40'10" E, 2,550.75 feet, from a brass cap, stamped "1911", found for the Southwest corner of Section 9;

Thence N 87'58'16" E, 127.30 feet, to Engr. Sta. 1+27.30, a P. I. of 33'48'46" left;

.

1.2

Thence N 54.09'30" E, 152.71 feet, to Engr. Sta. 2+80.01, a P. I. of 31.34'13" right;

Thence N 85°43'43" W, 133.12 feet, to Engr. Sta. 4+13.13, a P. I. of 14°41'49" right;

Thence S 79'34'28" E, 419.82 feet, to Engr. Sta. 8+32.95, a P. I. of 93'23'09" left;

Thence N 07'02'23" E, 133.04 feet, to Engr. Sta. 9+65.99, a P. I. of 81'37'21" right;

Thence N 88'39'44" E, 243.00 feet, to Engr. Sta. 12+08.99, a P. I. of 77'23'50" left;

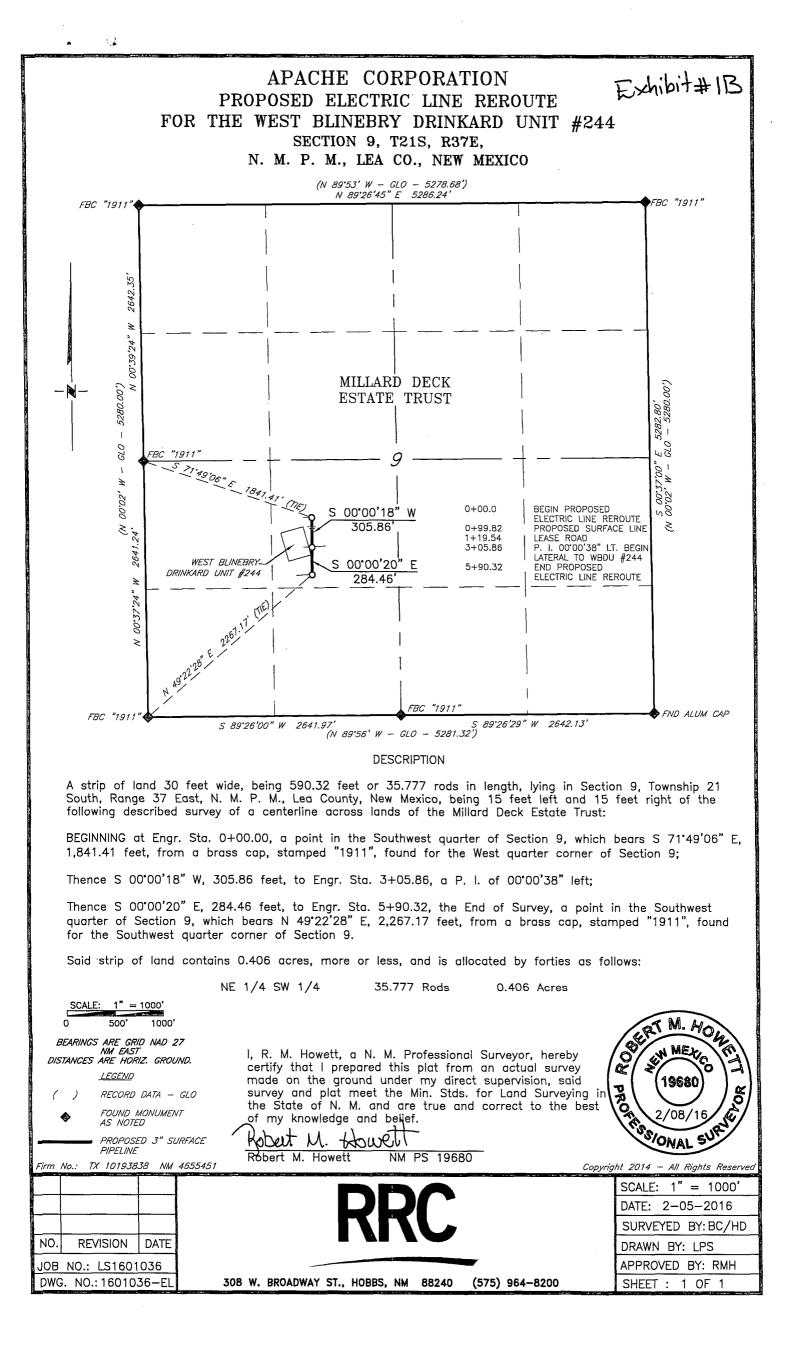
Thence N 11°15'54" E, 40.99 feet, to Engr. Sta. 12+49.98, a P. I. of 61°17'25" left;

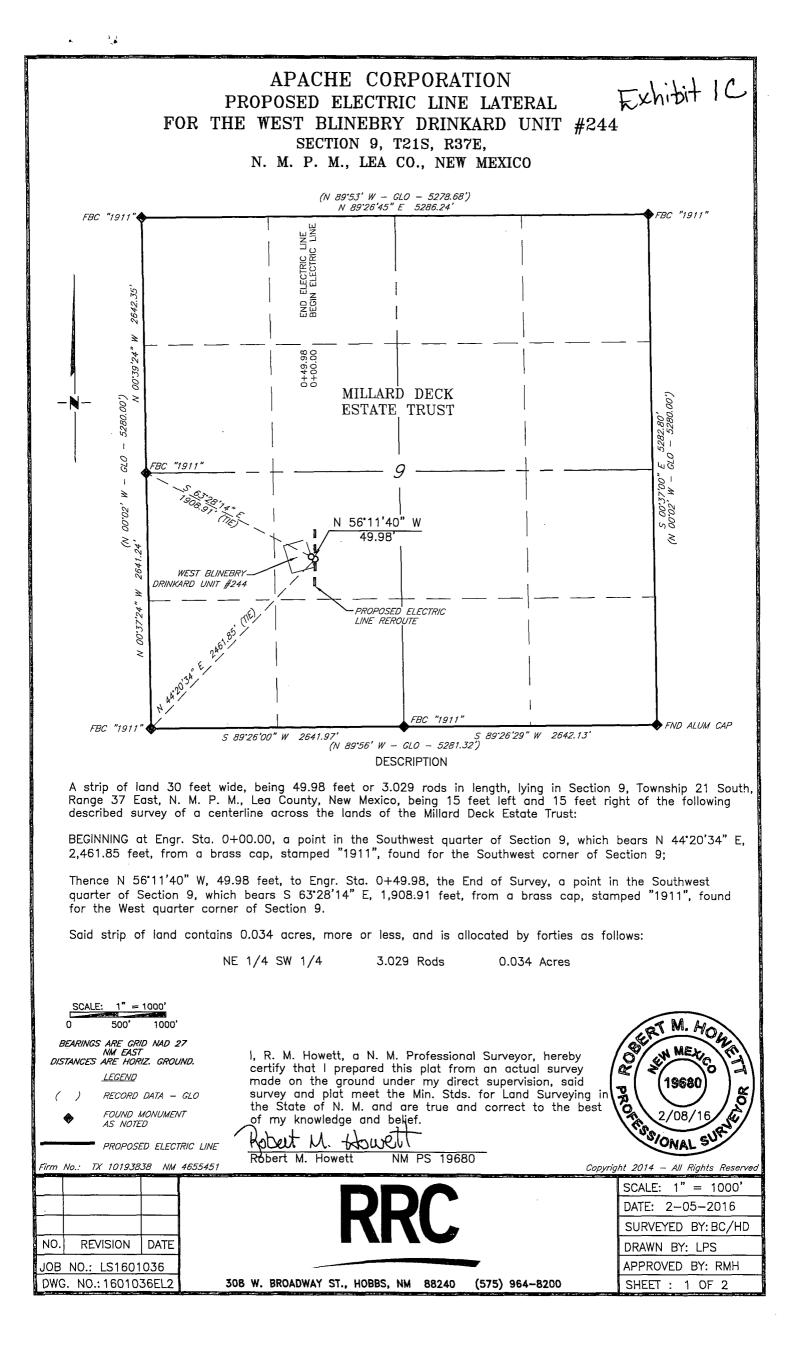
Thence N 50°01'31" W, 18.18 feet, to Engr. Sta. 12+68.16, the End of Survey, a point in the Southwest quarter of Section 9, which bears S 80°21'05" E, 2,745.82 feet, from a brass cap, stamped "1911", found for the West quarter corner of Section 9.

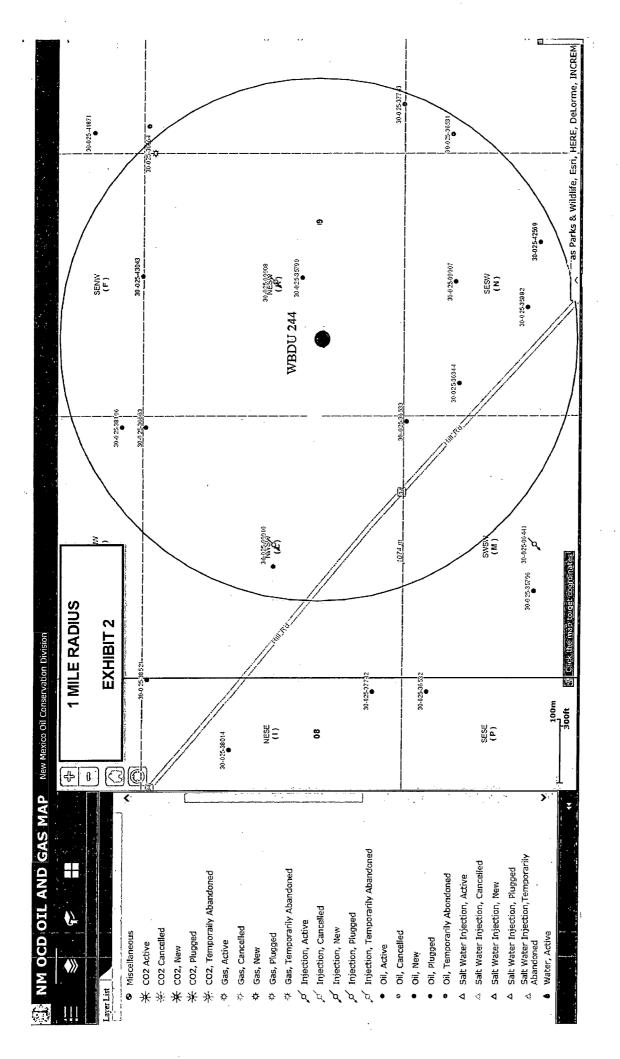
Said strip of land contains 0.873 acres, more or less, and is allocated by forties as follows:

| NE 1/4 SW 1/4 | 69.310 Rods | 0.787 Acres |
|---------------|-------------|-------------|
| NW 1/4 SE 1/4 | 7.548 Rods | 0.086 Acres |

| Firm I | No.: TX 101938. | | 1 4655451 Copyright 2014 – All Rights Reserved | | | | |
|---|-----------------|----------------|--|--------------------|--|--|--|
| | | | | SCALE: 1" = 1000' | | | |
| | | | | DATE: 2-05-2016 | | | |
| | | | RRC | SURVEYED BY: BC/HD | | | |
| NO. | REVISION | DATE | | DRAWN BY: LPS | | | |
| JOB NO.: LS1601036 | | 036 | | APPROVED BY: RMH | | | |
| DWG. NO.: 1601036-2 308 W. BROADWAY ST., HOBBS, NM 88240 (575) 964-8200 | | SHEET : 1 OF 2 | | | | | |







.

· .