District I
1625 N. French Dr., Hobbs, NM 88240
Phone: (575) 393-6161 Fax: (575) 193-885 OCD
District II
811 S. First St., Artesia, NM 88210
Phone: (575) 748-1283 Fax: (575) 748-9720
District III
1000 Rio Brazos Road, Aztec, NM 87410
Phone: (505) 334-6178 Fax: (505) 334-6170
District IV
1220 S. St. Francis Dr., Sante Fe, NM

Phone: (505) 476-3460 Fax: (505) 476

State of New Mexico
Energy, Minerals & Natural Resources
Department
OIL CONSERVATION DIVISION
1220 South St. Francis Dr.

FORM C-102
Revised August 1, 2011
Submit one copy to appropriate
District Office

AMENDED REPORT

WELL LOCATION AND ACREAGE DEDICATION PLAT

Sante Fe, NM 87505

30-025- 43224		² Po	² Pool Code		³ Pool Name				
		98094		WC-025	G-09	S253336D;	Upper Wo	olfcamp /	
Property C	連つる。	⁵ Property Name						⁶ Well Number	
2800	26055		HIRLING Y	WIND 11	FED C	OM	/	#704H	/
⁷ OGRID N	No.	⁸ Operator Name							
7377	7	EOG RESOURCES, INC.						3344'	
¹⁰ Surface Location									
UL or lot no.	Section Township	Range	Lot Idn Fee	t from the	North/South l	line Feet from	the E	ast/West line	County

26-S 33-E 856 11 SOUTH 2422 EAST **LEA** UL or lot no. Section Township Range Lot Idr Feet from the North/South line Feet from the East/West line County 2 26-S 2410 SOUTH 2310' 33-E EAST **LEA** ²Dedicated Acres ³Joint or Infill ⁴Consolidation Code ⁵Order No. 240.00

No allowable will be assigned to this completion until all interests have been consolidated or a non-standard unit has been approved by the division.

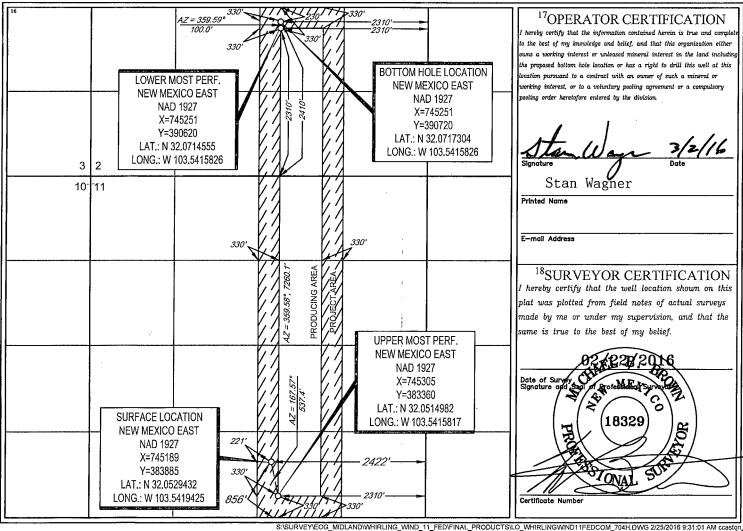
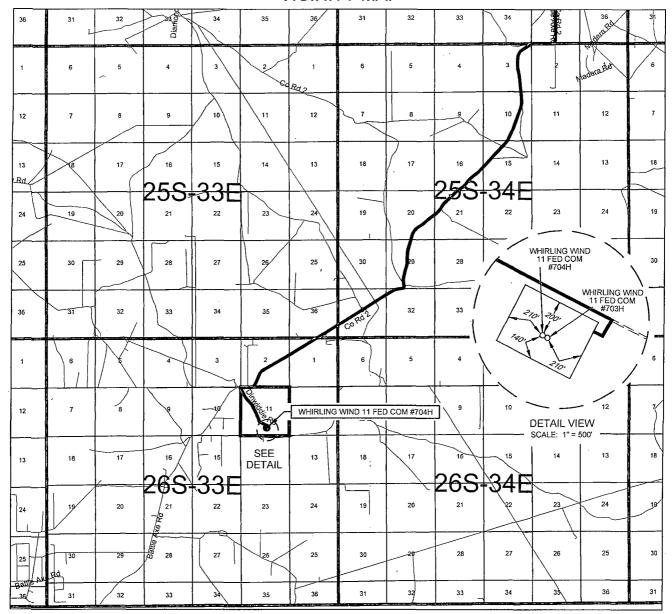


EXHIBIT 2 VICINITY MAP



Seog resources, inc.

SECTION 11 TWP 26-S RGE 33-E SURVEY N.M.P.M.

COUNTY LEA STATE NM

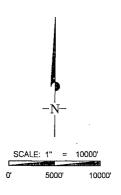
DESCRIPTION 856' FSL & 2422' FEL

DISTANCE & DIRECTION FROM INT. OF NM-18 N & NM-128,
GO WEST ON NM-128 W±14.1 MILES, THENCE SOUTHWEST
(LEFT) ON CR. 2/BATTLE AXE RD. ±13.5 MILES, THENCE

SOUTHEAST (LEFT) ON DINWIDDIE RD. ±1.2 MILES TO A POINT ±140 FEET NORTH OF THE LOCATION.

THIS EASEMENT/SERVITUDE LOCATION SHOWN HEREON HAS BEEN SURVEYED ON THE GROUND UNDER MY SUPERVISION AND PREPARED ACCORDING TO THE EVIDENCE FOUND AT THE TIME OF SURVEY, AND DATA PROVIDED BY EOG RESOURCES, INC. THIS CERTIFICATION IS MADE AND LIMITED TO THOSE PERSONS OR ENTITIES SHOWN ON THE FACE OF THIS PLAT AND IS NON-TRANSFERABLE. THIS SURVEY IS CERTIFIED FOR THIS TRANSACTION ONLY.

ALL BEARINGS, DISTANCES, AND COORDINATE VALUES CONTAINED HEREON ARE GRID BASED UPON THE NEW MEXICO STATE PLANE COORDINATE SYSTEM, EAST ZONE OF THE NORTH AMERICAN DATUM 1927, U.S. SURVEY FEET.





1400 EVERMAN PARKWAY, Ste. 197 • FT. WORTH, TEXAS 76140

TELEPHONE: (817) 7744-7512 • FAX (817) 744-7548

2903 NORTH BIG SPRING • MIDLAND, TEXAS 76705

TELEPHONE: (432) 682-1633 OR (800) 767-1653 • FAX (432) 662-1743

WWW.TOPOGRAPHIC.COM

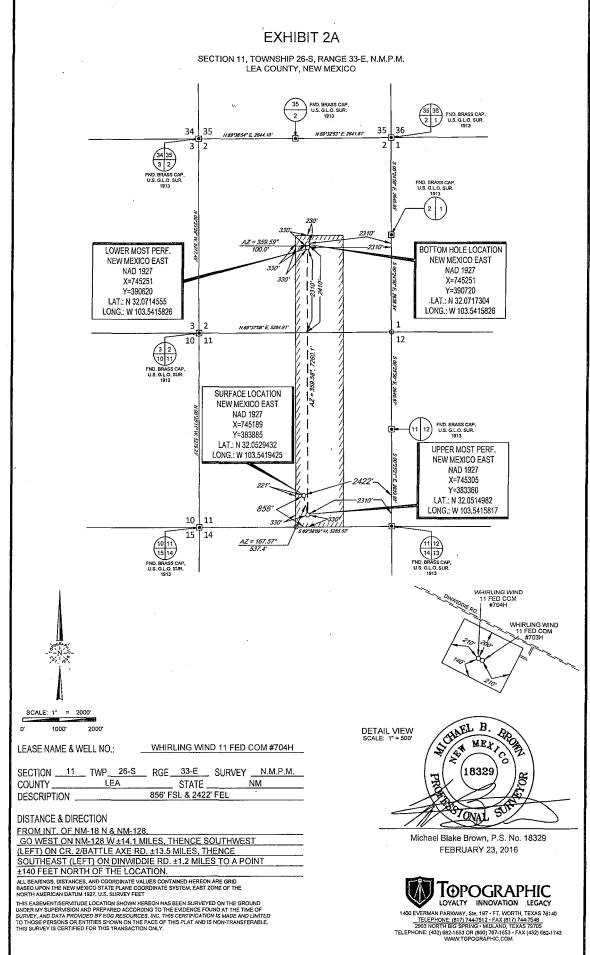
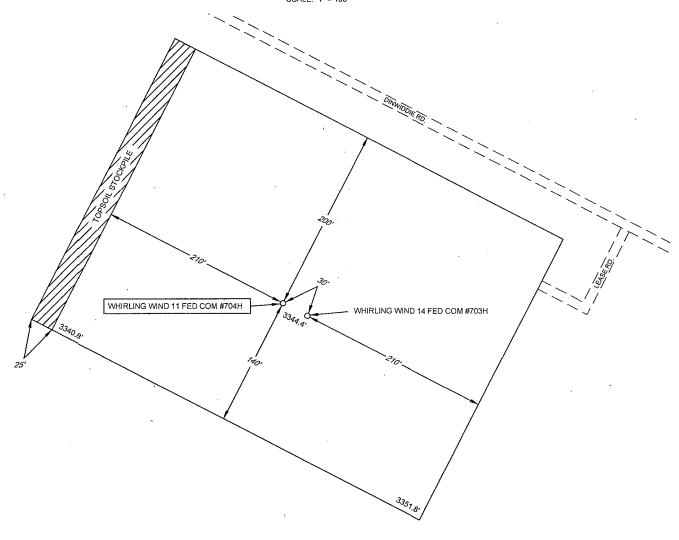


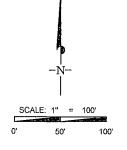
EXHIBIT 2B

SECTION 11, TOWNSHIP 26-S, RANGE 33-E, N.M.P.M. LEA COUNTY, NEW MEXICO

DETAIL VIEW SCALE: 1" = 100'



LEASE NAME & WELL NO.: _____WHIRLING WIND 11 FED COM #704H #704H LATITUDE ____ N 32.0529432 ____ #704H LONGITUDE ____ W 103.5419425



ALL BEARINGS, DISTANCES, AND COORDINATE VALUES CONTAINED HEREON ARE GRID BASED UPON THE NEW MEXICO STATE PLANE COORDINATE SYSTEM, EAST ZONE OF THE NORTH AMERICAN DATUM 1927, U.S. SURVEY FEET

THIS PROPOSED PAD SITE LOCATION SHOWN HEREON HAS BEEN SURVEYED ON THE GROUND UNDER MY SUPERVISION AND PREPARED ACCORDING TO THE EVIDENCE FOUND AT THE TIME OF SURVEY, AND DATA PROVIDED BY EGG RESOURCES, INC. THIS CERTIFICATION IS MADE AND LIMITED TO THOSE PERSONS OR ENTITIES SHOWN ON THE FACE OF THIS PLAT AND IS NON-TRANSFERABLE. THIS SURVEY IS CERTIFIED FOR THIS TRANSACTION ONLY.



1400 EVERMAN PARKWAY, Ste. 197 • FT. WORTH, TEXAS 76140 .

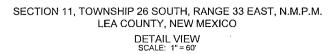
TELEPHONE: (817) 744-7512 • FAX (817) 744-7548

2903 NORTH BIG SPRING • MIDLAND, TEXAS 79705

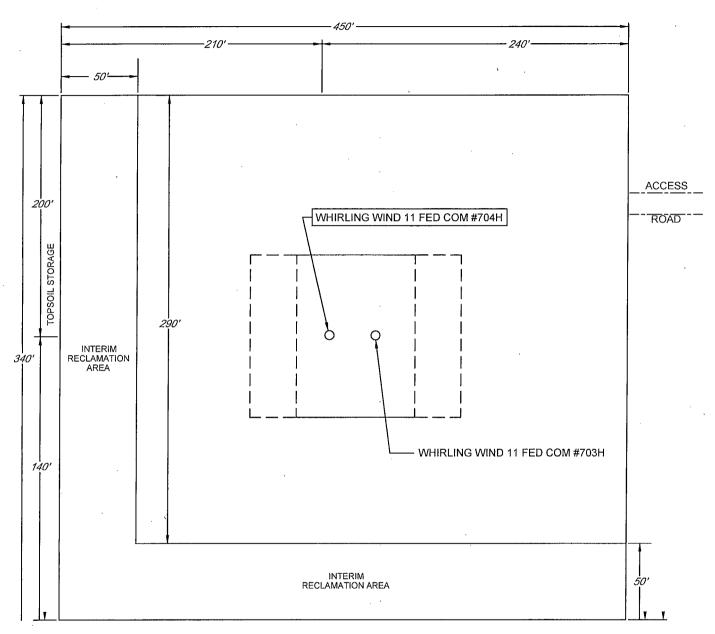
TELEPHONE: (432) 682-1653 OR (800) 767-1653 • FAX (432) 682-1743

WWW.TOPOGRAPHIC.COM

EXHIBIT 2C RECLAMATION AND FACILITY DIAGRAM - PRODUCTION FACILITIES DIAGRAM





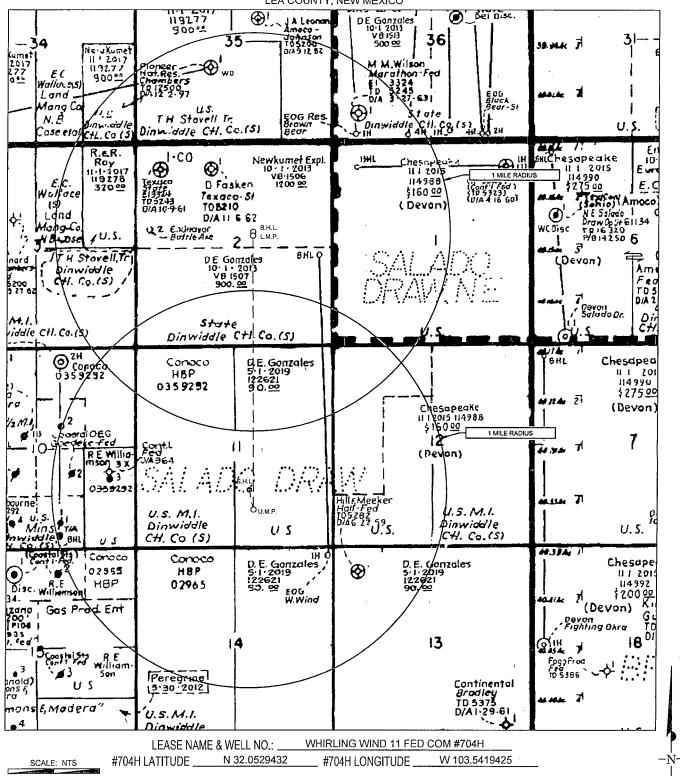


LEASE NAME & WELL NO.: <u>WHIRLING WIND 11 FED COM #704H</u>
#704H LATITUDE <u>N 32.0529432</u> #704H LONGITUDE <u>W 103.5419425</u>

EXHIBIT 3

Seog resources, inc.

SECTION 11, TOWNSHIP 26-S, RANGE 33-E, N.M.P.M. LEA COUNTY. NEW MEXICO



ALL BEARINGS, DISTANCES, AND COORDINATE VALUES CONTAINED HEREON ARE GRID BASED UPON THE NEW MEXICO STATE PLANE COORDINATE SYSTEM, EAST ZONE OF THE NORTH AMERICAN DATUM 1927, U.S. SURVEY FEET

THIS EASEMENT/SERVITUDE LOCATION SHOWN HEREON HAS BEEN SURVEYED ON THE GROUND UNDER MY SUPERVISION AND PREPARED ACCORDING TO THE EVIDENCE FOUND AT THE TIME OF SURVEY, AND DATA PROVIDED BY EOG RESOURCES, INC. THIS CERTIFICATION IS MADE AND LIMITED TO THOSE PERSONS OR ENTITIES SHOWN ON THE FACE OF THIS PLAT AND IS NON-TRANSFERABLE. THIS SURVEY IS CERTIFIED FOR THIS TRANSACTION ONLY.



1400 EVERMAN PARKWAY, Ste. 197 • FT. WORTH, TEXAS 76140

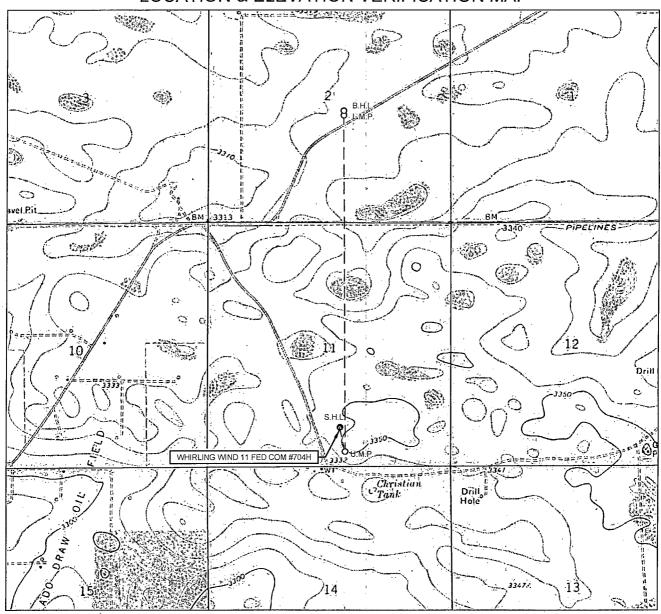
TELEPHONE: (817) 744-7512 • FAX (817) 744-7548

2903 NORTH BIG SPRING • MIDLAND, TEXAS 79705

TELEPHONE: (432) 682-1653 OR (800) 767-1653 • FAX (432) 682-1743

WWW.TOPOGRAPHIC.COM

LOCATION & ELEVATION VERIFICATION MAP



Seog resources, inc.

LEASE NAME & WELL NO.: WHIRLING WIND 11 FED COM #704H

 SECTION
 11
 TWP
 26-S
 RGE
 33-E
 SURVEY
 N.M.P.M.

 COUNTY
 LEA
 STATE
 NM
 ELEVATION
 3344'

 DESCRIPTION
 856' FSL & 2422' FEL

LATITUDE N 32.0529432 LONGITUDE W 103.5419425

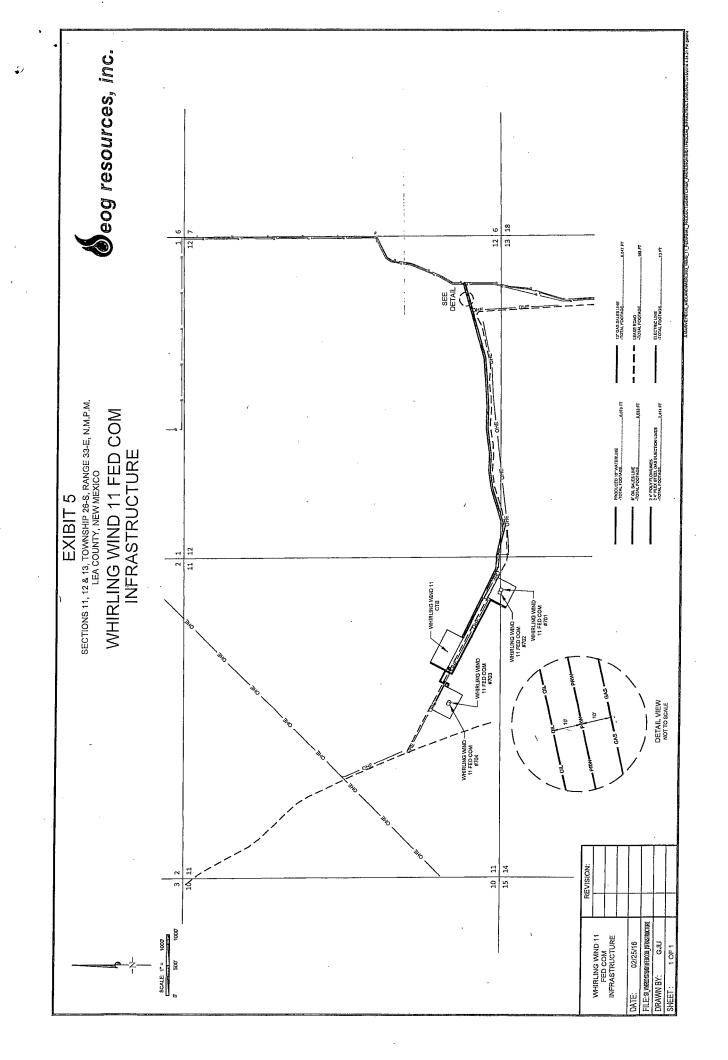


THIS EASEMENT/SERVITUDE LOCATION SHOWN HEREON HAS BEEN SURVEYED ON THE GROUND UNDER MY SUPERVISION AND PREPARED ACCORDING TO THE EVIDENCE FOUND AT THE TIME OF SURVEY, AND DATA PROVIDED BY EOG RESOURCES, INC. THIS CERTIFICATION IS MADE AND LIMITED TO THOSE PERSONS OR ENTITIES SHOWN ON THE FACE OF THIS PLAT AND IS NON-TRANSFERABLE. THIS SURVEY IS CERTIFIED FOR THIS TRANSACTION ONLY.

ALL BEARINGS, DISTANCES, AND COORDINATE VALUES CONTAINED HEREON ARE GRID BASED UPON THE NEW MEXICO STATE PLANE COORDINATE SYSTEM, EAST ZONE OF THE NORTH AMERICAN DATUM 1927, U.S. SURVEY FEET.



1400 EVERMAN PARKWAY, Ste. 197 • FT. WORTH, TEXAS 76140
TELEPHONE: (817) 744-7512 • FAX (817) 744-7548
2903 NORTH BIG SPRING • MIDLAND, TEXAS 79705
TELEPHONE: (432) 682-1653 OR (800) 767-1653 • FAX (432) 682-1743
WWW.TOPOGRAPHIC.COM

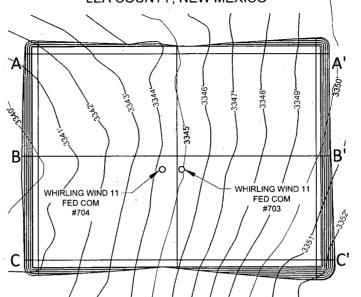


£61

SCALE: 1"

EXHIBIT 6

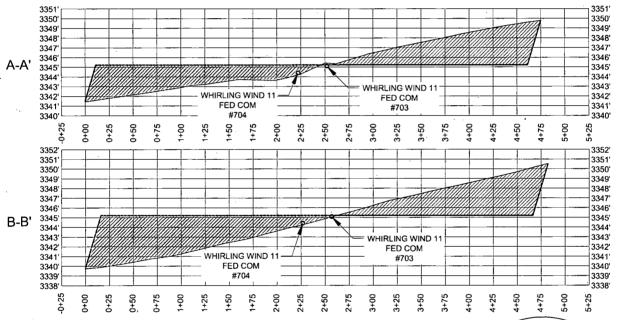
SECTION 11. TOWNSHIP 26-S, RANGE 33-E, N.M.P.M. LEA COUNTY, NEW MEXICO





Top of pad elevation: 3345,2227 Cut Slope: 33.33% 3.00:1 18.43° Fill Slope: 33.33% 3.00:1 18.43° Balance Tolerance (C.Y.): 0.00 Cut Swell Factor: 1,00 Fill Shrink Factor: 1 00

Pad Earthwork Volumes Cut: 223,393.6 C.F., 8,273.84 C.Y. Fill: 223,393.6 C.F., 8,273.84 C.Y. Balance Import: 0.0 C.F., 0.00 C.Y. Area: 171408.3 Sq.Ft., 3.935 Acres



Horizontal Scale = 1:50 Vertical Scale = 1:5



1400 EVERMAN PARKWAY, Ste. 197 • FT, WORTH, TEXAS 76140 TELEPHONE: (817) 744-7512 • FAX (817) 744-7548
TEXAS FIRM REGISTRATION NO. 10042504 WWW.TOPOGRAPHIC.COM

MARL B. BROWN MEXICO 18329

Michael Blake Brown, P.S. No. 18329 **JANUARY 14, 2016**

REVISION: WHIRLING WIND 11 FED COM INT DATE 703H-704H SITE PRO 03/17/16 DATE: FILE: CD WHIRLINGWIND11FEDCOM 703H-704H SITE PRO DRAWN BY: **GLH**

eog resources, inc.

1 OF 2

SHEET:

NOTES:

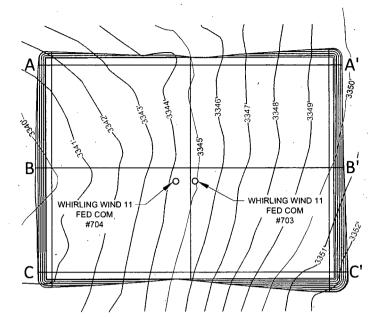
ORIGINAL DOCUMENT SIZE: 8.5" X 11"

ALL BEARINGS, DISTANCES, AND COORDINATE VALUES CONTAINED HEREIN ARE GRID BASED UPON THE NEW MEXICO STATE PLANE COORDINATE SYSTEM, EAST ZONE, U.S. SURVEY FEET, NORTH AMERICAN DATUM 1927.
CERTIFICATION IS MADE ONLY TO THE LOCATION OF THIS EASEMENT, IN RELATION TO THE EVIDENCE FOUND DURING A FIELD SURVEY, MADE ON THE GROUND, UNDER MY SUPERVISION, AND USING DOCUMENTATION PROVIDED BY EOG RESOURCES, INC, ONLY UTILITIES/EASEMENTS THAT WERE VISIBLE ON THE DATE OF THIS SURVEY, WITHIN/ADJOINING THIS EASEMENT, HAVE BEEN LOCATED AS SHOWN HEREON OF WHICH I HAVE KNOWLEDGE, THIS CERTIFICATION IS LIMITED TO THOSE PERSONS OR ENTITIES SHOWN ON THE FACE OF THIS PLAT AND IS NON-TRANSFERABLE, AND MADE FOR THIS TRANSACTION ONLY.

EXHIBIT 6

SCALE: 1"

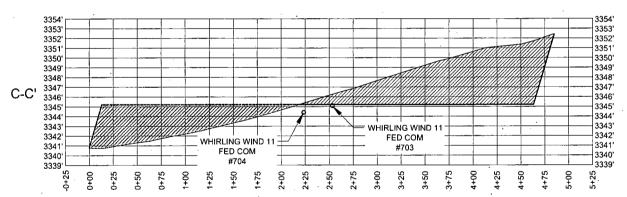
SECTION 11, TOWNSHIP 26-S, RANGE 33-E, N.M.P.M. LEA COUNTY, NEW MEXICO





Top of pad elevation: 3345.2227 Cut Slope: 33.33% 3.00:1 18.43° Fill Slope: 33.33% 3.00:1 18.43° Balance Tolerance (C.Y.): 0.00 Cut Swell Factor: 1,00 Fill Shrink Factor: 1.00


Pad Farthwork Volumes Cut: 223,393.6 C.F., 8,273.84 C.Y. Fill: 223,393.6 C.F., 8,273.84 C.Y. Balance Import: 0.0 C.F., 0.00 C.Y. Area: 171408.3 Sq.Ft., 3.935 Acres



Horizontal Scale = 1:50 Vertical Scale = 1:5



1400 EVERMAN PARKWAY, Ste. 197 • FT. WORTH, TEXAS 76140 TELEPHONE: (817) 744-7512 • FAX (817) 744-7548 TEXAS FIRM REGISTRATION NO. 10042504 eog resources, inc. WWW.TOPOGRAPHIC.COM



Michael Blake Brown, P.S. No. 18329 JANUARY 14, 2016

REVISION: WHIRLING WIND 11 FED COM INT DATE 703H-704H SITE PRO 03/17/16 DATE: FILE: CD WHIRLINGWIND11FEDCOM 703H-704H SITE PRO DRAWN BY: **GLH** SHEET: 2 OF 2

NOTES:

TIES:
ORIGINAL DOCUMENT SIZE: 8.5" X 11"
ALL BEARINGS, DISTANCES, AND COORDINATE VALUES CONTAINED HEREIN ARE GRID BASED UPON THE NEW MEXICO STATE PLANE
COORDINATE SYSTEM, EAST ZONE, U.S. SURVEY FEET, NORTH AMERICAN DATUM 1927.
CERTIFICATION IS MADE ONLY TO THE LOCATION OF THIS EASEMENT, IN RELATION TO THE EVIDENCE FOUND DURING A FIELD SURVEY,
MADE ON THE GROUND, UNDER MY SUPERVISION, AND USING DOCUMENTATION PROVIDED BY EOG RESOURCES, INC, ONLY
UTILITIES/EASEMENTS THAT WERE VISIBLE ON THE DATE OF THIS SURVEY, WITHIN/ADJOINING THIS EASEMENT, HAVE BEEN LOCATED AS
SHOWN HEREON OF WHICH I HAVE KNOWLEDGE. THIS CERTIFICATION IS LIMITED TO THOSE PERSONS OR ENTITIES SHOWN ON THE
FACE OF THIS PLAT AND IS NON-TRANSFERABLE, AND MADE FOR THIS TRANSACTION ONLY.