HOBBS OCD

District.J 1625 N. French Dr., Hobbs, NM 88240 Phone: (575) 393-6161

District III 1000 Rio Brazos Road, Aztec, NM 87410 Phone: (505) 334-6178 Fax: (505) 334-6170 District IV

1220 S. St. Francis Dr., Santa Fe, NM 87505 Phone: (505) 476-3460 Fax: (505) 476-3462

UL or lot no.

E

Phone: (575) 393-6161 Fax: (575) 393-0720

District II

811 S. First St., Artesia, NM 8821

Phone: (575) 748-1283 Fax: (575) 183-720

OIL CONSEDVA TION

1220 South St. Francis Dr. Santa Fe. NM 87505

Form C-102 Revised August 1, 2011

Submit one copy to appropriate District Office

☐ AMENDED REPORT


WELL LOCATION AND ACREAGE DEDICATION PLAT

30 - Oat	5-43544 Pool Sed	130 G	RAMARIDGE; BUN	& GRAING
* Property Code		° Well Number		
316229	RIC	1H		
'OGRID No.		^o Elevation		
6137	DEVON ENER	3414.9		

10 Surface Location Section Township Range Lot Idn Feet from the North/South line Feet from the East/West line County 23 S 34 E 2630 **NORTH** 300 WEST LEA

			11 Bot	ttom Hol	e Location It	Different From	m Surface		
UL or lot no.	Section 33	Township 22 S	Range 34 E	Lot Idn	Feet from the 330	North/South line NORTH	Feet from the 350	East/West line WEST	County LEA
Dedicated Acres	13 Joint or	r Infill	Consolidation	Code 15 Or	der No.				

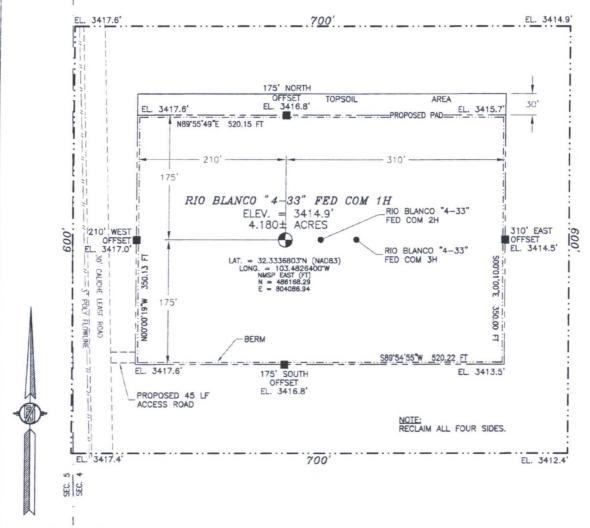
No allowable will be assigned to this completion until all interests have been consolidated or a non-standard unit has been approved by the division.





SITE MAP

NOTE: LATITUDE AND LONGITUDE COORDINATES ARE SHOWN USING THE NORTH AMERICAN DATUM OF 1983 (NAD83). LISTED NEW MEXICO STATE PLANE EAST COORDINATES ARE GRID (NAD83). BASIS OF BEARING AND DISTANCES USED ARE NEW MEXICO STATE PLANE EAST COORDINATES MODIFIED TO THE SURFACE



SCALE 1" = 120'
DIRECTIONS TO LOCATION
FROM THE INTERSECTION OF CR 21 (DELAWARE BASIN) AND
ANTELOPE RIDGE, GO WEST ON CR 21 APPROX. 0.6 OF A MILE. GO
NORTH ON 30' CALICHE LEASE ROAD APPROX. 0.5 OF A MILE, TURN
RIGHT AND GO EAST APPROX. 45' TO THE SOUTHWEST PAD CORNER
FOR THIS LOCATION.

DEVON ENERGY PRODUCTION COMPANY, L.P.

RIO BLANCO "4-33" FED COM 1H

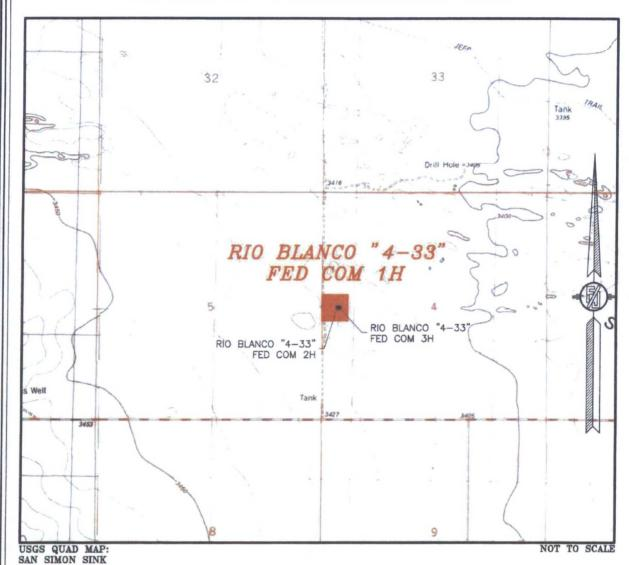
LOCATED 2630 FT. FROM THE NORTH LINE
AND 300 FT. FROM THE WEST LINE OF
SECTION 4, TOWNSHIP 23 SOUTH,
RANGE 34 EAST, N.M.P.M.

LEA COUNTY, STATE OF NEW MEXICO

FEBRUARY 16, 2015

SURVEY NO. 3674

SECTION 4, TOWNSHIP 23 SOUTH, RANGE 34 EAST, N.M.P.M. LEA COUNTY, STATE OF NEW MEXICO LOCATION VERIFICATION MAP



DEVON ENERGY PRODUCTION COMPANY, L.P.

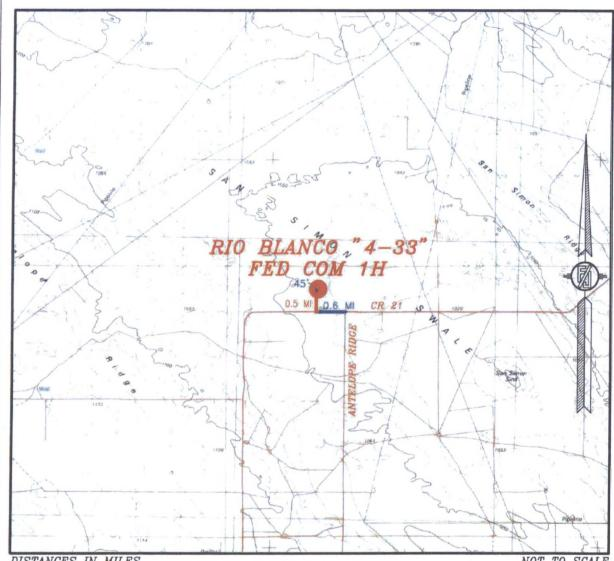
RIO BLANCO "4-33" FED COM 1H

LOCATED 2630 FT. FROM THE NORTH LINE
AND 300 FT. FROM THE WEST LINE OF
SECTION 4, TOWNSHIP 23 SOUTH,
RANGE 34 EAST, N.M.P.M.
LEA COUNTY, STATE OF NEW MEXICO

FEBRUARY 16, 2015

SURVEY NO. 3674

SECTION 4, TOWNSHIP 23 SOUTH, RANGE 34 EAST, N.M.P.M. LEA COUNTY, STATE OF NEW MEXICO VICINITY MAP



DISTANCES IN MILES

DIRECTIONS TO LOCATION
FROM THE INTERSECTION OF CR 21 (DELAWARE BASIN) AND
ANTELOPE RIDGE, GO WEST ON CR 21 APPROX. 0.6 OF A MILE. GO
NORTH ON 30' CALICHE LEASE ROAD APPROX. 0.5 OF A MILE, TURN
RIGHT AND GO EAST APPROX. 45' TO THE SOUTHWEST PAD CORNER
FOR THIS LOCATION.

DIRECTIONS TO LOCATION

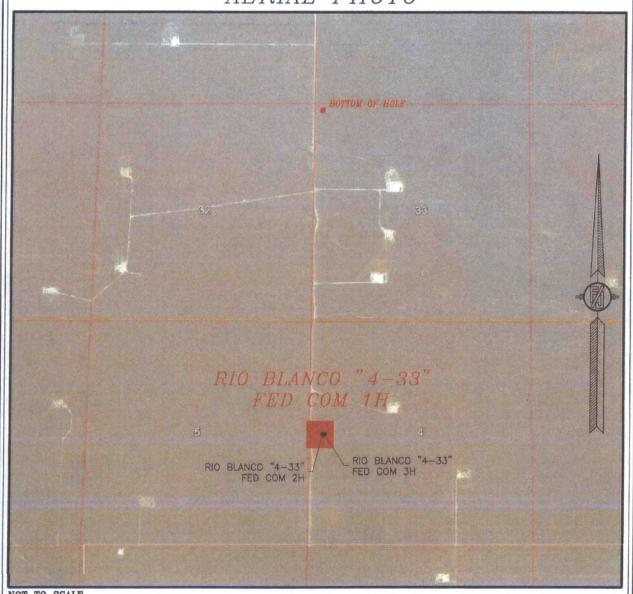
DEVON ENERGY PRODUCTION COMPANY, L.P.

RIO BLANCO "4-33" FED COM 1H LOCATED 2630 FT. FROM THE NORTH LINE AND 300 FT. FROM THE WEST LINE OF SECTION 4, TOWNSHIP 23 SOUTH, RANGE 34 EAST, N.M.P.M. LEA COUNTY, STATE OF NEW MEXICO

FEBRUARY 16, 2015

SURVEY NO. 3674

SECTION 4, TOWNSHIP 23 SOUTH, RANGE 34 EAST, N.M.P.M. LEA COUNTY, STATE OF NEW MEXICO AERIAL PHOTO



NOT TO SCALE AERIAL PHOTO: GOOGLE EARTH FEBRUARY 2014

DEVON ENERGY PRODUCTION COMPANY, L.P.

RIO BLANCO "4-33" FED COM 1H

LOCATED 2630 FT. FROM THE NORTH LINE

AND 300 FT. FROM THE WEST LINE OF

SECTION 4, TOWNSHIP 23 SOUTH,

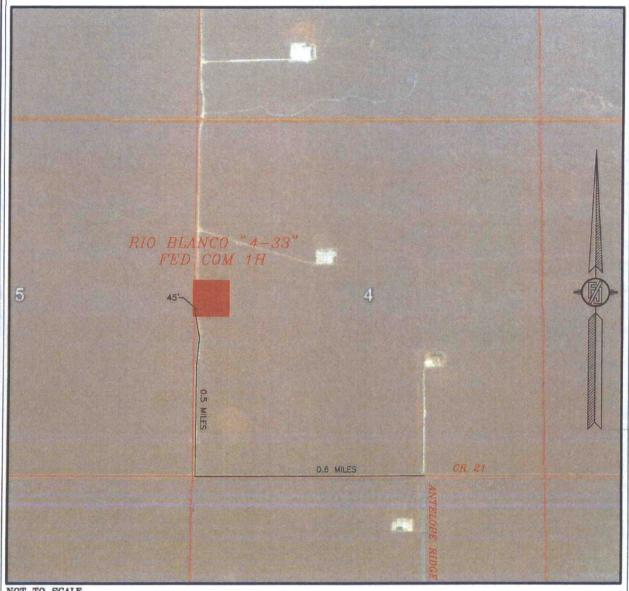
RANGE 34 EAST, N.M.P.M.

LEA COUNTY, STATE OF NEW MEXICO

FEBRUARY 16, 2015

SURVEY NO. 3674

SECTION 4, TOWNSHIP 23 SOUTH, RANGE 34 EAST, N.M.P.M. LEA COUNTY, STATE OF NEW MEXICO ACCESS AERIAL ROUTE MAP



NOT TO SCALE AERIAL PHOTO: GOOGLE EARTH FEBRUARY 2014

DEVON ENERGY PRODUCTION COMPANY, L.P.

RIO BLANCO "4-33" FED COM 1H

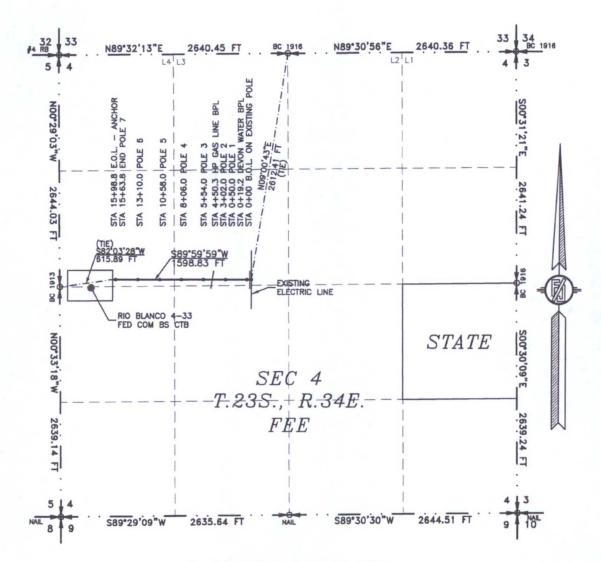
LOCATED 2630 FT. FROM THE NORTH LINE
AND 300 FT. FROM THE WEST LINE OF
SECTION 4, TOWNSHIP 23 SOUTH,
RANGE 34 EAST, N.M.P.M.
LEA COUNTY, STATE OF NEW MEXICO

FEBRUARY 16, 2015

SURVEY NO. 3674

ELECTRIC LINE PLAT (400622E)
ELECTRIC LINE FROM AN EXISTING ELECTRIC LINE TO RIO BLANCO 4-33 FED COM BS CTB

DEVON ENERGY PRODUCTION COMPANY, L.P. CENTERLINE SURVEY OF AN ELECTRIC LINE CROSSING SECTION 4, TOWNSHIP 23 SOUTH, RANGE 34 EAST, N.M.P.M. LEA COUNTY, STATE OF NEW MEXICO JANUARY 6, 2016



SEE NEXT SHEET (2-4) FOR DESCRIPTION



GENERAL NOTES

1.) THE INTENT OF THIS ROUTE SURVEY IS TO ACQUIRE AN EASEMENT.

2.) BASIS OF BEARING IS NMSP EAST MODIFIED TO SURFACE COORDINATES.

SURVEYOR CERTIFICATE

I, FILIMON F. JARAMILLO, A NEW MEXICO PROFESSIONAL SURVEYOR NO. 12797, HEREBY CERTIFY THAT L-HAVE GONDUCTED AND AM RESPONSIBLE FOR THIS SURVEY, THAT THIS SURVEY IS TRUE AND CORRECT TO THE BEST OF MY KNOWLEDGE AND BELIEF, AND THAT THIS SURVEY AND PLAT MEET THE MINIMUM STANDARDS FOR LAND SURVEYING IN THE STATE OF NEW MEXICO.

IN WITNESS WHEREOF, THIS CERTIFICATE IS EXECUTED AT CARLSBAD,

NEW MEXICO, THIS

MADRON SURVEYING, INC. 301 SOUTH CANAL CARLSBAD, NEW MEXICO 88220 Phone (575) 234-3341

SHEET: 1-4

MADRON SURVEYING,

PNILMON INC. 301 SOUTH CANAL CARLSBAD,

SURVEY NO. 4426A

NEW MEXICO

ELECTRIC LINE PLAT (400622E)

ELECTRIC LINE FROM AN EXISTING ELECTRIC LINE TO RIO BLANCO 4-33 FED COM BS CTB

DEVON ENERGY PRODUCTION COMPANY, L.P. CENTERLINE SURVEY OF AN ELECTRIC LINE CROSSING SECTION 4, TOWNSHIP 23 SOUTH, RANGE 34 EAST, N.M.P.M. LEA COUNTY, STATE OF NEW MEXICO JANUARY 6, 2016

DESCRIPTION

A STRIP OF LAND 30 FEET WIDE CROSSING FEE LAND IN SECTION 4, TOWNSHIP 23 SOUTH, RANGE 34 EAST, N.M.P.M., LEA COUNTY, STATE OF NEW MEXICO AND BEING 15 FEET EACH SIDE OF THE FOLLOWING DESCRIBED CENTERLINE SURVEY:

BEGINNING AT A POINT WITHIN THE SE/4 NW/4 OF SAID SECTION 4, TOWNSHIP 23 SOUTH, RANGE 34 EAST, N.M.P.M., WHENCE THE NORTH QUARTER CORNER OF SAID SECTION 4, TOWNSHIP 23 SOUTH, RANGE 34 EAST, N.M.P.M. BEARS NO9°00'43"E, A DISTANCE OF 2612.41 FEET;

THENCE S89*59'59"W A DISTANCE OF 1598.83 FEET THE TERMINUS OF THIS CENTERLINE SURVEY, WHENCE THE WEST QUARTER CORNER OF SAID SECTION 4, TOWNSHIP 23 SOUTH, RANGE 34 EAST, N.M.P.M. BEARS S82'03'28"W, A DISTANCE OF 615.89 FEET;

SAID STRIP OF LAND BEING 1598.83 FEET OR 96.90 RODS IN LENGTH, CONTAINING 1.101 ACRES MORE OR LESS AND BEING ALLOCATED BY FORTIES AS FOLLOWS:

SE/4 NW/4

HP)

888.84 L.F.

53.87 RODS

0.612 ACRES

SW/4 NW/4

709.99 L.F.

43.03 RODS

0.489 ACRES

SURVEYOR CERTIFICATE

GENERAL NOTES 1.) THE INTENT OF THIS ROUTE SURVEY IS TO ACQUIRE AN EASEMENT.

2.) BASIS OF BEARING IS NMSP EAST MODIFIED TO SURFACE COORDINATES.

I, FILIMON F. JARAMILLO, A NEW MEXICO PROFESSIONAL SURVEYOR NO. 12797, HEREBY CERTIFY THAT I HAVE—GONDUCTED AND AM RESPONSIBLE FOR THIS SURVEY, THAT THIS SURVEY IS TRUE AND CORRECT TO THE BEST OF MY KNOWLEDGE AND BELIEF, AND THAT THIS SURVEY AND PLAT MEET THE MINIMUM STANDARDS FOR LAND SURVEYING IN THE STATE OF NEW MEXICO.

IN WITNESS WHEREOF, THIS CERTIFICATE IS EXECUTED AT CARLSBAD,

NEW MEXICO, THIS DE DAY OF JANUARY 2016

JARLUHI DE PUSON 2797

MADRON SURVEYING, INC. 301 SOUTH CANAL CARLSBAD, NEW MEXICO 88220 Phone (575) 234-3341

SURVEY NO. 4426A

SHEET: 2-4

MADRON SURVEYING

INC. 301 SOUTH CANAL CARLSBAD,

PLIMON P.

NEW MEXICO

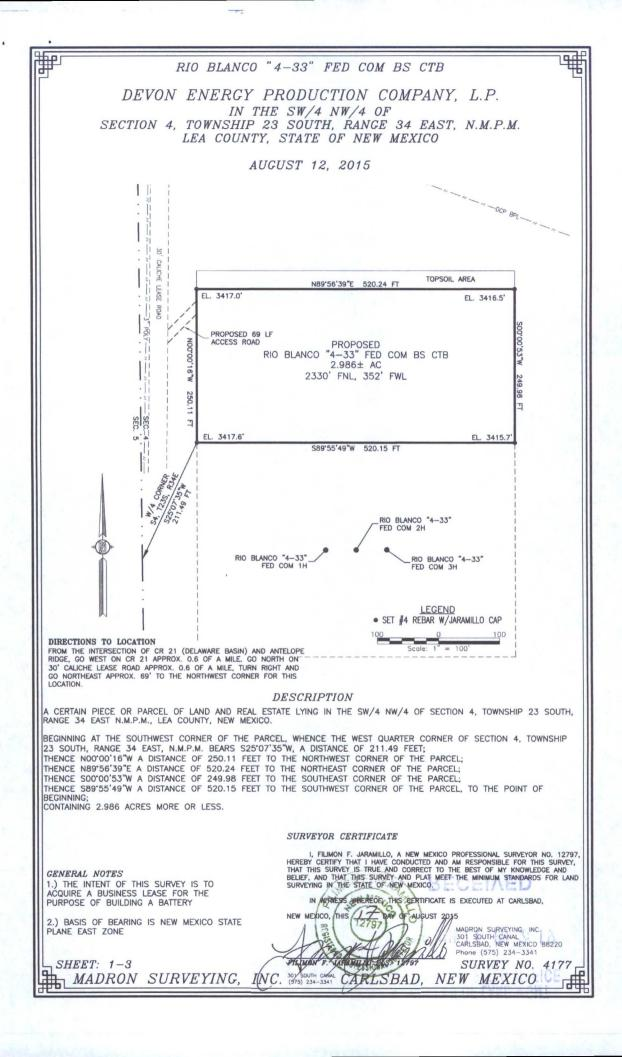
ELECTRIC LINE PLAT (400622E)
ELECTRIC LINE FROM AN EXISTING ELECTRIC LINE TO RIO BLANCO 4-33 FED COM BS CTB DEVON ENERGY PRODUCTION COMPANY, L.P. CENTERLINE SURVEY OF AN ELECTRIC LINE CROSSING SECTION 4, TOWNSHIP 23 SOUTH, RANGE 34 EAST, N.M.P.M. LEA COUNTY, STATE OF NEW MEXICO JANUARY 6, 2016 Drill Hole 0349 B.O.L. STA 0+00 EXISTING ELECTRIC LINE RIO BLANCO 4-33 FED COM BS CTB SEC 4 T.23S., R.34E. Tank 3427 RECEIVED SURVEY NO. 4426A SHEET: 3-4 MADRON SURVEYING, INC. 301 SOUTH CANAL CARLSBAD, NEW MEXICO

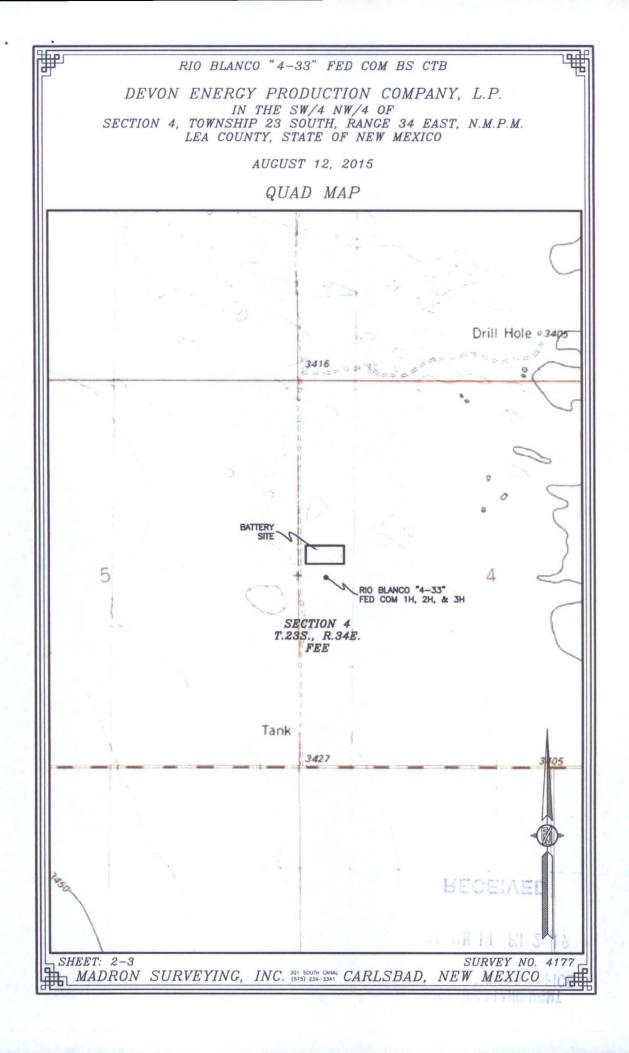
ELECTRIC LINE PLAT (400622E)
ELECTRIC LINE FROM AN EXISTING ELECTRIC LINE TO RIO BLANCO 4-33 FED COM BS CTB

DEVON ENERGY PRODUCTION COMPANY, L.P. CENTERLINE SURVEY OF AN ELECTRIC LINE CROSSING SECTION 4, TOWNSHIP 23 SOUTH, RANGE 34 EAST, N.M.P.M. LEA COUNTY, STATE OF NEW MEXICO JANUARY 6, 2016



SURVEY NO. 4426A SHEET: 4-4 MADRON SURVEYING, INC. 301 SOUTH CANAL CARLSBAD, NEW MEXICO





RIO BLANCO "4-33" FED COM BS CTB

DEVON ENERGY PRODUCTION COMPANY, L.P. IN THE SW/4 NW/4 OF
SECTION 4, TOWNSHIP 23 SOUTH, RANGE 34 EAST, N.M.P.M.
LEA COUNTY, STATE OF NEW MEXICO

AUGUST 12, 2015

