District I
1625 N. French Dr., Hobbs, NM 88240
Phone: (575) 393-6161 Fax: (575) 393-0720
District II
811 S. First St., Artesia, NM 88210
Phone: (575) 748-1283 Fax: (575) 748-9720
District III
1000 Rio Brazos Road, Aztec, NM 87410
Phone: (505) 334-6178 Fax: (505) 334-6170
District IV
1220 S. St. Francis Dr., Santa Fe, NM 87505
Phone: (505) 476-3460 Fax: (505) 476-3462

State of New Mexico Energy, Minerals & Natural Resources Department OIL CONSERVATION DIVISION BS OCD 1220 South St. Francis Dr.

220 South St. Francis Dr.

Santa Fe, NM 87505 JUN **0 6** 2016

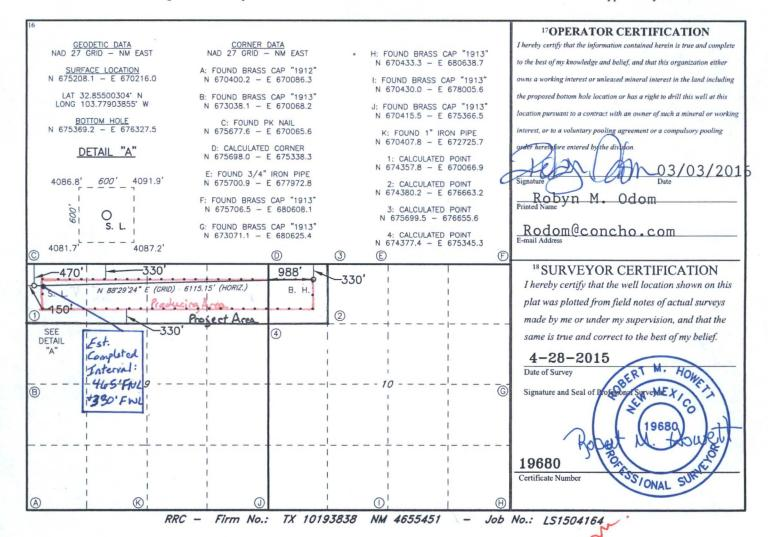
Form C-102 Revised August 1, 2011 Submit one copy to appropriate District Office

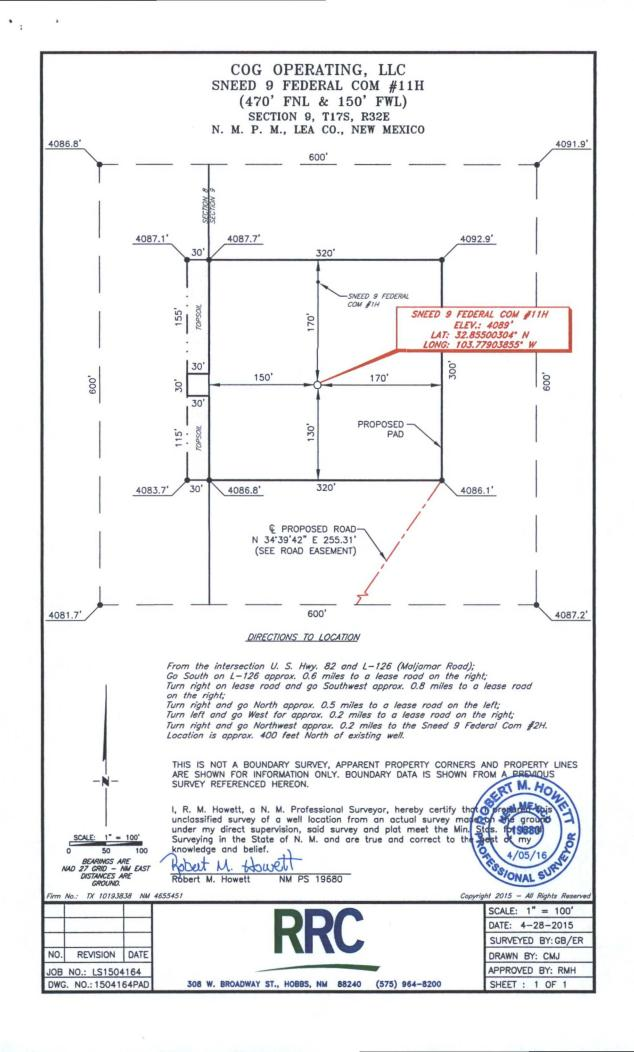
☐ AMENDED REPORT

RECEIVED

30-025- \(\sigma 3789 \) 44500 MALJAMAR; \(\sigma FSO), \text{ WEST} \) \(\kappa \) 44500 SProperty Name 6 Well Number 40134 SNEED 9 FEDERAL COM 11H				CLL L		AND ACI	REAGE DEDIC			
40134 SNEED 9 FEDERAL COM 70GRID NO. 229137 COG OPERATING, LLC 10 Surface Location UL or lot no. Section Township Range Lot Idn Feet from the North/South line Feet From the East/West line County D 9 17S 32E 470 NORTH 150 WEST LEA 11 Bottom Hole Location If Different From Surface UL or lot no. Section Township Range Lot Idn Feet from the North/South line Feet from the East/West line County D 9 17S 32E 470 NORTH 150 WEST LEA	1,	alle		2 Pool Code		³ Pool Name				
40134 SNEED 9 FEDERAL COM 70GRID NO. 229137 COG OPERATING, LLC 10 Surface Location UL or lot no. Section Township Range Lot Idn Feet from the North/South line Feet From the East/West line County D 9 17S 32E 470 NORTH 150 WEST LEA 11 Bottom Hole Location If Different From Surface UL or lot no. Section Township Range Lot Idn Feet from the North/South line Feet from the East/West line County D 9 17S 32E 470 NORTH 150 WEST LEA	30-02	25-4	132464		44500	N	MALJAMAR: Y	YESO, WES	Т	K3
70GRID NO. 229137 COG OPERATING, LLC 10 Surface Location UL or lot no. Section Township Range Lot Idn Feet from the North/South line Feet From the East/West line County D 9 17S 32E 470 NORTH 150 WEST LEA 11 Bottom Hole Location If Different From Surface UL or lot no Section Township Range Lot Idn Feet from the North/South line Feet from the East/West line County 12 Power Surface UL or lot no Section Township Range Lot Idn Feet from the North/South line Feet from the East/West line County	⁴ Property Code ⁵ Property Name									
COG OPERATING, LLC 4089'	40134	4			SNE	ED 9 FEI	DERAL COM			11H
UL or lot no. Section Township Range Lot Idn Feet from the North/South line Feet From the East/West line County D 9 17S 32E 470 NORTH 150 WEST LEA 11 Bottom Hole Location If Different From Surface UL or lot no Section Township Range Lot Idn Feet from the North/South line Feet from the East/West line County	7 OGRID NO. 8 Operator Name									
UL or lot no. Section Township Range Lot Idn Feet from the North/South line Feet From the East/West line County D 9 17S 32E 470 NORTH 150 WEST LEA 11 Bottom Hole Location If Different From Surface UL or lot no Section Township Range Lot Idn Feet from the North/South line Feet from the East/West line County	22913	37 1			COG OPERATING, LLC					4089'
D 9 17S 32E 470 NORTH 150 WEST LEA 11 Bottom Hole Location If Different From Surface UL or lot no Section Township Range Lot Idn Feet from the North/South line Feet from the East/West line County						10 Surface	Location			
11 Bottom Hole Location If Different From Surface UL or lot no Section Township Range Lot Idn Feet from the North/South line Feet from the East/West line County	UL or lot no.	Section	Township	Range	Lot Idn	Feet from the	North/South line	Feet From the	East/West line	County
UL or lot no Section Township Range Lot Idn Feet from the North/South line Feet from the East/West line County	D	9	17S	32E		470	NORTH	150	WEST	LEA
7				11]	Bottom Ho	le Location	If Different Fro	om Surface		
D / 10 17S 32E 330 NORTH 988 WEST LEA	UL or lot no.	Section	Township	Range	Lot Idn	Feet from the	North/South line	Feet from the	East/West line	County
	D /	10	17S	32E		339 \	NORTH	988	WEST	LEA
12 Dedicated Acres 13 Joint or Infill 14 Consolidation Code 15 Order No.	2 Dedicated Acres	13 Joint	or Infill 14 C	onsolidation	Code 15 Ord	der No.				
200 -01 01	200 -016	1								

No allowable will be assigned to this completion until all interest have been consolidated or a non-standard unit has been approved by the division.





VICINITY MAP

NOT TO SCALE



SECTION 9, TWP. 17 SOUTH, RGE. 32 EAST, N. M. P. M., LEA CO., NEW MEXICO

OPERATOR: COG Operating, LLC

LEASE: Sneed 9 Federal Com WELL NO.: 11H

LOCATION: 470' FNL & 150' FWL ELEVATION: 4089'

Firm No.: TX 10193838 NM 4655451

Copyright 2015 - All Rights Reserved

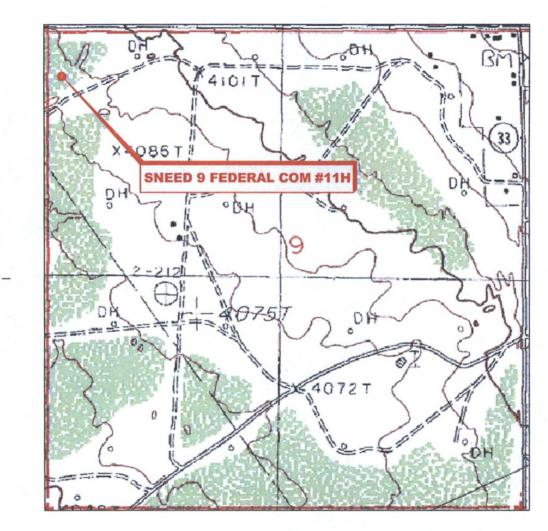
SCALE: NTS

REVISION DATE NO. JOB NO.: LS1504164 DWG. NO.: 1504164VM

DATE: 4-28-2015 SURVEYED BY: GB/ER DRAWN BY: CMJ APPROVED BY: RMH SHEET: 1 OF 1

308 W. BROADWAY ST., HOBBS, NM 88240 (575) 964-8200

LOCATION VERIFICATION MAP



SECTION 9, TWP. 17 SOUTH, RGE. 32 EAST, N. M. P. M., LEA CO., NEW MEXICO

OPERATOR: COG Operating, LLC

LEASE: Sneed 9 Federal Com

WELL NO.: 11H

ELEVATION: 4089'

LOCATION: 470' FNL & 150' FWL

CONTOUR INTERVAL: 10'

USGS TOPO. SOURCE MAP:

Maljamar, NM (P. E. 1985)

Firm No.: TX 10193838 NM 4655451

Copyright 2015 - All Rights Reserved

NO. REVISION DATE
JOB NO.: LS1504164

DWG. NO.: 1504164LVM

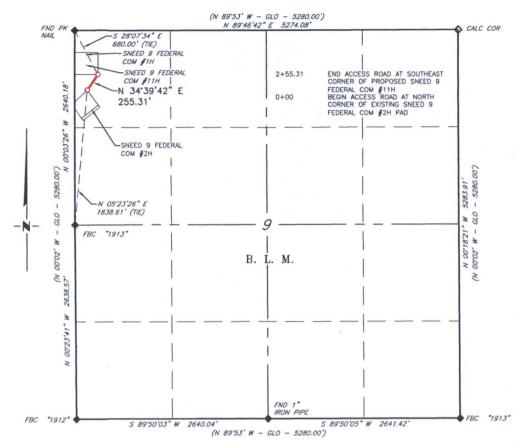
RRC

308 W. BROADWAY ST., HOBBS, NM 88240 (575) 964-8200

SCALE: 1" = 1000'
DATE: 4-28-2015
SURVEYED BY: GB/ER
DRAWN BY: CMJ
APPROVED BY: RMH

SHEET: 1 OF 1

COG OPERATING, LLC. PROPOSED ACCESS ROAD FOR THE SNEED FEDERAL COM #11H SECTION 9, T17S, R32E N. M. P. M., LEA CO., NEW MEXICO



DESCRIPTION

A strip of land 30 feet wide, being 255.31 feet or 15.473 rods in length, lying in Section 9, Township 17 South, Range 32 East, N. M. P. M., Lea County, New Mexico, being 15 feet left and 15 feet right of the following described survey of a centerline across B. L. M. lands:

BEGINNING at Engr. Sta. 0+00, a point in the Northwest quarter of Section 9, which bears N 05'23'26" E, 1,838.61 feet from a brass cap, stamped "1913", found for the West quarter corner of Section 9;

Thence N 34'39'42" E, 255.31 feet, to Engr. Sta. 2+55.31, a point, the End of Survey, which bears S 28°07'34" E, 680.00 feet from a pk nail, found for the Northwest corner of Section 9.

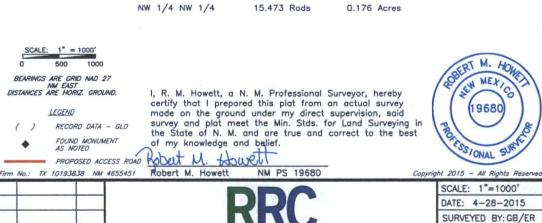
Said strip of land contains 0.176 acres, more or less and is allocated by forties as follows:

REVISION

JOB NO.: LS1504164 DWG. NO.: 1504164RD

DRAWN BY: CMJ APPROVED BY: RMH

SHEET: 1 OF 1



308 W. BROADWAY ST., HOBBS, NM 88240 (575) 964-8200

