District I 1625 N. French Dr., Hobbs, NM 88240 Phone: (575) 393-6161 Fax: (575) 393-0720 District II 811 S. First St., Artesia, NM 88210 Phone: (575) 748-1283 Fax: (575) 748-9720 District III 1000 Rio Brazos Road, Aztec, NM 87410 Phone: (505) 334-6178 Fax: (505) 334-6170 1220 S. St. Francis Dr., Santa Fe, NM 87505 Phone: (505) 476-3460 Fax: (505) 476-3462

State of New Mexico Energy, Minerals & Natural Resources Department

OIL CONSERVATION DIVISION BBS OC Submit one copy to appropriate 1220 South St. Francis Dr.

Santa Fe, NM 87505

JUN 1 7 2016

AMENDED REPORT

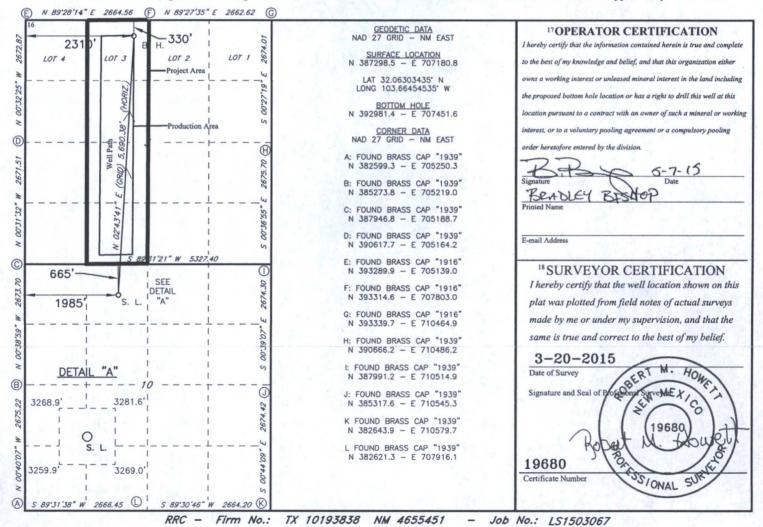
Revised August 1, 2011

Form C-102

District Office

WELL LOCATION AND ACREAGE DEDICATION PLAT 97838 JENNINGS UPPER BONE SPRING SHALE 5 Property Name Well Number RED HILLS WEST UNIT 15H 8 Operator Name 7 OGRID NO 9 Elevation MEWBOURNE OIL COMPANY 14744 3267 <sup>10</sup> Surface Location UL or lot no. Feet from the North/South line Feet From the East/West line Section Township Range County 10 **26S** 32E 665 NORTH 1985 WEST LEA 11 Bottom Hole Location If Different From Surface East/West line UL or lot no Feet from the North/South line Feet from the Township Range County 3 26S 32E 330 NORTH 2310 WEST LEA 13 Joint or Infill 12 Dedicated Acres 14 Consolidation Code 15 Order No. 160

No allowable will be assigned to this completion until all interest have been consolidated or a non-standard unit has been approved by the division.

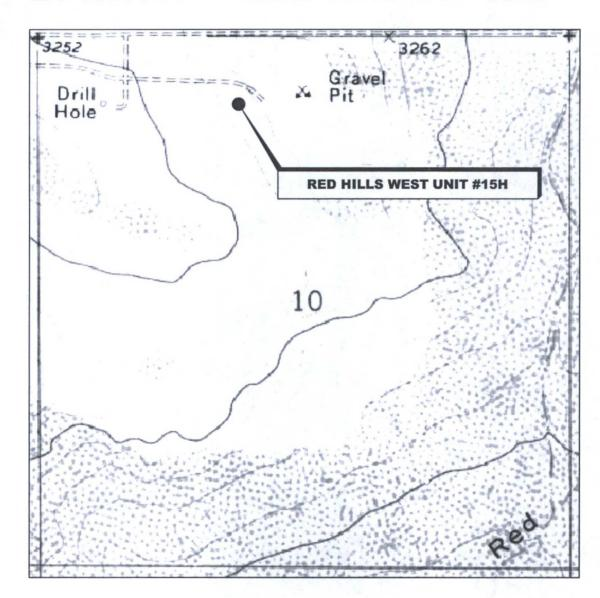


On Site Survey
Mewbourne Oil Company
Red Hills West Unit #015H
665' FNL & 1985' FWL (SHL)
Sec 10-T26S-R32E
Lea County, New Mexico

An on-site survey was conducted for the Red Hills West Unit #015H on March 12, 2015. Those in attendance were Ben Sturgill with Mewbourne Oil Company, RRC Surveying, and Trish Badbear with the Bureau of Land Management.

· Exhibit "3" MEWBOURNE OIL COMPANY RED HILLS WEST UNIT #15H (665' FNL & 1985" FWL) SECTION 10, T26S, R32E N. M. P. M., LEA CO., NEW MEXICO RED HILLS WEST UNIT #002H 3281.6 3268.9' 600' RED HILLS WEST UNIT 3 #4H 3274.4 3269.2' 280 RED HILLS WEST UNIT #15H ELEV.: 3183' LAT: 32.06303435° N 170 LONG: 103.66454535° W 170 110 340 600 600 340, **PROPOSED** PAD 70. 3261.7 3267.1 30, TOPSOIL 30, 280' 3261.9 3266.0' 600' 3259.9' 3269.0' DIRECTIONS TO LOCATION From the intersection of County Road 1 (Orla Road) and Pipeline Road take right; Go East for approx. 0.5 miles to a lease road on the right; Turn right and go South approx. 386 feet to Red Hills West Unit #002H; Location is approx. 335 feet South of existing well. BEARINGS ARE 27 GRID - NM EAST DISTANCES ARE GROUND. TX 10193838 NM 4655451 Copyright 2014 - All Rights Reserve SCALE: 1" = 100 DATE: 3-20-15 SURVEYED BY: ML/AA REVISION DATE DRAWN BY: JC APPROVED BY: RMH JOB NO.: LS1503067 DWG. NO.: 1503067PAD 308 W. BROADWAY ST., HOBBS, NM 88240 (575) 964-8200 SHEET: 1 OF 1

## LOCATION VERIFICATION MAP



SECTION 10, TWP. 26 SOUTH, RGE. 32 EAST, N. M. P. M., LEA COUNTY, NEW MEXICO

OPERATOR: Mewbourne Oil Company

LEASE: Red Hills West Unit

WELL NO.: 15H

ELEVATION: 3183'

LOCATION: 665' FNL & 1985' FWL

CONTOUR INTERVAL: 10'

USGS TOPO. SOURCE MAP:

Paduca Breaks West, NM (1973)

Copyright 2015 - All Rights Reserved

Firm No.: TX 10193838 NM 4655451

SCALE: N.T.S. DATE: 3-20-15

SURVEYED BY: BK

DRAWN BY: JC

APPROVED BY: RMH

SHEET: 1 OF 1

NO. DATE REVISION JOB NO.: LS1503067 DWG. NO.: 1503067LVM

308 W. BROADWAY ST., HOBBS, NM 88240 (575) 964-8200

## VICINITY MAP

NOT TO SCALE



SECTION 10, TWP. 26 SOUTH, RGE. 32 EAST, N. M. P. M., LEA COUNTY, NEW MEXICO

OPERATOR: Mewbourne Oil Company

LEASE: Red Hills West Unit

WELL NO.: 15H

LOCATION: 665' FNL & 1985' FWL

ELEVATION: 3183'

Firm No.: TX 10193838 NM 4655451

RRC

NO. REVISION DATE

JOB NO.: LS1503067 DWG. NO.: 1503067VM

308 W. BROADWAY ST., HOBBS, NM 88240

(575) 964-8200

Copyright 2015 - All Rights Reserved


SCALE: N.T.S. DATE: 3-20-15

SURVEYED BY: ML/AA

DRAWN BY: JC


APPROVED BY: RMH

SHEET: 1 OF 1





19.06" N 103°39'54.25" W elev



Surface Location Red Hills West Unit #015H Sec 10 T26S R32E

O Drilling (Well Start)

Abandoned Location (Permit)

Gas Well

Oil Well

Oil and Gas Well

Other (Observation, etc)

Injection Well

Suspended

Plugged Gas Well

Plugged Oil Well


Plugged Oil and Gas

Dry Hole (No Shows)

Dry Hole w/Gas Show

Ory Hole w/Oil Show

Dry Hole w/Oil and Gas



Bottom Hole Location Red Hills West Unit #015H BHL: Sec 3 T26S R32E

O Suspended
Plugged Gas Well
Plugged Oil Well
Plugged Oil and Gas

Dry Hole (No Shows)

Dry Hole w/Gas Show
Dry Hole w/Oil Show

Dry Hole w/Oil and Gas