1625 N. French Dr., Hobbs, NM 88240 Phone: (575) 393-6161 Fax: (575) 393-0720 811 S. First St., Artesia, NM 38210 Phone: (575) 748-1283 Fax: (575) 748-9720 District III 1000 Rio Brazos Road, Aztec, NM 87410 Phone: (505) 334-6178 Fax: (505) 334-6170 1220 S. St. Francis Dr., Santa Fe, NM 87505 Phone: (505) 476-3460 Fax: (505) 476-3462

API Numbe

State of New Mexico

Energy, Minerals & Natural Resources Department OCD OIL CONSERVATION DIVISION

JUN 3 0 2016 1220 South St. Francis Dr. Santa Fe, NM 87505

Form C-102 Revised August 1, 2011 Submit one copy to appropriate District Office

☐ AMENDED REPORT

RECEIVED

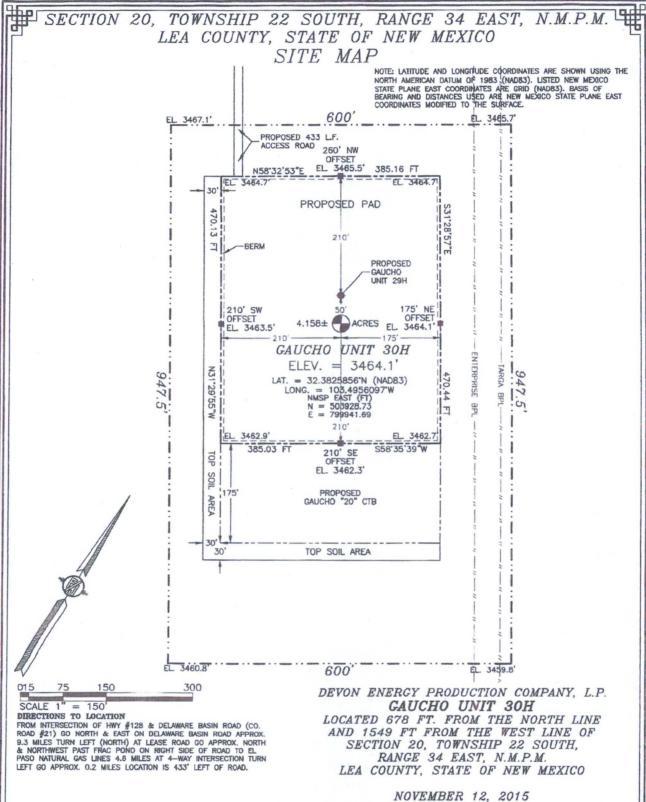
WELL LOCATION AND ACREAGE DEDICATION PLAT Pool Code 97922 WC-025 G-06 S223421L; BONE SPRING

Well Number Property Name **GAUCHO UNIT** 30H OGRID No. ⁸ Operator Name Elevation 6137 DEVON ENERGY PRODUCTION COMPANY, L.P. 3464.1

¹⁰ Surface Location UL or lot no. Feet from the North/South line Feet from the East/West line Section Township Range Lot Idn County 20 22 S 34 E 678 NORTH 1549 WEST LEA C ^u Bottom Hole Location If Different From Surface UL or let no. Section Township Range Lot Idn Feet from the North/South line Feet from the East/West line County 22 S SOUTH 2280 WEST LEA N 20 34 E 330 12 Dedicated Acres ¹³ Joint or Infill 14 Consolidation Code order No. 160

No allowable will be assigned to this completion until all interests have been consolidated or a non-standard unit has been approved by the PP: 930 FNI & 1600 FWI

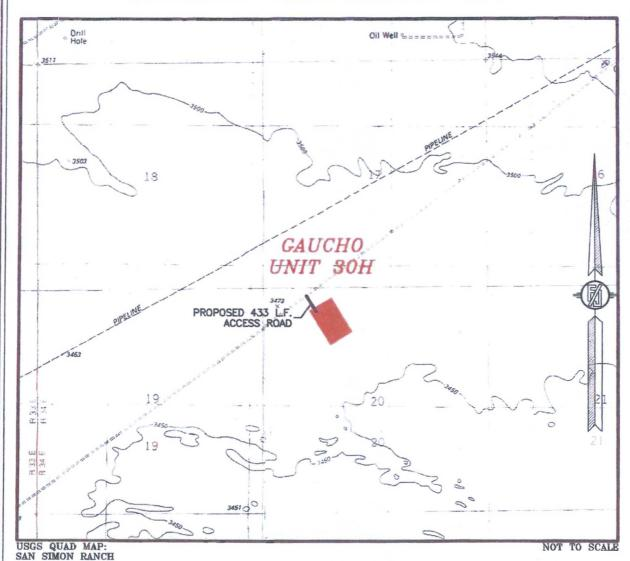
N89*35'49"	E 2633.38_FT N89'34'16"E	2639.80 FT	"OPERATOR CERTIFICATION
SURFACE LOCATION 1549' NW CORNER SEC. 20 LAT. = 32.3844523'N LONG. = 103.5006223'W NMSP EAST (FT) N = 504595.75 E = 798388.98	N/4 CORNER SEC. 20 LAT. = 32/3844466'N LONG. = 103.4920936'W NMSP EAST (FT) N = 504614.27 E = 801021.83 GAUCHO UNIT SOH ELEV. = 3464.1' LAT. = 32.3825856'N (NAD83) LONG. = 103.495609 PW NMSP EAST (FT) N = 503928.73 E = 799941.69	NE CORNER SEC. 20 LAT. = 32.3844435'N LONG. = 103.4835441'W NMSP EAST (FT) N = 504634.03 E = 803661.09	I hereby certify that the information contained herein is true and complete to the best of my knowledge and belief, and that this organization either owns a working interest or unleased mineral interest in the land including the proposed bottom hole location or has a right to drill this well at this location pursuant to a contract with an owner of such a mineral or working interestop to a voluntary goalling agreement or a compulsory pooling order hereofore entered by the division. 12/9/2015 Signature Date Date David H. Cook Printed Name
W/4 CORNER SEC. 20 LAT. = 32.3771965'N LONG. = 103.5006384'W NMSP EAST (FT) N = 501956.01 E = 798404.55 SW CORNER SEC. 20 LAT. = 32.3699366'N LONG. = 103.5006503'W NMSP EAST (FT) N = 499314.79 E = 798421.43	NOTE: LATITUDE AND LONGITUDE COORDINATES ARE SHOWN USING THE NORTH AMERICAN DATUM OF 1983 (NAUDS.). LISTED NEW MEXICO STATE PLANE EAST COORDINATES ARE GRID (NAUBS.). BASIS OF BEARING AND DISTANCES USED ARE NEW MEXICO STATE PLANE EAST COORDINATES MODIFIED TO THE SURFACE. BOTTOM OF HOLE LAT. = 32.3708399'N LONG. = 103.4932657W NMSP EAST (FT) N = 499661.22 E = 800698.85 CF HOLE E = 800698.85 E	E/4 CORNER SEC. 20 LAT. = 32.3771852'N LONG. = 103.4835548'W NMSP EAST (FT) N = 501993.36 E = 803678.74 SE CORNER SEC. 20 LAT. = 32.3699343'N LONG. = 103.4836025'W NMSP EAST (FT) N = 499355.33 E = 803684.98	david.cook@dvn.com E-mail Address IBSURVEYOR CERTIFICATION I hereby certify that the well location shown on this plat was plotted from field notes of actual surveys made by me or under my supervision, and that the same is true and correct to the best of my belief. NOVEMBER 12, 2015 Date of Survey Signature and Scalof Professional surveyor Certificate Number. FILINTON F JARAMILLO, PLS 12797 SURVEY NO. 3537B



SURVEY NO. 3537B

MADRON SURVEYING, INC. 301 SOUTH CANAL CARLSBAD, NEW MEXICO

SECTION 20, TOWNSHIP 22 SOUTH, RANGE 34 EAST, N.M.P.M. LEA COUNTY, STATE OF NEW MEXICO LOCATION VERIFICATION MAP



DEVON ENERGY PRODUCTION COMPANY, L.P. GAUCHO UNIT 30H

LOCATED 678 FT. FROM THE NORTH LINE AND 1549 FT FROM THE WEST LINE OF SECTION 20, TOWNSHIP 22 SOUTH, RANGE 34 EAST, N.M.P.M. LEA COUNTY, STATE OF NEW MEXICO

NOVEMBER 12, 2015

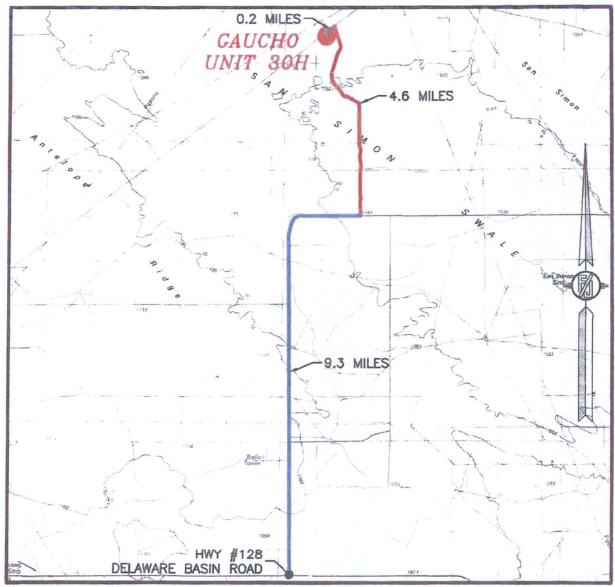
SURVEY NO. 3537B

MADRON SURVEYING, INC. 301 SOLITH CANAL CARLSBAD, NEW MEXICO

SECTION 20, TOWNSHIP 22 SOUTH, RANGE 34 EAST, N.M.P.M.

LEA COUNTY, STATE OF NEW MEXICO

VICINITY MAP



DISTANCES IN MILES

NOT TO SCALE

DIRECTIONS TO LOCATION FROM INTERSECTION OF HWY #128 & DELAWARE BASIN ROAD (CO. ROAD #21) GO NORTH & EAST ON DELAWARE BASIN ROAD APPROX. 9.3 MILES TURN LEFT (NORTH) AT LEASE ROAD GO APPROX. NORTH & NORTHWEST PAST FRAC POND ON RIGHT SIDE OF ROAD TO EL PASO NATURAL GAS LINES 4.6 MILES AT 4-WAY INTERSECTION TURN LEFT GO APPROX. 0.2 MILES LOCATION IS 433' LEFT OF ROAD.

DEVON ENERGY PRODUCTION COMPANY, L.P.

GAUCHO UNIT 30H


LOCATED 678 FT. FROM THE NORTH LINE
AND 1549 FT FROM THE WEST LINE OF
SECTION 20, TOWNSHIP 22 SOUTH,
RANGE 34 EAST, N.M.P.M.
LEA COUNTY, STATE OF NEW MEXICO

NOVEMBER 12, 2015

SURVEY NO. 3537B

MADRON SURVEYING, INC. 50 SOUTH CARLSBAD, NEW MEXICO

SECTION 20, TOWNSHIP 22 SOUTH, RANGE 34 EAST, N.M.P.M. LEA COUNTY, STATE OF NEW MEXICO AERIAL PHOTO



NOT TO SCALE AERIAL PHOTO: GOOGLE EARTH APR. 2014

DEVON ENERGY PRODUCTION COMPANY, L.P. GAUCHO UNIT 30H


LOCATED 678 FT. FROM THE NORTH LINE AND 1549 FT FROM THE WEST LINE OF SECTION 20, TOWNSHIP 22 SOUTH, RANGE 34 EAST, N.M.P.M. LEA COUNTY, STATE OF NEW MEXICO

NOVEMBER 12, 2015

SURVEY NO. 3537B

MADRON SURVEYING, INC. 301 SOUTH CANAL CARLSBAD, NEW MEXICO

SECTION 20, TOWNSHIP 22 SOUTH, RANGE 34 EAST, N.M.P.M. LEA COUNTY, STATE OF NEW MEXICO AERIAL ACCESS ROUTE MAP



NOT TO SCALE AERIAL PHOTO: GOOGLE EARTH APR. 2014 DEVON ENERGY PRODUCTION COMPANY, L.P. GAUCHO UNIT 30H

LOCATED 678 FT. FROM THE NORTH LINE AND 1549 FT FROM THE WEST LINE OF SECTION 20, TOWNSHIP 22 SOUTH, RANGE 34 EAST, N.M.P.M. LEA COUNTY, STATE OF NEW MEXICO

NOVEMBER 12, 2015

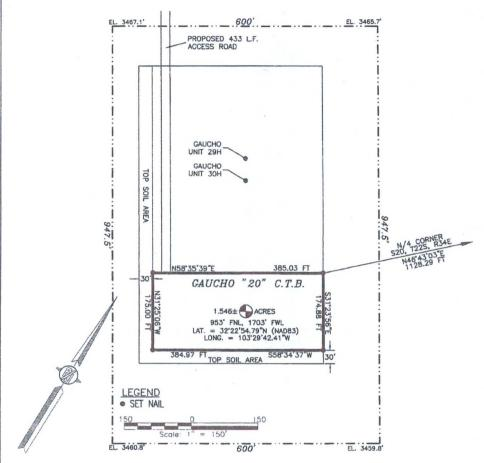
SURVEY NO. 3537B

MADRON SURVEYING, INC. 501 SQUITH CANAL CARLSBAD, NEW MEXICO

GAUCHO "20" C.T.B.

DEVON ENERGY PRODUCTION COMPANY, L.P. IN THE SW/4 NE/4 NW/4 OF SECTION 20, TOWNSHIP 22 SOUTH, RANGE 34 EAST, N.M.P.M. LEA COUNTY, STATE OF NEW MEXICO

NOVEMBER 12, 2015



DESCRIPTION

A CERTAIN PIECE OR PARCEL OF LAND AND REAL ESTATE LYING IN STATE OF NEW MEXICO LAND IN THE SW/4 NE/4 NW/4 OF SECTION 20, TOWNSHIP 22 SOUTH, RANGE 34 EAST, N.M.P.M., LEA COUNTY, NEW MEXICO.

BEGINNING AT THE NORTHEAST CORNER OF THE PARCEL, WHENCE THE NORTH QUARTER CORNER OF SECTION 20, TOWNSHIP 22 SOUTH, RANGE 34 EAST, N.M.P.M. BEARS N46'43'03"E, A DISTANCE OF 1128.29 FEET; THENCE S31'23'56"E A DISTANCE OF 174.88 FEET TO THE SOUTHEAST CORNER OF THE PARCEL; THENCE S58'34'37"W A DISTANCE OF 384.97 FEET TO THE SOUTHWEST CORNER OF THE PARCEL; THENCE N31'25'06"W A DISTANCE OF 175.00 FEET TO THE NORTHWEST CORNER OF THE PARCEL; THENCE N58'35'39"E A DISTANCE OF 385.03 FEET TO THE NORTHEAST CORNER OF THE PARCEL, THE POINT OF BEGINNING; CONTAINING 1.546 ACRES MORE OR LESS.

1.) THE INTENT OF THIS SURVEY IS TO ACQUIRE A BUSINESS LEASE FOR THE PURPOSE OF BUILDING A FRAC. POND GENERAL NOTES

2.) BASIS OF BEARING IS NEW MEXICO STATE PLANE EAST ZONE MODIFIED TO THE SURFACE (NADB3)

DRIVING DIRECTIONS: FROM INTERSECTION OF HWY #128 & DELAWARE BASIN ROAD (CO. ROAD #21) GO NORTH & EAST ON DELAWARE BASIN ROAD APPROX. 9.3 MILES TURN LEFT (NORTH) AT LEASE ROAD GO APPROX. NORTH & NORTH-WEST PAST FRAC POND ON RIGHT SIDE OF ROAD TO EL PASO NATURAL GAS LINES 4.6 MILES AT 4—WAY INTERSECTION TURN LEFT GO APPROX. 0.2 MILES LOCATION IS 433 LEFT OF ROAD.

SHEET: 1-3

MADRON SURVEYING, INC. 30/40/11-03/41 CATEBOOAD, NEW MEXICO

SURVEYOR CERTIFICATE

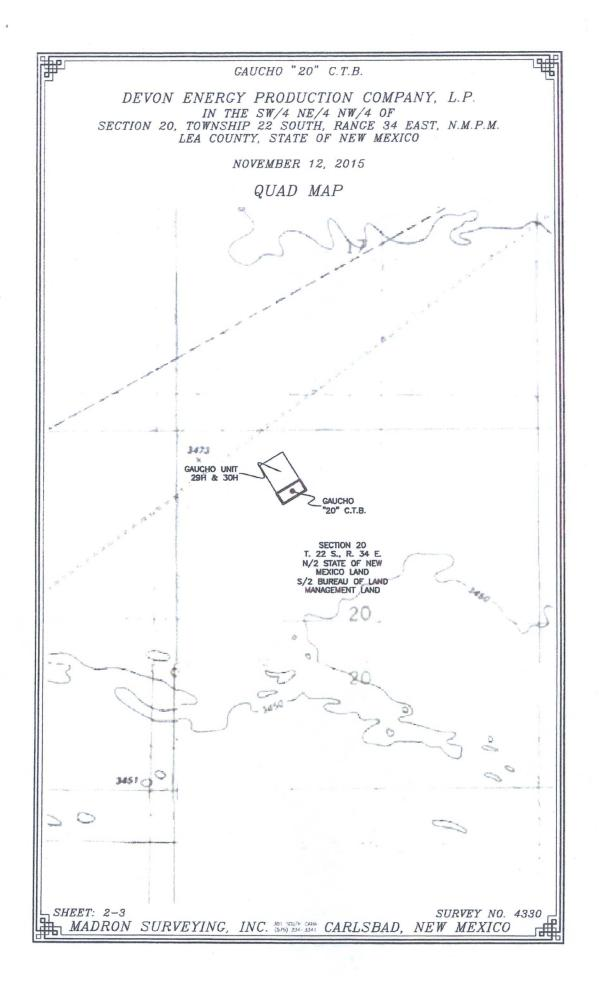
I, FILMON F. JARAMILLO, A NEW MEXICO PROFESSIONAL SURVEYOR NO. 12797, HEREBY CERTIFY THAT I HAVE CONDUCTED AND AM RESPONSIBLE FOR THIS SURVEY, THAT THIS SURVEY IS TRUE AND CORRECT TO THE BEST OF MY KNOWLEDGE AND BELLEF, AND THAT THIS SURVEY AND PLAT MEET THE MINIMUM STANDARDS FOR LAND SURVEYING IN THE STATE OF NEW MEXICO.

IN WITNESS WHEREOF, THIS CERTIFICATE IS EXECUTED AT CARLSBAD,

NEW MEXICOL THIS Z DAY OF NOVEMBER 2015

MADRON SURVEYING, INC. 301 SOUTH CANAL CARLSBAD, NEW MEXICO 88220 Phone (575) 234-3341

SURVEY NO. 4330



GAUCHO "20" C.T.B.


DEVON ENERGY PRODUCTION COMPANY, L.P.

IN THE SW/4 NE/4 NW/4 OF
SECTION 20, TOWNSHIP 22 SOUTH, RANGE 34 EAST, N.M.P.M.

LEA COUNTY, STATE OF NEW MEXICO

NOVEMBER 12, 2015

AERIAL PHOTO



SHEET: 3-3

SURVEY NO. 4330

MADRON SURVEYING, INC. (675) 2344 3341 CARLSBAD, NEW MEXICO

