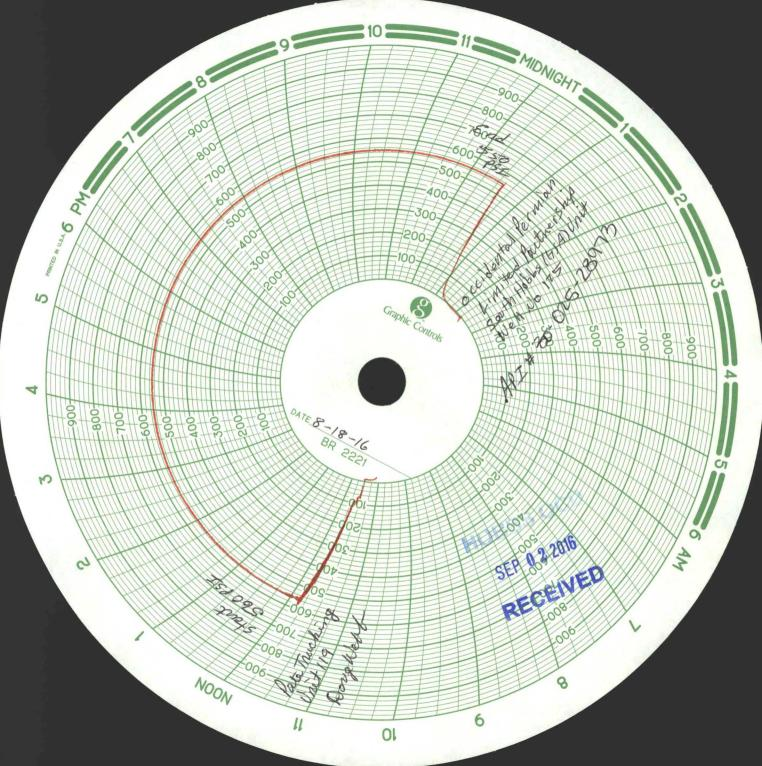
Submit I Copy To Appropriate District Office	State of New Mexic		Form C-103				
District I – (575) 393-6161	nergy, Minerals and Natural	Resources	Revised July 18, 2013 WELL API NO.				
1625 N. French Dr., Hobbs, NM 88240 <u>District II</u> – (575) 748-1283			30-025-28973				
811 S. First St., Artesia, NM 88210 SEP U Z &	DIL CONSERVATION D	IVISION	5. Indicate Type of Lease				
District III (505) 324 6179			STATE  FEE				
District IV – (505) 476-3460	/ <b>ED</b> Santa Fe, NM 8750	)5	6. State Oil & Gas Lease No.				
1000 Rio Brazos Rd., Aztec, NM 87410 <u>District IV</u> – (505) 476-3460 <b>RECEN</b> 1220 S. St. Francis Dr., Santa Fe, NM	The state of the s		,				
	ND REPORTS ON WELLS		7. Lease Name or Unit Agreement Name				
(DO NOT USE THIS FORM FOR PROPOSALS TO			7. Bease Name of Chit Agreement Name				
DIFFERENT RESERVOIR. USE "APPLICATION FOR PERMIT" (FORM C-101) FOR SUCH			South Hobbs (G/SA) Unit				
PROPOSALS.)  1. Type of Well: Oil Well Gas Well Other Temporarily Abandoned			8. Well Number 175				
Type of Well: Oil Well    Gas Well    Other Temporarily Abandoned     Name of Operator			9. OGRID Number 157984				
Occidental Permian, Ltd							
3. Address of Operator			10. Pool name or Wildcat				
HCR 1 Box 90 Denver City, TX 79323			Hobbs (G/SA)				
4. Well Location							
	0 feet from the North		820feet from theEastline				
Section 6	Township 19-S Range		NMPM Lea County				
	levation (Show whether DR, RE	KB, RT, GR, etc.)					
3625' GL							
12. Check Appropriate Box to Indicate Nature of Notice, Report or Other Data							
12. Check Approp	mate box to indicate Nati						
E-PERMITTING <swd< td=""><td>INJECTION&gt;</td><td></td><td>EQUENT REPORT OF:</td></swd<>	INJECTION>		EQUENT REPORT OF:				
CONVERSION RB	EMEDIAL WORK	☐ ALTERING CASING ☐					
RETURN TO TA	OMMENCE DRILL						
	CHG LOC	ASING/CEMENT	JOB $\square$				
INT TO PA P&A NR	_P&A R	THER: Csa intea	rity test/TA status request				
13 Describe proposed or completed or			give pertinent dates, including estimated date				
			pletions: Attach wellbore diagram of				
proposed completion or recompleti		,					
Date of test: 08/18/2016							
Pressure readings: Start - 56	0 PSI Ending - 550 PSI						
Length of test: 30 minutes	or or Ending coor or						
Witnessed: NO							
			, 1 -10				
	This Appro	oval of Tempo nent Expires	orany/18/2018				
	Illis Appl	pent Expires	8/10/				
	Abandoni	Herre Exp.					
Spud Date:	Rig Release Date:						
I hereby certify that the information above is	s true and complete to the best	of my knowledge a	and helief				
Thereby certify that the information above i	structure complete to the best	or my knowledge t	and belief.				
Manden () ( Johnson							
SIGNATURE LUNCOS	OUNTLE Admin. A	Associate	DATE08/30/2016				
Type or print name Mendy A. Johnson E-mail address: mendy_johnson@oxy.com PHONE: 806-592-6280							
For State Use Only \ \ \ \ \ \ \ \ \ \ \ \ \ \ \ \ \ \ \							
The stand Dist & million ale land							
APPROVED BY:							
Conditions of Approval (if any):			•				



## American Valve & Meter, Inc.

## 1113 W. BROADWAY

## P.O. BOX 166 HOBBS, NM 88240

T0: Pate Trucking			DATE: 06/15/16				
This is to	certify that:						
I, Tony Flores		Technician	Technician for American Valve & Meter Inc.				
has check	ed the calibration	of the following i	nstrument.				
8"_Pressure recorder			Ser#12517				
at these p	oints.						
	Pressure #		Temperature *or Pressure #				
Test	Found	Left	Test	Found	Left		
- 0	-	- 0	-	-	-		
- 500	-	- 500	-	-	_		
- 700	-	- 700	-	-	-		
- 1000	-	- 1000	-	-	-		
- 200	-	- 200	-	-	-		
- 0	-	- 0					
Remar	ks:						


Signature: Joy Son



## **SHOU 175**

API# 30-025-28973

TWN 19-S; RNG 38-E



8-5/8" 24# @ 1555' cmt'd w/722 sxs TOC @ Surface (Circ.)

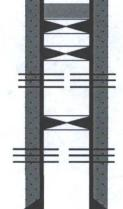
CIBP @3870'

CIBP @3900

Plugged Back Perfs: 3958-4048'

25' of cmt on top of CIBP @4110'

Plugged Back Perfs: 4213-4274'



5-1/2" 15.5# @ 4319' cmt'd w/844 sxs TOC @ surf. (circ.)

PBTD @ 4040' TD @ 4300'