| District I |
|---|
| 1625 N. French Dr., Hobbs, NM 88240 |
| District II |
| 811 S. First St., Artesia, NM 88210 |
| District III |
| 1000 Rio Brazos Rd., Aztec, NM 87410 |
| District IV |
| 1220 S. St. Francis Dr., Santa Fe, NM 875 |
| |

State of New Mexico Energy, Minerals & Natura Resources

Form C-104 Revised August 1, 2011

Oil Conservation Division 17 2016 Submit one copy to appropriate District Office 1220 South St. Francis Dr. AMENDED REPORT

¹⁶ C-129 Effective Date

Fe, NM 87505 Santa Fe, NM 87505 REOUEST FOR ALLOWABLE AND AUTHORIZATION TO TRANSPORT

¹⁷ C-129 Expiration Date

| ¹ Operator n Key Energy | Services, | | | | | | ² OGRID Nun | nber 19797 / | |
|---|---------------|----------------|---|---------|----------------------|---|-------------------------------|---------------------------------|---------------|
| P. O. Box 99 Eunice, NM 88231 | | | | | | ³ Reason for Filing Code/ Effective Date Sale Skim Oil 09/30/2016 77.23 bbls. | | | |
| ⁴ API Number 30-025-10500 | | _ | ool Name D San And | res | | | | ⁶ Pool Code 96121 | |
| | | | ⁸ Property Name Christmas SWD-606 | | | / | ⁹ Well Number 3 | | |
| II. ¹⁰ Su | rface Lo | cation | | | | | | | |
| Ul or lot no. B | Section 28 | Townshi 22S | p Range 37E | Lot Idn | Feet from the 330 ft | North/South Line North | Feet from the 2310 | East/West line East | County Lea |
| ¹¹ Bo | ttom Ho | le Locat | ion | | 1 | | | | |
| UL or lot no. | Section | Townshi | p Range | Lot Idn | Feet from the | North/South line | Feet from the | East/West line | County |

¹⁵ C-129 Permit Number

III. Oil and Gas Transporters

Meth Cod

Connection Date

¹² Lse Code

| ¹⁸ Transporter OGRID | ¹⁹ Transporter Name and Address | ²⁰ O/G/W |
|------------------------------------|--|---|
| 251346 | Dorado Transportation, LLC 9101 Up River Road | 2816488 |
| | Corpus Christi, Texas 78403 | |
| | | Augusta de la constante de la constante |
| | | |
| | | |
| | | |

IV. Well Completion Data

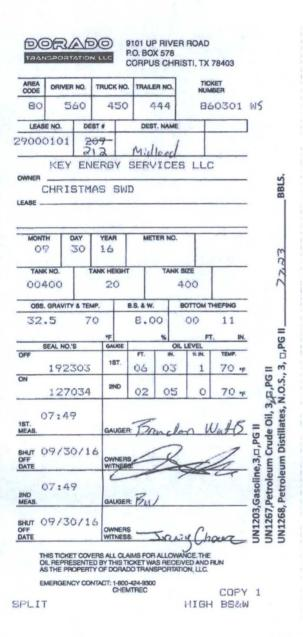
| ²¹ Spud Date | ²² Ready Date | ²³ TD | ²⁴ PBTD | ²⁵ Perforations | ²⁶ DHC, MC | |
|-------------------------|--------------------------|------------------|-------------------------|----------------------------|----------------------------|--|
| ²⁷ Hole Size | ²⁸ Casing | & Tubing Size | ²⁹ Depth Set | | ³⁰ Sacks Cement | |
| | | | 11 1 m | | | |
| | | | 1. | 21 | | |
| | | | 12.17 | | | |
| | | | | | 120 | |


V. Well Test Data

| ³¹ Date New Oil | ³² Gas Delivery Date | ³³ Test Date | ³⁴ Test Length | ³⁵ Tbg. Pressure | ³⁶ Csg. Pressure | |
|--|--|-------------------------|--|-----------------------------|-----------------------------|--|
| ³⁷ Choke Size | ³⁸ Oil | ³⁹ Water | ⁴⁰ Gas | a- | ⁴¹ Test Method | |
| been complied with a | at the rules of the Oil Conserv and that the information given of my knowledge and belief. | | OIL CONSERVATION DIVISION Approved by: | | | |
| Printed name: Randy Corbell | | | Title: | Accepted for Rec | ord Only | |
| Title: Operations Manager E-mail Address: rcorbell@keyenergy. | | | Approval Date: | Accepted for not | | |
| Date: 9/13/2016 | Phone: 575-394-1395 | | | | | |

MUSiam 10/17/2016

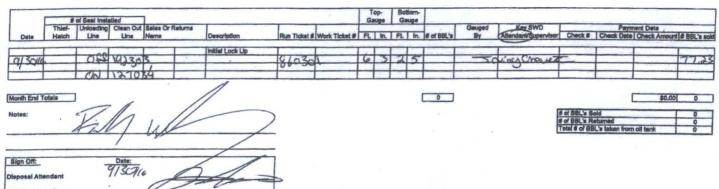
1-1879122184





134

Key Energy Services, Inc. Region: O=(m:o-6044 -Division: 3000 Yard: 3007 Skim Oil Control Well Name and No. Chr. Symut, 500.



Division Cont