DISTRICT I

1625 N. FRENCH DR., HOBBS, NM 88240
Phones: (676) 589-6161 Fax: (676) 399-0720

DISTRICT II

BI1 S. FIRST ST., ARTESIA, NM 88210
Phone: (676) 748-1283 Fax: (676) 748-0720

HOUSERVATION DIVISION

1,220 SOUTH ST. FRANCIS DR.

DISTRICT III
1000 RIO BRAZOS RD., AZTEC, NM 87410
Phone: (696) 334-6178 Fax: (606) 334-6170

Phone: (696) 334-6178 Fax: (606) 334-6170

DISTRICT IV 1220 S. ST. FRANCIS DR., SANTA FE, NM 87605 Phone: (505) 476-3460 Fax: (505) 476-3462 Form C-102
Revised August 1, 2011
Submit one copy to appropriate
District Office

□ AMENDED REPORT

VEL LOCATION AND ACREAGE DEDICATION PLAT

30-025-43470	Pool Code 97900	ame NE SPRING SHALE					
Property Code SI.7130		verty Name V-P FEDERAL COM	Well Number				
OGRID No. 260297		rator Name RODUCERS, LLC	Elevation 3343.4'				


#### Surface Location

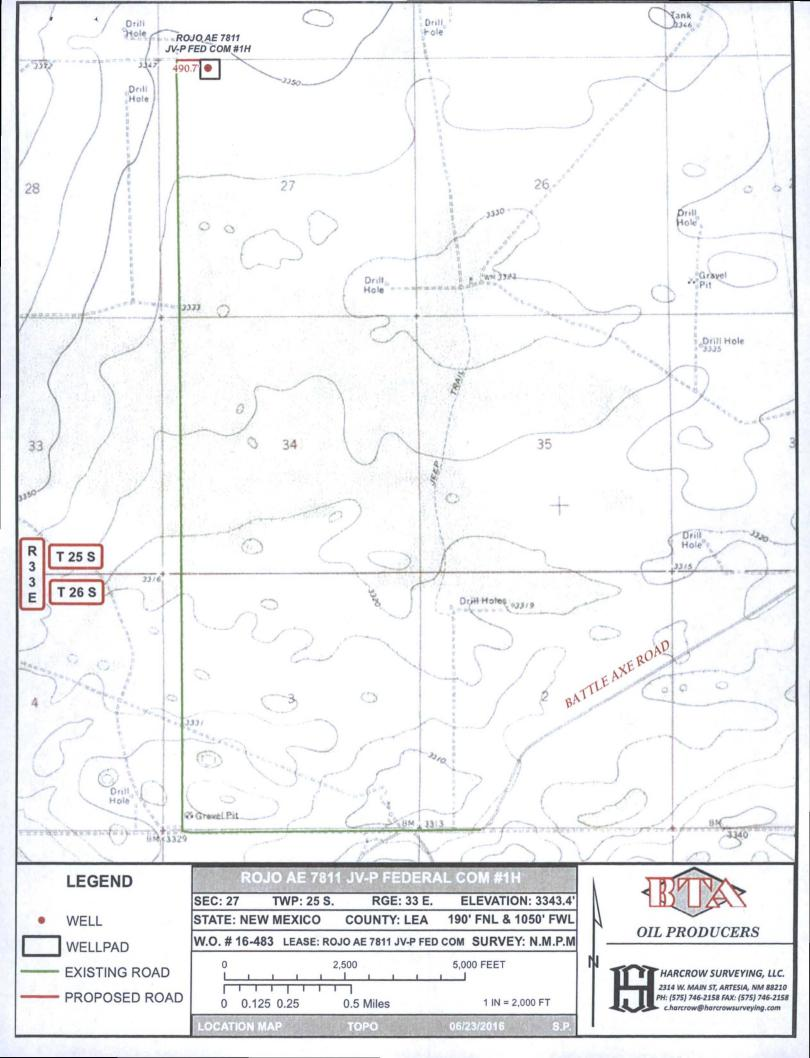
UL or lot No.	Section	Township	Range	Lot Idn	Feet from the	North/South line	Feet from the	East/West line	County
D	27	25-S	33-E		190	NORTH	1050	WEST	LEA

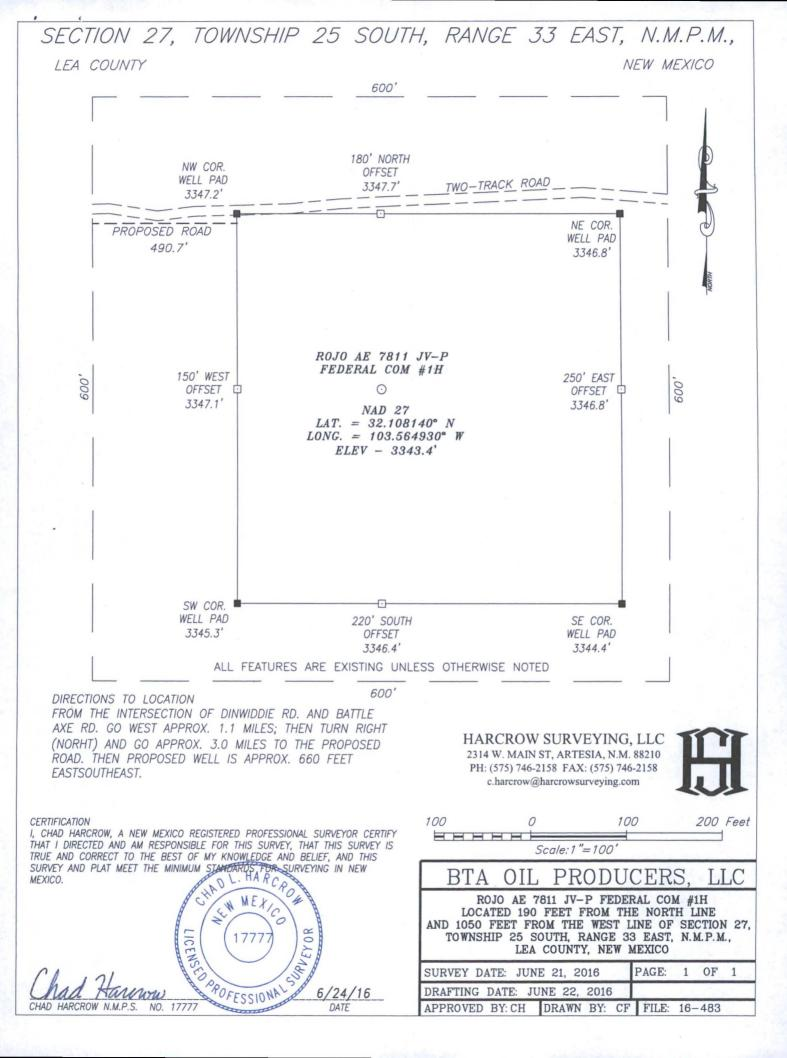
#### Bottom Hole Location If Different From Surface

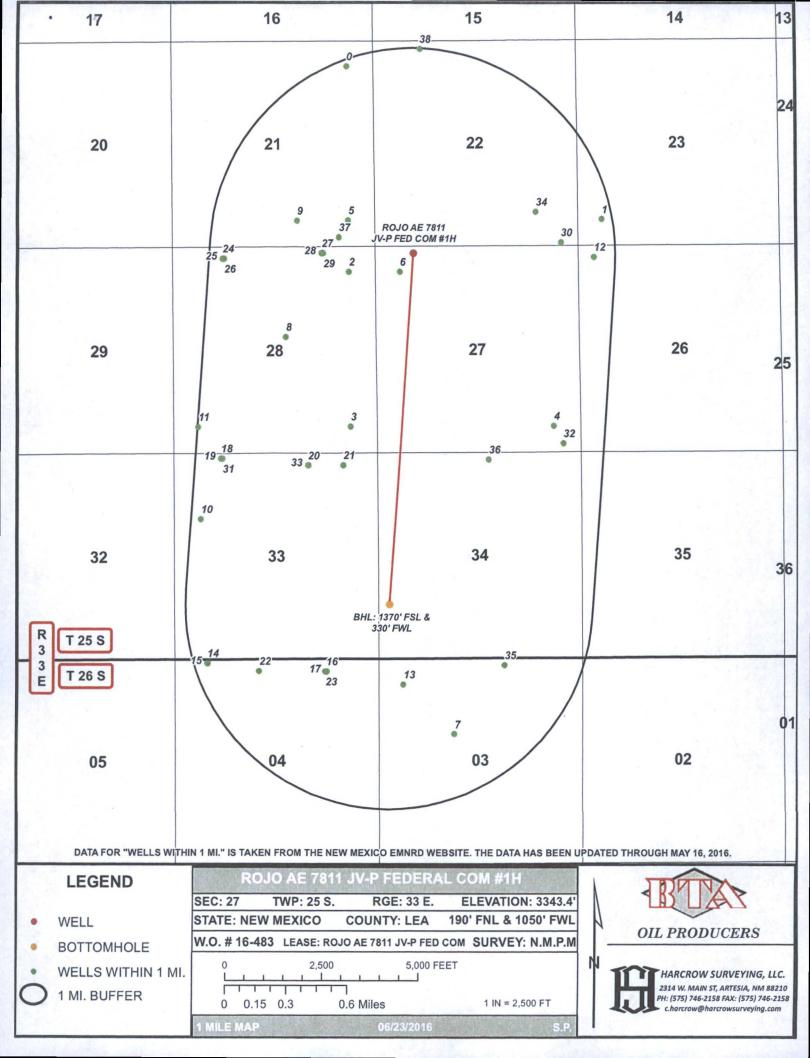
UL or lot No.	Section	Township	Range	Lot Idn	Feet from the	North/South line	Feet from the	East/West line	County
L	34	25-S	33-E		1370	SOUTH	330	WEST	LEA
Dedicated Acres	s Joint o	r Infill C	onsolidation	Code Or	der No.		,		
280									

NO ALLOWABLE WILL BE ASSIGNED TO THIS COMPLETION UNTIL ALL INTERESTS HAVE BEEN CONSOLIDATED OR A NON-STANDARD UNIT HAS BEEN APPROVED BY THE DIVISION









# BTA Oil Producers LLC ROJO AE 7811 JV-P FEDERAL COM #1H: 1 MILE RADIUS WELLS

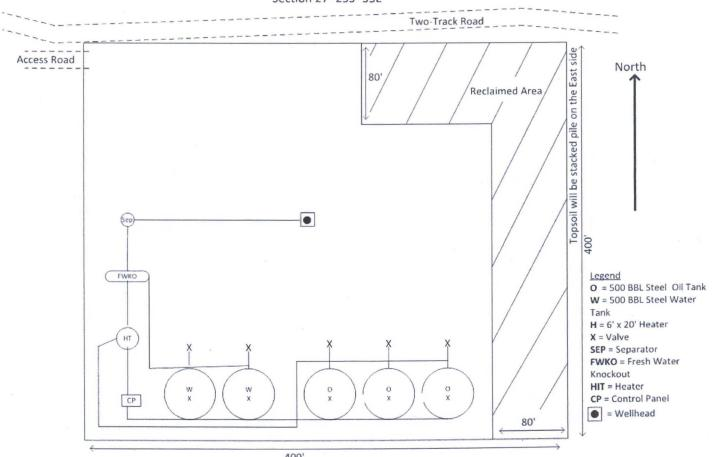
CD COMPL_STAT	Plugged	Plugged	Plugged	Plugged	Plugged	Plugged	Plugged	Active	Plugged	Active	Plugged	Active	Active	New (Not drilled or compl)	New (Not drilled or compl)	New (Not drilled or compl)	New (Not drilled or compl)	New (Not drilled or compl)	New (Not drilled or compl)	New (Not drilled or compl)	New (Not drilled or compl)	New (Not drilled or compl)	New (Not drilled or compl)	New (Not drilled or compl)	New (Not drilled or compl)	New (Not drilled or compl)	New (Not drilled or compl)	New (Not drilled or compl)	New (Not drilled or compl)	New (Not drilled or compl)	New (Not drilled or compl)	New (Not drilled or compl)	New (Not drilled or compl)	New (Not drilled or compl)	New (Not drilled or compl)	New (Not drilled or compl)	New (Not drilled or compl)	New (Not drilled or compl)	New (Not drilled or compl)	New (Not drilled or compl)
FTG EW EW CD	9 099	W 099	9 099	9 099	3 099	9 099	9 099	W 099	W 0861	2310 E	1980 E	717 W	W 099	430 W	W 099	875 W	W 568	1330 E	1310 E	1240 W	1260 W	1765 E	850 E	2200 W	1350 E	1310 W	1330 W	1350 W	1350 E	1330 E	1310 E	430 E	1280 W	380 E	1745 E	1064 E	1980 E	2310 E	900 E	1254 W
RANGE FTG NS NS CD	N 099	S 099	N 099	S 099	S 099	S 099	S 099	N 099	1980 N	2310 N	S 099	1695 N	S 099	330 N	N 099	140 N	140 N	330 N	330 N	150 N	150 N	330 N	330 N	330 N	180 N	180 N	180 N	S 0 S	150 N	190 S	330 N	843 S	N 061	210 N	230 S	210 N				
	33E	33E	33E	33E	33E	33E	33E	33E	33E	33E	33E	33E	33E	33E	33E	33E	33E	33E	33E	33E	33E	33E	33E	33E	33E	33E	33E	33E	33E	33E	33E	33E	33E	33E	33E	33E	33E	33E	33E	33E
SECTION TOWNSHIP	21 25.05	23 25.05	28 25.05	28 25.05	4 26.05	27 25.05	21 25.05	27 25.05	3 26.05	28 25.05	21 25.05	33 25.05	28 25.05	26 25.05	3 26.05	4 26.05	4 26.05	4 26.05	4 26.05	33 25.05	33 25.05	33 25.05	33 25.05	4 26.05	4 26.05	28 25.05	28 25.05	28 25.05	28 25.05	28 25.05	28 25.05	22 25.05	33 25.05	27 25.05	33 25.05	22 25.05	3 26.05	34 25.05	21 25.05	22 25.05
LONGITUDE API SE	-103.57088 3002508386	-103.549472 3002508387	-103.570854 3002508390	-103.570828 3002508391	-103.570792 3002508399	-103.553745 3002522786	-103.570862 3002523895	-103.56657 3002526188	-103.562219 3002527897	-103.576198 3002529191	-103.575146 3002530050	-103.58337 3002535112	-103.583561 3002535598	-103.550159 3002539531	-103.566527 3002539812	-103.582897 3002542307	-103.582832 3002542308	-103.572992 3002542309	-103.572927 3002542310	-103.581671 3002542324	-103.581606 3002542325	-103.574441 3002542326	-103.571473 3002542327	-103.578594 3002542331	-103.573057 3002542332	-103.581392 3002542369	-103.581327 3002542370	-103.581263 3002542371	-103.573113 3002542372	-103.573048 3002542373	-103.572983 3002542374	-103.552941 3002542414	-103.581541 3002542451	-103.552952 3002542458	-103.574377 3002542572	-103.555026 3002542704	-103.55801 3002542810	-103.559215 3002542822	-103.571655 3002542827	-103.564693 3002542898
LATITUDE	32.121494	32.110586	32.106986	32.096108	32.067085	32.096082	32.110614	32.106978	32.074333	32.102463	32.110625	32.089667	32.096141	32.107927	32.077896	32.079488	32.079487	32.078845	32.078844	32.093906	32.093906	32.093397	32.093391	32.078913	32.078846	32.107967	32.107967	32.107966	32.108311	32.10831	32.108309	32.108969	32.093906	32.094836	32.093396	32.111141	32.079226	32.093728	32.109425	32.122695
WELL NAME	MARSHALL FEDERAL 001	MUSE 23 FEDERAL 001	CONLEY FEDERAL 001	ANNIE R BASS FEDERAL 001	G W MILLER FEDERAL N 001	HARRY DICKSON 001	PRE-ONGARD WELL 001	ROJO 7811 JV-P 001	CHAMBERS 3 FEDERAL 001	RED HILLS 28 FEDERAL COM 001	<b>BRINNINSTOOL 21 FEDERAL 001</b>	RED HILLS UNIT 005	RED HILLS SWD 001	LOMAS ROJAS 26 STATE COM 001H	RED BULL 3 FEDERAL 001	RED HILLS UNIT 028H	RED HILLS UNIT 029H	RED HILLS UNIT 032H	RED HILLS UNIT 033H	RED HILLS UNIT 016H	RED HILLS UNIT 017H	RED HILLS UNIT 019H	RED HILLS UNIT 021H	RED HILLS UNIT 030H	RED HILLS UNIT 031H	CASCADE 28 FEDERAL 001H	CASCADE 28 FEDERAL 002H	CASCADE 28 FEDERAL 003H	CASCADE 28 FEDERAL 004H	CASCADE 28 FEDERAL 005H	CASCADE 28 FEDERAL 006H	ROJO 7811 JV-P FEDERAL COM 002H	RED HILLS UNIT 018H	ROJO C 7811 JV-P 001H	RED HILLS UNIT 020H	ROJO SWD 7811 JV-P 002	COLUMBUS FEE 022H	COLUMBUS FEE 002H	RATTLESNAKE 21 FEDERAL COM 701H	ROJO B 7811 JV P 002H
FID OPERATOR	0 GEORGE L BUCKLES CO	1 HILL & MEEKER	2 CURTIS HANKAMER	3 TIDEWATER OIL CO	4 TEXACO EXPLORATION & PRODUCTION INC	5 ROBERT A DEAN	6 PRE-ONGARD WELL OPERATOR	7 BTA OIL PRODUCERS, LLC	8 J A LEONARD	9 CIMAREX ENERGY CO. OF COLORADO	10 EOG RESOURCES INC	11 CIMAREX ENERGY CO. OF COLORADO	12 CIMAREX ENERGY CO. OF COLORADO	13 EOG RESOURCES INC	14 COG OPERATING LLC	15 CIMAREX ENERGY CO. OF COLORADO	16 CIMAREX ENERGY CO. OF COLORADO	17 CIMAREX ENERGY CO. OF COLORADO	18 CIMAREX ENERGY CO. OF COLORADO	19 CIMAREX ENERGY CO. OF COLORADO	20 CIMAREX ENERGY CO. OF COLORADO	21 CIMAREX ENERGY CO. OF COLORADO	22 CIMAREX ENERGY CO. OF COLORADO	23 CIMAREX ENERGY CO. OF COLORADO	24 CIMAREX ENERGY CO. OF COLORADO	25 CIMAREX ENERGY CO.	26 CIMAREX ENERGY CO.	27 CIMAREX ENERGY CO.	28 CIMAREX ENERGY CO.	29 CIMAREX ENERGY CO.	30 CIMAREX ENERGY CO.	31 BTA OIL PRODUCERS, LLC	32 CIMAREX ENERGY CO. OF COLORADO	33 BTA OIL PRODUCERS, LLC	34 CIMAREX ENERGY CO. OF COLORADO	35 BTA OIL PRODUCERS, LLC	36 COG OPERATING LLC	37 COG OPERATING LLC	38 EOG RESOURCES INC	39 BTA OIL PRODUCERS, LLC

BTA Oil Producers, LLC 104 South Pecos Street Midland, TX 79701-5021

## Well Site Layout

Production Facility Layout Rojo AE 7811 JV-P Federal Com #1H Section 27- 25S- 33E

# Exhibit 3



ROJO AE 7811 JV-P FEDERAL COM #1H

BTA OIL PRODUCERS, LLC
ROJO AE 7811 JV-P FEDERAL COM #1H
WATER SOURCE TRANSPORTATION MAP

LEGEND WATER ROUTE

CHARGER PIT - LAT. 31.999127 LONG. -103.716019

BTA Oil Producers, LLC 104 South Pecos Street Midland, TX 79701-5021

## Well Site Layout

Production Facility Layout Rojo AE 7811 JV-P Federal Com #1H Section 27- 25S- 33E

# Exhibit 3

