State of New Mexico
Energy, Minerals & Natural Resources
Department
OIL CONSERVA

OCIL CONSERVA **FORM C-102** Revised August 1, 2011 Submit one copy to appropriate District Office NOV 2 8 2016 AMENDED REPORT 1220 S. St. Francis Dr., Sante Fe, NM 87505 Phone: (505) 476-3460 Fax: (505) 476-3462 Sante Fe, NM 87505 CATION AND ACREAGE DEDICATION PLAT API Number WC-025 G-09 S253309A; Upper Wolfcamp 30-025-98180 Property Name Property Code ANTIETAM 9 FED COM #704H 31713 8Operator Name Elevation OGRID No. EOG RESOURCES, INC. 3440 7377 ¹⁰Surface Location Feet from the North/South line East/West line UL or lot no. Section Township Range Lot Idn 164' 9 25-S 33-E NORTH 2033 WEST LEA C UL or lot no. Section Township Range Lot Idn Feet from the North/South line Feet from the East/West line County 2297' F 16 25-S 33-E 2410' NORTH WEST LEA 12Dedicated Acres ¹³Joint or Infill Consolidation Code ⁵Order No. 240.00 No allowable will be assigned to this completion until all interests have been consolidated or a non-standard unit has been approved by the division. Y=419916.60 ¹⁷OPERATOR CERTIFICATION 2033' SURFACE LOCATION 2301 hereby certify that the information contained herein is true and comple NEW MEXICO EAST to the best of my knowledge and belief, and that this organization either SEE 330 NAD 1927 ms a working interest or unleased mineral interest in the land includi DETAIL ne proposed bottom hale location or has a right to drill this well at this X=733542 Y=419757 tion pursuant to a contract with an owner of such a mineral or orking interest, or to a voluntary pooling agreement or a compulsory LAT.: N 32.1517777 ng order heretofore entered by the division. X=734139.78 LONG.: W 103.5787216 Y=419924.57 UPPER MOST PERF. **NEW MEXICO EAST** NAD 1927 #704H U.M.P. X=733812 7260.6" Stan Wagner Y=419593 PRODUCED AREA Printed Name LAT.: N 32.1513217 179.62°, LONG.: W 103.5778546 E-mail Address LOWER MOST PERF. DETAIL VIEW A **NEW MEXICO EAST** SCALE: 1" = 300' NAD 1927 ¹⁸SURVEYOR CERTIFICATION X=733860 hereby certify that the well location shown on this X=734173.99 Y=414643.75 Y=412332 plat was plotted from field notes of actual surveys LAT.: N 32.1313633 #704H made by me or under my supervision, and that the LONG.: W 103.5778624 L.M.P X=732860.79 same is true to the best of my belief. 10 Y=414637.42

— 330' — AZ = 179.59°

100.0

330

#704H

X=734192.78

Y=412003.69

B.H.L.

DETAIL VIEW B

SCALE: 1" = 300'

330'

230

2370

2410

SEE

DETAIL

B

2297

2297

X=732879.13 Y=411997.53 16

BOTTOM HOLE LOCATION

NEW MEXICO EAST

NAD 1927

X=733861

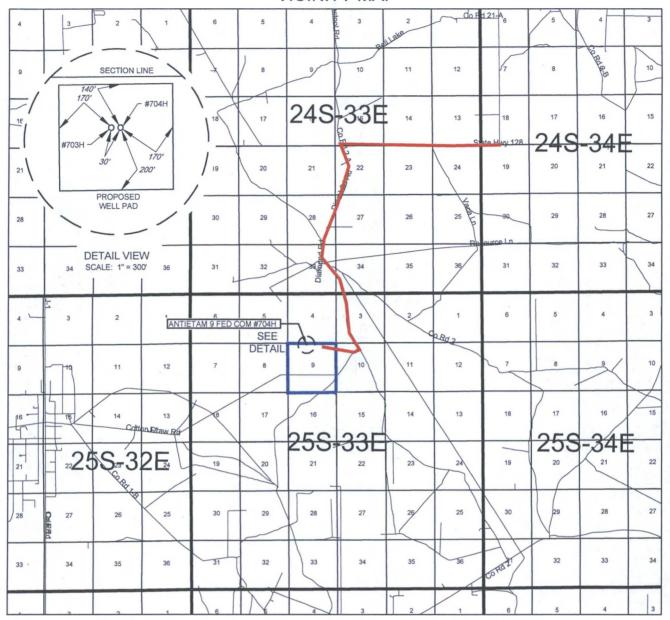
Y=412232

LAT.: N 32,1310884 LONG.: W 103,5778624

Y:\SURVEY\EOG_MIDLAND\ANTIETAM_9_FED\FINAL_PRODUCTS\LO_ANTIETAM9FEDCOM_704H_REV1.DWG 7/29/2016 10:33:26 AM tstews

18329

EXHIBIT 2 VICINITY MAP



eog resources, inc.

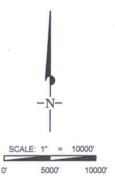
LEASE NAME & WELL NO.:				ANTIETAM 9 FED COM #704H				
	•		05.0		20 5		- HARM	
SECTION	9	TWP_	25-S	_ RGE_	33-E	SURVEY .	N.M.P.M.	
COUNTY		LE	A		STATE_	NM		
DESCRIPTION				164' FNL & 2033' FWL				

DISTANCE & DIRECTION

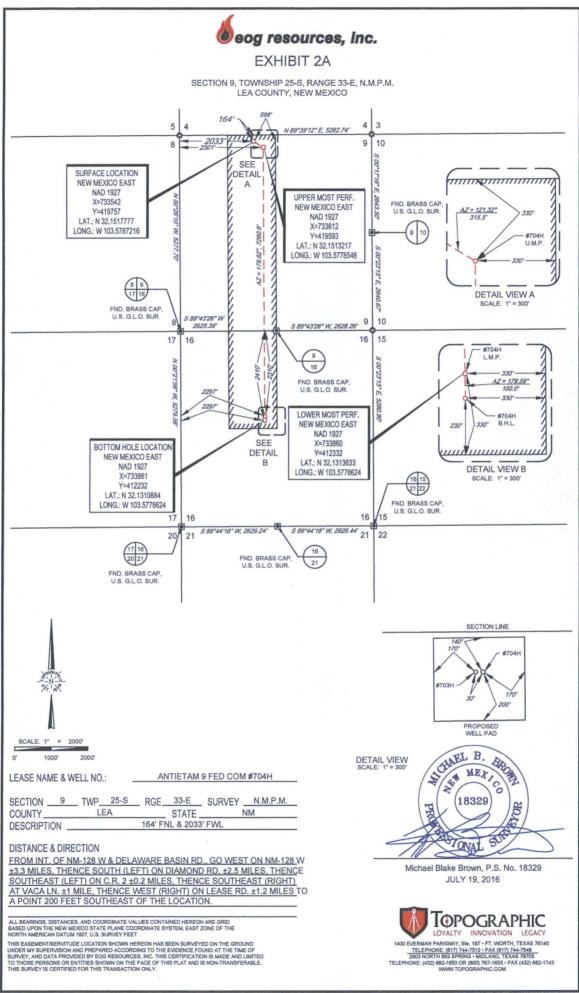
FROM INT, OF NM-128 W & DELAWARE BASIN RD., GO WEST ON NM-128 W ±3.3 MILES, THENCE SOUTH (LEFT) ON DIAMOND RD. ±2.5 MILES, THENCE SOUTHEAST (LEFT) ON C.R. 2 ±0.2 MILES, THENCE SOUTHEAST (RIGHT) AT VACA LN. ±1 MILE, THENCE WEST (RIGHT) ON LEASE RD. ±1.2 MILES TO A POINT 200 FEET SOUTHEAST OF THE LOCATION.

THIS EASEMENT/SERVITUDE LOCATION SHOWN HEREON HAS BEEN SURVEYED ON THE GROUND UNDER MY SUPERVISION AND PREPARED ACCORDING TO THE EVIDENCE FOUND AT THE TIME OF SURVEY, AND DATA PROVIDED BY EOG RESOURCES, INC. THIS CERTIFICATION IS MADE AND LIMITED TO THOSE PERSONS OR ENTITIES SHOWN ON THE FACE OF THIS PLAT AND IS NON-TRANSFERABLE. THIS SURVEY IS CERTIFIED FOR THIS TRANSACTION ONLY.

ALL BEARINGS, DISTANCES, AND COORDINATE VALUES CONTAINED HEREON ARE GRID BASED UPON THE NEW MEXICO STATE PLANE COORDINATE SYSTEM, EAST ZONE OF THE NORTH AMERICAN DATUM 1927, U.S. SURVEY FEET.





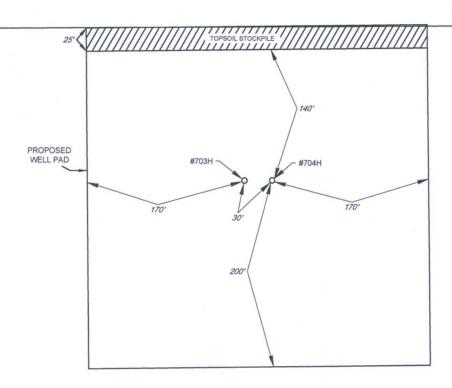





SECTION 9, TOWNSHIP 25-S, RANGE 33-E, N.M.P.M. LEA COUNTY, NEW MEXICO

DETAIL VIEW SCALE: 1" = 100'

SECTION LINE





ALL BEARINGS, DISTANCES, AND COORDINATE VALUES CONTAINED HEREON ARE GRID BASED UPON THE NEW MEXICO STATE PLANE COORDINATE SYSTEM, EAST ZONE OF THE NORTH AMERICAN DATUM 1927, U.S. SURVEY FEET

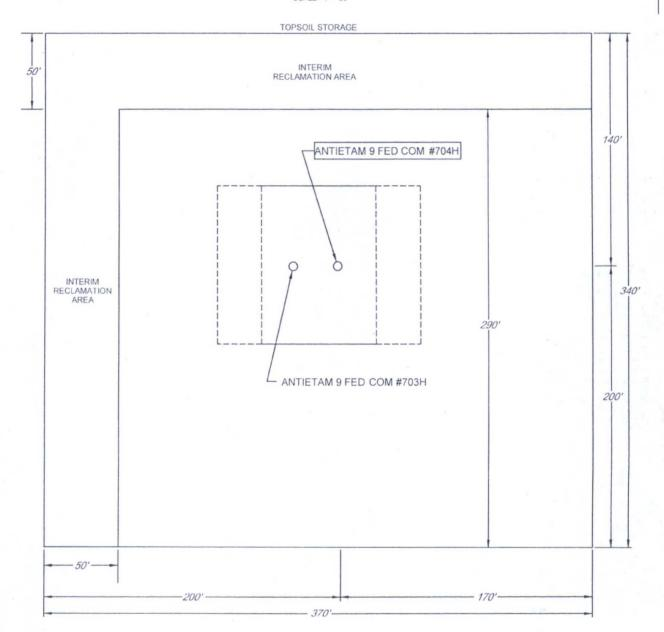
THIS PROPOSED PAD SITE LOCATION SHOWN HEREON HAS BEEN SURVEYED ON THE GROUND UNDER MY SUPERVISION AND PREPARED ACCORDING TO THE EVIDENCE FOUND AT THE TIME OF SURVEY, AND DATA PROVIDED BY EGG RESOURCES, INC. THIS CERTIFICATION IS MADE AND LIMITED TO THOSE PERSONS OR ENTITIES SHOWN ON THE FACE OF THIS PLAT AND IS NON-TRANSFERABLE. THIS SURVEY IS CERTIFIED FOR THIS TRANSACTION ONLY.



EXHIBIT 2C RECLAMATION AND FACILITY DIAGRAM - PRODUCTION FACILITIES DIAGRAM

SECTION 9, TOWNSHIP 25-S, RANGE 33-E, N.M.P.M.
LEA COUNTY, NEW MEXICO

DETAIL VIEW
SCALE: 1"= 60"

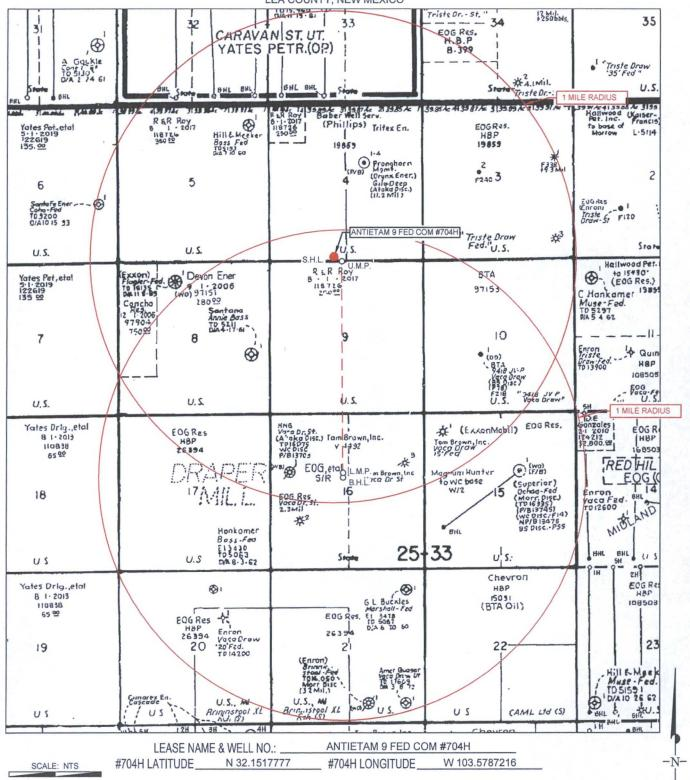


LEASE NAME & WELL NO.: ____ANTIETAM 9 FED COM #704H #704H LATITUDE ___N 32.1517777 ___#704H LONGITUDE ___W 103.5787216

EXHIBIT 3

Seog resources, inc.

SECTION 9, TOWNSHIP 25-S, RANGE 33-E, N.M.P.M. LEA COUNTY, NEW MEXICO

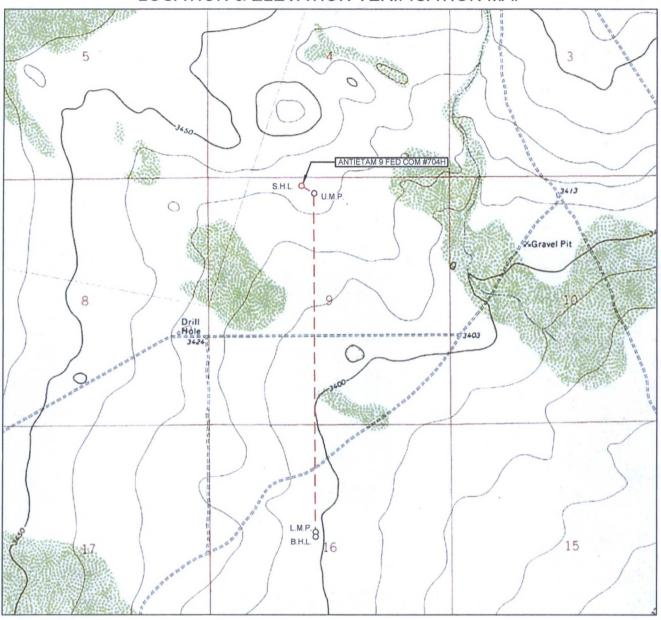


ALL BEARINGS, DISTANCES, AND COORDINATE VALUES CONTAINED HEREON ARE GRID BASED UPON THE NEW MEXICO STATE PLANE COORDINATE SYSTEM, EAST ZONE OF THE NORTH AMERICAN DATUM 1927, U.S. SURVEY FEET

THIS EASEMENT/SERVITUDE LOCATION SHOWN HEREON HAS BEEN SURVEYED ON THE GROUND UNDER MY SUPERVISION AND PREPARED ACCORDING TO THE EVIDENCE FOUND AT THE TIME OF SURVEY, AND DATA PROVIDED BY EOG RESOURCES, INC. THIS CERTIFICATION IS MADE AND LIMITED TO THOSE PERSONS OR ENTITIES SHOWN ON THE FACE OF THIS PLAT AND IS NON-TRANSFERABLE. THIS SURVEY IS CERTIFIED FOR THIS TRANSACTION ONLY.



LOCATION & ELEVATION VERIFICATION MAP





 SECTION
 9
 TWP
 25-S
 RGE
 33-E
 SURVEY
 N.M.P.M.

 COUNTY
 LEA
 STATE
 NM
 ELEVATION
 3440'

 DESCRIPTION
 164' FNL & 2033' FWL

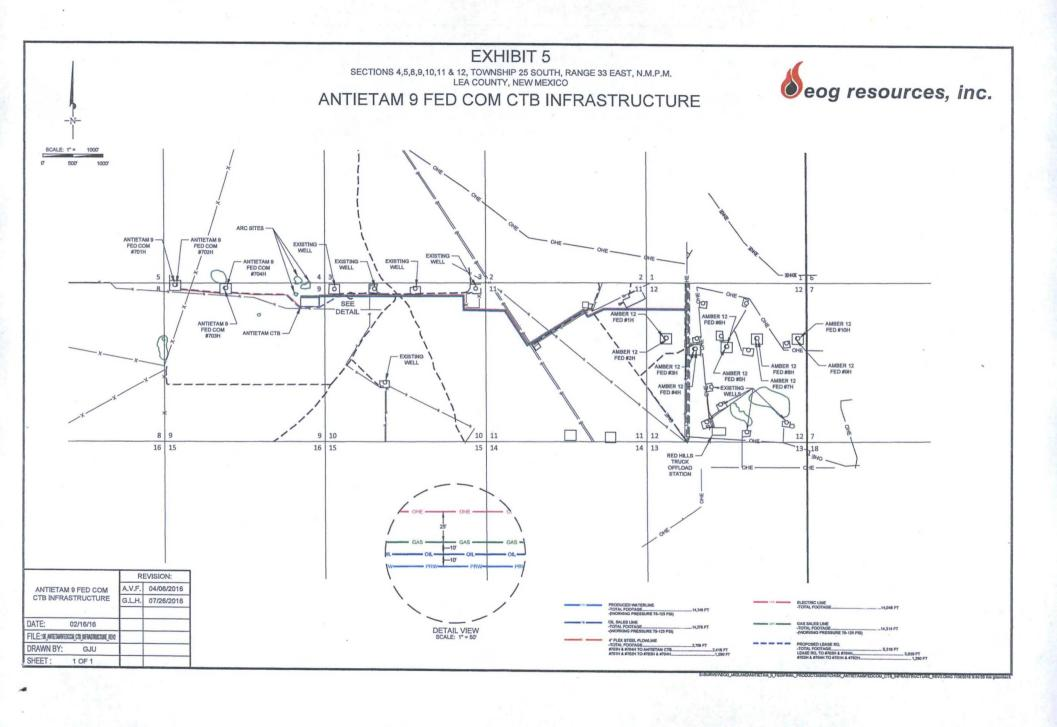
LATITUDE ____N 32.1517777 ____ LONGITUDE ____ W 103.5787216

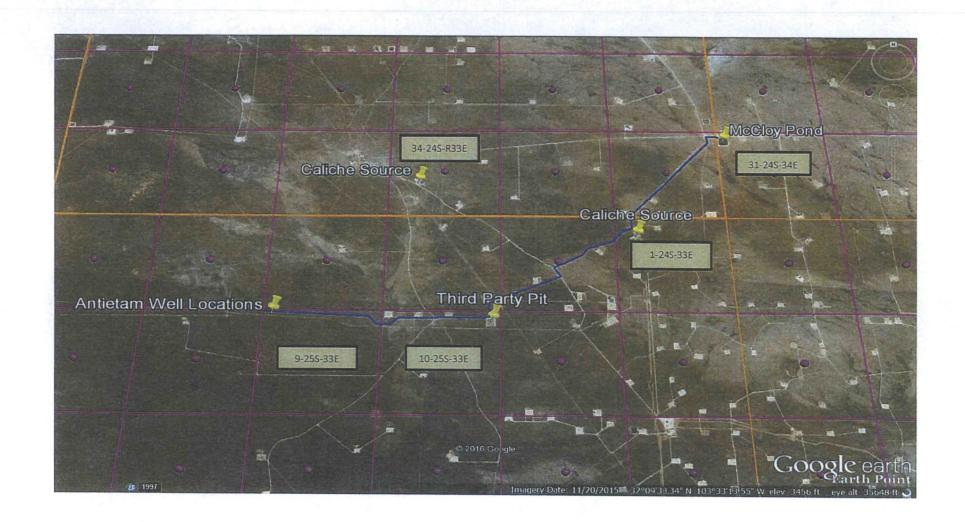


THIS EASEMENT/SERVITUDE LOCATION SHOWN HEREON HAS BEEN SURVEYED ON THE GROUND UNDER MY SUPERVISION AND PREPARED ACCORDING TO THE EVIDENCE FOUND AT THE TIME OF SURVEY, AND DATA PROVIDED BY EGO RESOURCES, INC. THIS CERTIFICATION IS MADE AND LIMITED TO THOSE PRESONS OR ENTITIES SHOWN ON THE FACE OF THIS PLAT AND IS NON-TRANSFERABLE. THIS SURVEY IS CERTIFIED FOR THIS TRANSACTION ONLY.

ALL BEARINGS, DISTANCES, AND COORDINATE VALUES CONTAINED HEREON ARE GRID BASED UPON THE NEW MEXICO STATE PLANE COORDINATE SYSTEM, EAST ZONE OF THE NORTH AMERICAN DATUM 1927, U.S. SURVEY FEFT.







Antietam Caliche & Water Source Map

Sec 9, T25S, R33E Lea County, NM