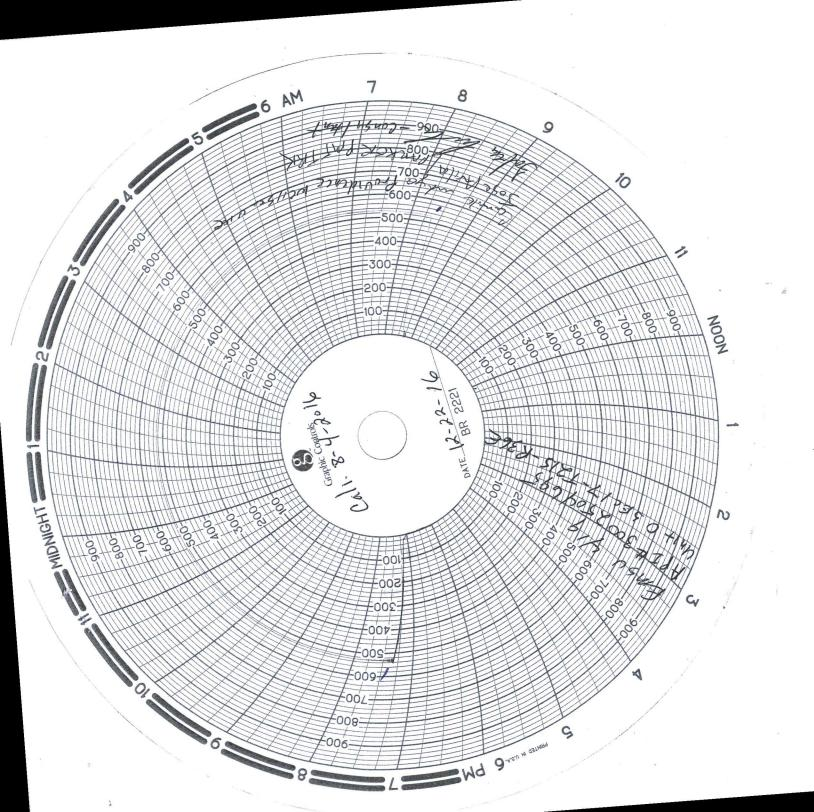
	Submit 1 Copy To Appropriate District  Office  State of New Mexico  Energy Minerals and Natural Resources	Form C-103					
	Office District I  1625 N. French Dr., Hobbs, NM 88240 District II  1301 W. Grand Ave., Artesia, NM 88210 District III  1/4 N	Revised July 18, 2013 WELL API NO.					
UP	District II  NOT A STATE OF THE	30-025-04695					
	District III  1000 Rio Brazos Rd., Aztec, NM 87410  District III  1000 Rio Brazos Rd., Aztec, NM 87410  District III  Santa Fe. NM 87505	5. Indicate Type of Lease					
	District IV	STATE FEE X  6. State Oil & Gas Lease No.					
	1220 S. St. Francis Dr., Santa Fe, RECEIVED	o. State Off & Gas Lease No.					
	SUNDRY NOTICES AND REPORTS ON WELLS	7. Lease Name or Unit Agreement Name:					
	(DO NOT USE THIS FORM FOR PROPOSALS TO DRILL OR TO DEEPEN OR PLUG BACK TO A DIFFERENT RESERVOIR. USE "APPLICATION FOR PERMIT" (FORM C-101) FOR SUCH	Eunice Monument South Unit					
	PROPOSALS.)  1. Type of Well: Oil Well  Gas Well  Other	8. Well Number					
-	2. Name of Operator XTO Energy, Inc.	9. OGRID Number 005380					
	3. Address of Operator 500 W. Illinois, Ste 100 Midland TX 79701	10. Pool name or Wildcat  Eunice Monument					
	4. Well Location						
	Unit Letter O : 660 feet from the South line and	1980 feet from the East line					
	1 1 1 1 1 1 1 1 1 1 1 1 1 1 1 1 1 1 1 1	NMPM County Lea					
	11. Elevation (Show whether DR, RKB, RT, GR, etc.	c.)					
•	12. Check Appropriate Box to Indicate Nature of Notice, I	Report, or Other Data					
NOTICE OF INTENTION TO: SUBSEQUENT REPORT OF							
	E-PERMITTING <swdinjection></swdinjection>	ALTERING CASING					
	PETUDNITO TA						
	CSNGENVIRO CHG LOC CASING/CEMENT JO	OB					
	INT TO PA P&A NR P&A R						
,	DEOOLD 2001 01012						
_	OTHER: OTHER: Temporari						
	13. Describe proposed or completed operations. (Clearly state all pertinent details, and give of starting any proposed work). SEE RULE 19.15.7.14 NMAC For Multiple Completion or recompletion.						
	proposed completion or recompletion.  12/19/2016: MIRU						
	12/20-21/2016: POOH w/tbg & rods. Set CIBP @ 3741 w/35' cement. Test CIBP to 500p	si. Good test. Notify NMOCD George Bower					
	of official charting. Advised to perform MIT.						
12/22/2016: Run official MIT. No loss. Good chart attached.  Well TA'd.  This Approval of Temporary							
	Well TA'd.  Well TA'd.  Well TA'd.  This Approval of Temporary  Abandonment Expires 12/22/2019						
	Spud Date: Rig Release Date:						
	I hereby certify that the information above is true and complete to the best of my knowledg						
	SIGNATURE Ataphami Rabadiu TITLE Regulatory Analy	DATEDATE					
•	Type or print name Stephanie Rabadue E-mail address:	PHONE 432-620-6714					
	For State Use Only APPROVED BY Conditions of Approval (if any):  Stephanie_rabadue@xt	DATE 1/9/2017					







## Vertical Wellbore Diagram - RRC Well Name: EUNICE MONUMENT SO. UNIT 419

API/UWI	Accounting ID	Permit Number		State/Province	County	*
3002504695	114384			New Mexico	Lea	
Location	Spud Date	Original KB Elevation (ft)		Ground/Corrected Ground Elevation (ft)	KB-Ground Distance (ft)	
	8/23/1935 00:00		3,651.00	3,645.0	00	6.00
Lease						
Lease EMSU						

## Vertical schematic (actual)





Cement							
Des	Top (ftKB)	Top Meas Meth	Class	Amount (sacks)			
Production Casing Cement	0.0	Calculated		206			
Intermediate Casing Cement	0.0	Calculated		630			
Surface Casing Cement	0.0	Calculated		420			
Cement Squeeze	2,656.0	Calculated	С	200			
Cement Squeeze	2,656.0	Calculated	С	48			
	_						

XTO Energy

Page 1/1

Report Printed: 1/5/2017