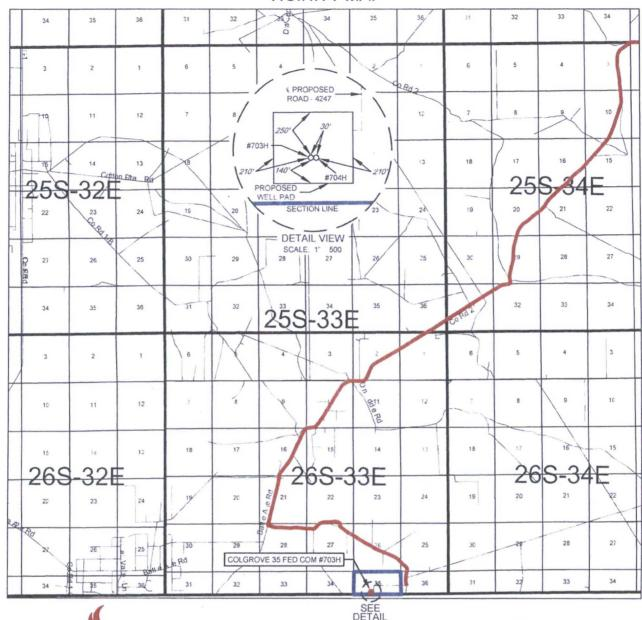
## EXHIBIT 2 VICINITY MAP



# eog resources, inc.

LEASE NAME & WELL NO.

COLGROVE 35 FED COM #703H

 SECTION
 35
 TWP
 26-S
 RGE
 33-E
 SURVEY
 N.M.P.M.

 COUNTY
 LEA
 STATE
 NM

 DESCRIPTION
 252:FSL & 1970:FWL

DISTANCE & DIRECTION

FROM INT, OF NM-18 N. & NM-128, GO WEST ON NM-128 ±14,1 MILES. THENCE SOUTHWEST (LEFT) ON BATTLE AXE RD. ±17.1 MILES, THENCE EAST (LEFT) ON LEASE RD. ±3.0 MILES, THENCE SOUTH (RIGHT) ON A PROPOSED RD. ±4247 FEET TO A POINT ±283 FEET NORTHEAST OF THIS LOCATION.

THIS EASEMENT/SERVITUDE LOCATION SHOWN HEREON HAS BEEN SURVEYED ON THE GROUND UNDER MY SUPERVISION AND PREPARED ACCORDING TO THE EVIDENCE FOUND AT THE TIME OF SURVEY, AND DATA PROVIDED BY EGO RESOURCES, INC. THIS CERTIFICATION IS MADE AND LIMITED TO THOSE PERSONS OR ENTITIES SHOWN ON THE FACE OF THIS PLAT AND IS NON-TRANSFERABLE. THIS SURVEY IS CERTIFIED FOR THIS TRANSACTION ONLY.

ALL BEARINGS. DISTANCES, AND COORDINATE VALUES CONTAINED HEREON ARE GRID BASED UPON THE NEW MEXICO STATE PLANE COORDINATE SYSTEM, EAST ZONE OF THE NORTH AMERICAN DATUM 1927, U.S. SURVEY FEET.





1400 EVERMAN PARKWAY, Ste. 197 • FT. WORTH, TEXAS 76140

TELEPHONE: (817) 744-7512 • FAX (817) 744-7548

2903 NORTH BIG SPRING • MIDLAND, TEXAS 79705

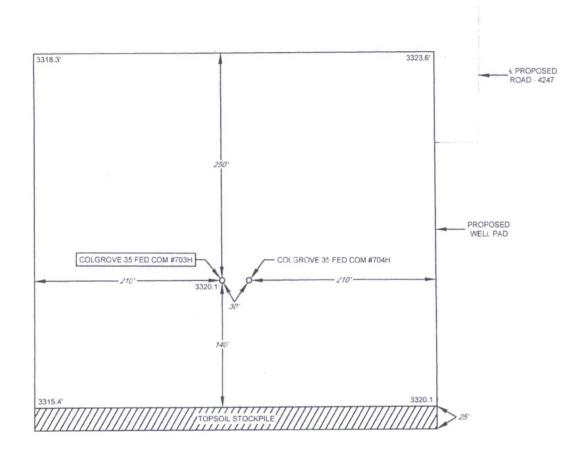
TELEPHONE: (432) 682-1653 OR (800) 767-1653 • FAX (432) 682-1743

WWW.TOPOGRAPHIC.COM



SECTION 35, TOWNSHIP 26-S, RANGE 33-E, N.M.P.M. LEA COUNTY, NEW MEXICO

DETAIL VIEW SCALE 1" 100



SECTION LINE

LEASE NAME & WELL NO. COLGROVE 35 FED COM #703H
#703H LATITUDE N 32.0008253 #703H LONGITUDE W 103.5448152

LEGEND

ALL BEARINGS, DISTANCES AND COORDINATE VALUES CONTAINED HEREON ARE GRID BASED UPON THE NEW MEXICO STATE PLANE COORDINATE SYSTEM, EAST ZONE OF THE NORTH AMERICAN DATUM 1927. U.S. SURVEY FEET

THIS PROPOSED PAD SITE LCCATION SHOWN HEREON HAS BEEN SURVEYED ON THE GROUND UNDER MY SUPERVISION AND PREPARED ACCORDING TO THE EVIDENCE FOUND AT THE TIME OF SURVEY, AND DATA PROVIDED BY EOG RESOURCES, INC. THIS CERTIFICATION IS MADE AND LIMITED TO THOSE PERSONS OR ENTITIES SHOWN ON THE FACE OF THIS PLAT AND IS NON-TRANSFERABLE. THIS SURVEY IS CERTIFIED FOR THIS TRANSACTION ONLY.

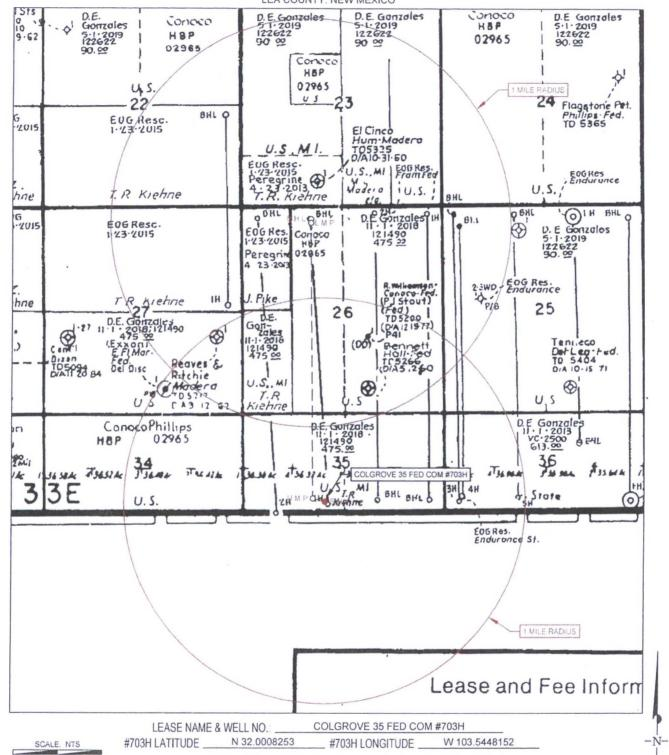


1400 EVERMAN PARKWAY, Sta. 197 - FT. WORTH. TEXAS 76140
TELEPHONE: (817) 744-7512 - FAX: (817) 744-7548
2903 NORTH BIG SPRING - MIDLAND, TEXAS 78705
TELEPHONE: (432) 682-1653 OR (800) 767-1653 - FAX: (432) 682-1743
WWW.TOPOGRAPHIC.COM

### **EXHIBIT 3**



SECTION 35, TOWNSHIP 26-S, RANGE 33-E, N.M.P.M. LEA COUNTY, NEW MEXICO



ALL BEARINGS, DISTANCES, AND COORDINATE VALUES CONTAINED HEREON ARE GRID BASED UPON THE NEW MEXICO STATE PLANE COORDINATE SYSTEM, EAST ZONE OF THE NORTH AMERICAN DATUM 1927, U.S. SURVEY FEET

THIS EASEMENT/SERVITUDE LOCATION SHOWN HEREON HAS BEEN SURVEYED ON THE GROUND JNDER MY SUPERVISION AND PREPARED ACCORDING TO THE EVIDENCE FOUND AT THE TIME OF SURVEY, AND DATA PROVIDED BY EGG RESOURCES, INC. THIS CERTIFICATION IS MADE AND LIMITED TO THOSE PERSONS OR ENTITIES SHOWN ON THE FACE OF THIS PLAT AND IS NON-TRANSFERABLE. THIS SURVEY IS CERTIFIED FOR THIS TRANSACTION ONLY.



1400 EVERMAN PARKWAY, Ste. 197 • FT. WORTH, TEXAS 76:40

TELEPHONE: (817) 744-7512 • FAX (817) 744-7548

2903 NORTH BIG SPRING • MIDLAND, TEXAS 79705

TELEPHONE: (432) 682-1653 OR (800) 787-1653 • FAX (432) 682-1743

WWW.TOPOGRAPHIC.COM

#### SECTION 35, TOWNSHIP 26-S, RANGE 33-E, N.M.P.M. LEA COUNTY, NEW MEXICO COLGROVE INFRASTRUCTURE MAP SCALE: 1" = 1000' 500 1000' 26 25 27 26 35 36 34 35 **COLGROVE 35** CTB SEE DETAIL **COLGROVE 35** FED COM #701H **COLGROVE 35 COLGROVE 35** COLGROVE 35 **COLGROVE 35** FED COM #702H 35 36 34 35 FED COM #703H FED COM #705H FED COM #707H DHE-COLGROVE 35 COLGROVE 35 **COLGROVE 35 TEXAS TEXAS** FED COM #708H FED COM #704H FED COM #706H -TOTAL FOOTAGE 7,722 FT FLOW LINE -TOTAL FOOTAGE 7,542 FT LEASE RD. **COLGROVE 35 CTB** TO COLGROVE 35 FED COM COLGROVE 35 FED COM #707H & #708H. .2,084 FT #701H & #702H. 3.062 FT COLGROVE 35 FED COM TO COLGROVE 35 FED COM #705H & #706H.... #703H & #704H. 3,428 FT .1,413 FT TO COLGROVE 35 FED COM TO COLGROVE 35 FED COM #703H & #704H..... #705H & #706H..... TO COLGROVE 35 FED COM 1,843 FT 4,247 FT #707H & #708H. .3,188 FT COLGROVE 35 FED COM #701H & #702H. 5.946 FT COLGROVE 35 CTB... .3.011 FT ELECTRIC LINE -TOTAL FOOTAGE 3,090 FT eog resources, inc. **REVISION:** COLGROVE MML 04/22/16 INFRASTRUCTURE MAP MML 05/02/16 DATE: 04/20/16 **DETAIL VIEW** FILE: SK\_COLGROVE\_EXHIBIT5\_REV2 NOT TO SCALE

DRAWN BY:

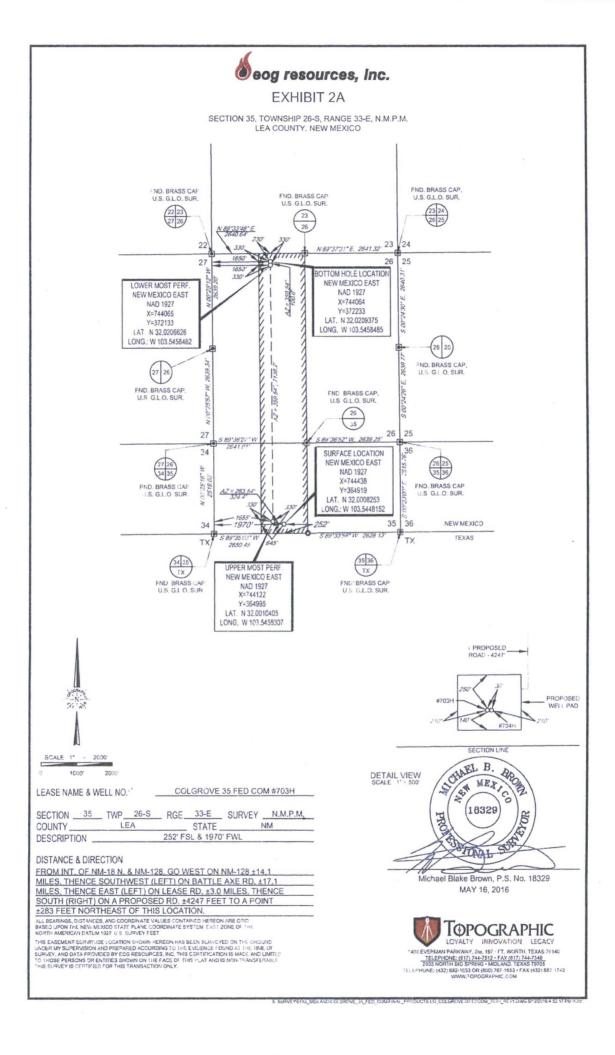
SHEET:

MML

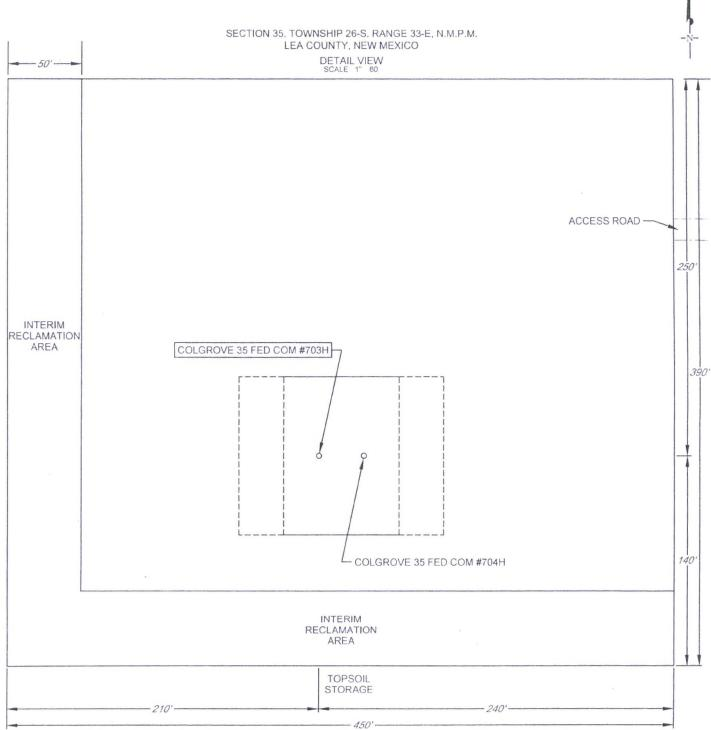
1 OF 1

### PROPOSED NEW PIPELINES:

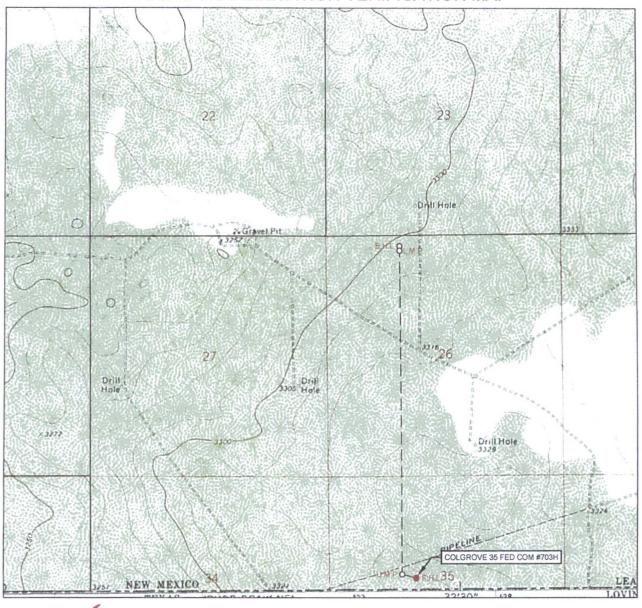
Do New Proposed Pipelines need BLM ROW? Yes No					
Type	Product	Size	PSI	Material	<u>Ditch Width</u>
Buried Surface Buried Surface Buried Surface Buried Surface Buried Surface Buried Surface Surface	2 Gas Lifts 2 Flowlines Oil Prod Water Prod Water	3" 4"		Flex Steel Poly Steel / Poly Steel / Poly Steel / Poly	4 ft 4 ft ft ft ft
Will we apply for an electric line with this APD? ☐ Yes ☐ No Will we apply for an electric line in the future by sundry? ☐ Yes ☐ No					







## LOCATION & ELEVATION VERIFICATION MAP



## Seog resources, inc.

LEASE NAME & WELL NO.: COLGROVE 35 FED COM #703H

N 32.0008253

LATITUDE

SECTION 35 TWP 26-S RGE 33-E SURVEY N.M.P.M.

 COUNTY
 LEA
 STATE
 NM
 ELEVATION
 33200

 DESCRIPTION
 252 FSL & 1970 FWL

\_ LONGITUDE \_

W 103.5448152

THIS EASEMENT/SERVITUDE LOCATION SHOWN HEREON HAS BEEN SURVEYED ON THE GROUND UNDER MY SUPERVISION AND PREPARED ACCORDING TO THE EVIDENCE FOUND AT THE TIME OF SURVEY, AND DATA PROVIDED BY EOG RESOURCES, INC. THIS CERTIFICATION IS MADE AND LIMITED TO THOSE PERSONS OR ENTITIES SHOWN ON THE FACE OF THIS PLAT AND IS NON-TRANSFERABLE. THIS SURVEY IS CERTIFIED FOR THIS TRANSACTION ONLY.

ALL BEARINGS, DISTANCES, AND COORDINATE VALUES CONTAINED HEREON ARE GRID BASED UPON THE NEW MEXICO STATE PLANE COORDINATE SYSTEM, EAST ZONE OF THE NORTH AMERICAN DATUM 1927 U.S. SURVEY FEET





1400 EVERMAN PARKWAY, Ste. 197 · FT. WORTH, TEXAS 76140
TELEPHONE: (817) 744-7512 · FAX (817) 744-7548
2903 NORTH BIG SPRING - MIDLAND, TEXAS 78705
TELEPHONE: (432) 682-1653 OR (800) 767-1653 · FAX (432) 682-1743
WWW.TOPOGRAPHIC.COM



Colgrove 35 Fed Com Water Source Map Sec 35, T26S, R35

Lea County, NM