

**DISTANCE & DIRECTION** 

ź

FROM INT. OF NM-128 N. & HWY. 21 HEAD EAST ON NM-128 E ±6.5 MILES, THENCE SOUTH (RIGHT) ON

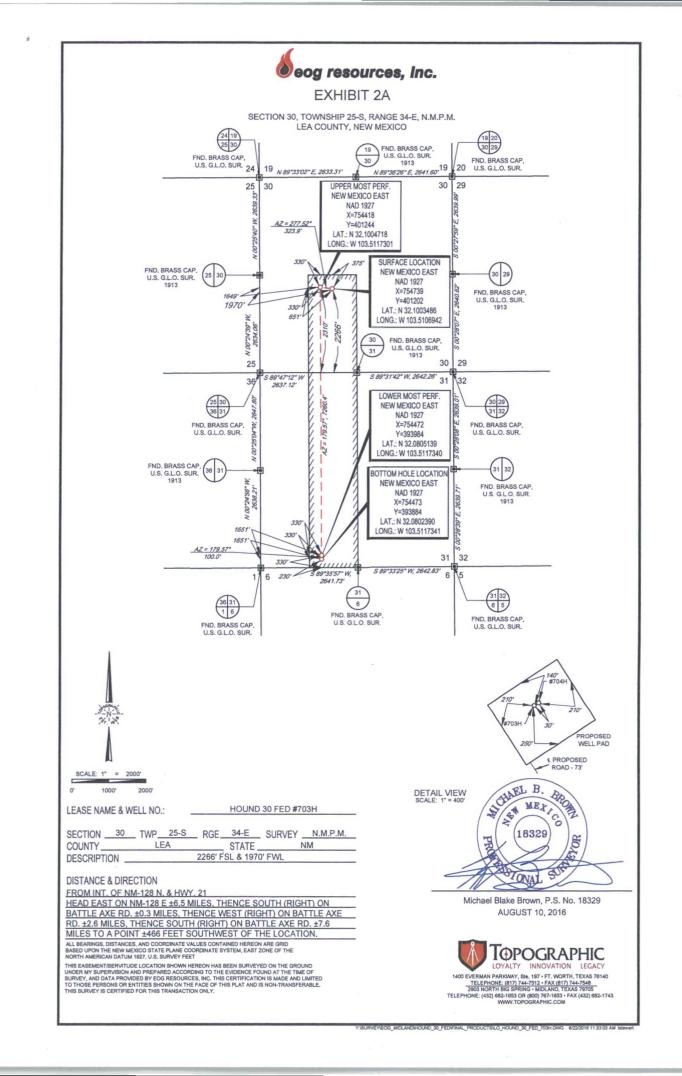
BATTLE AXE RD. ±0.3 MILES, THENCE WEST (RIGHT) ON BATTLE AXE RD. ±2.6 MILES, THENCE SOUTH (RIGHT) ON BATTLE AXE RD. ±7.6 MILES TO A POINT ±466 FEET SOUTHWEST OF THE LOCATION.

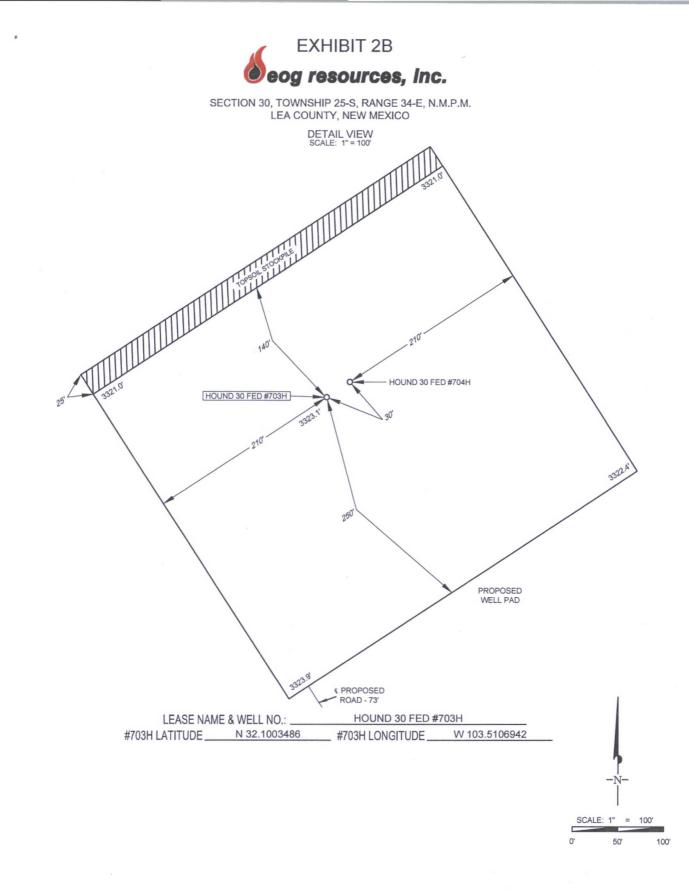
THIS EASEMENT/SERVITUDE LOCATION SHOWN HEREON HAS BEEN SURVEYED ON THE GROUND UNDER MY SUPERVISION AND PREPARED ACCORDING TO THE EVIDENCE FOUND AT THE TIME OF SURVEY, AND DATA PROVIDED BY EOG RESOURCES, INC. THIS CERTIFICATION IS MADE AND LIMITED TO THOSE PERSONS OR ENTITIES SHOWN ON THE FACE OF THIS PLAT AND IS NON-TRANSFERABLE. THIS SURVEY IS CERTIFIED FOR THIS DURING THE OWN TRANSACTION ONLY

ALL BEARINGS, DISTANCES, AND COORDINATE VALUES CONTAINED HEREON ARE GRID BASED UPON THE NEW MEXICO STATE PLANE COORDINATE SYSTEM, EAST ZONE OF THE NORTH AMERICAN DATUM 1927, U.S. SURVEY FEET.

SCALE: 1" = 10000' 0' 5000' 10000'

**IOPOGRAP** LOYALTY INNOVATION LEGACY 1400 EVERMAN PARKWAY, Ste. 197 • FT. WORTH, TEXAS 76140 TELEPHONE: (817) 744-7512 FAX (817) 744-7548 2903 NORTH BIG SPRING • MIDLAND, TEXAS 79705 TELEPHONE: (432) 682-1653 OR (800) 767-1653 • FAX (432) 682-1743 WW.TOPOGRAPHIC.COM







ALL BEARINGS, DISTANCES, AND COORDINATE VALUES CONTAINED HEREON ARE GRID BASED UPON THE NEW MEXICO STATE PLANE COORDINATE SYSTEM, EAST ZONE OF THE NORTH AMERICAN DATUM 1927, U.S. SURVEY FEET

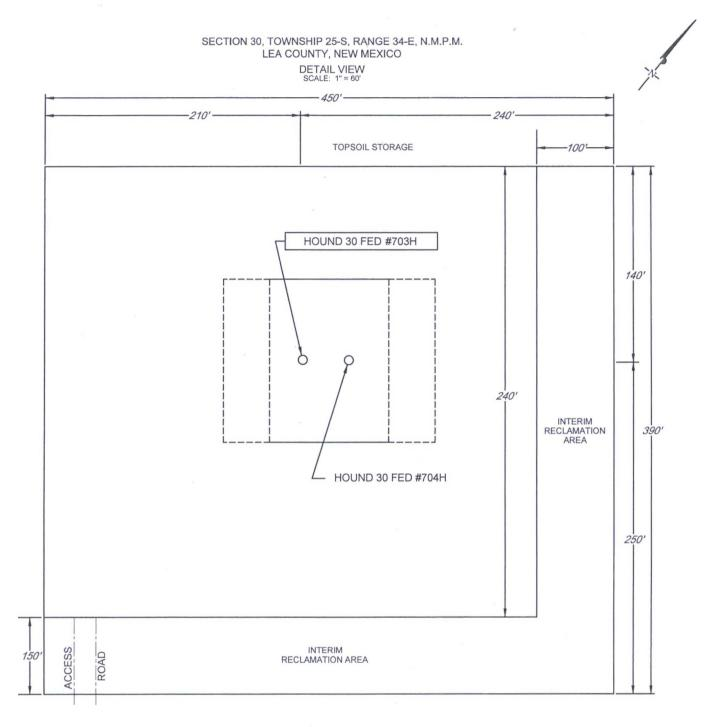
THIS PROPOSED PAD SITE LOCATION SHOWN HEREON HAS BEEN SURVEYED ON THE GROUND UNDER MY SUPERVISION AND PREPARED ACCORDING TO THE EVIDENCE FOUND AT THE TIME OF SURVEY, AND DATA PROVIDED BY EOG RESOURCES, INC. THIS CERTIFICATION IS MADE AND LIMITED TO THOSE PERSONS OF ENTITIES SHOWN ON THE FACE OF THIS PLAT AND IS NON-TRANSFERABLE. THIS SURVEY IS CERTIFIED FOR THIS TRANSACTION ONLY.

ORIGINAL DOCUMENT SIZE: 8.5" X 11"

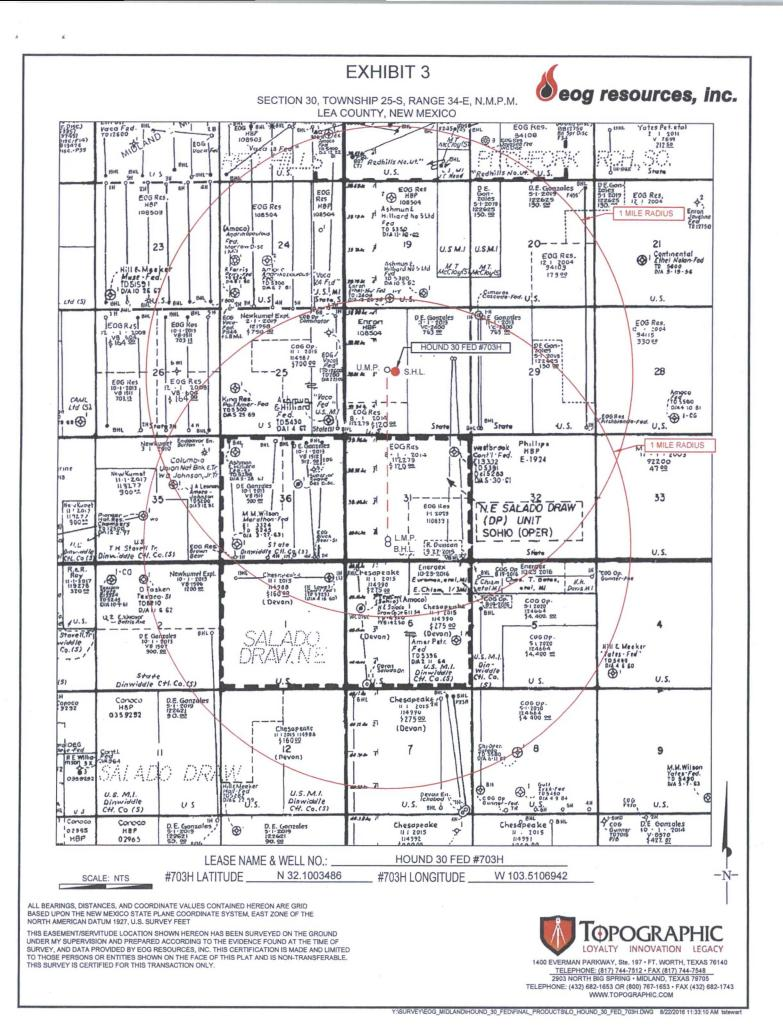


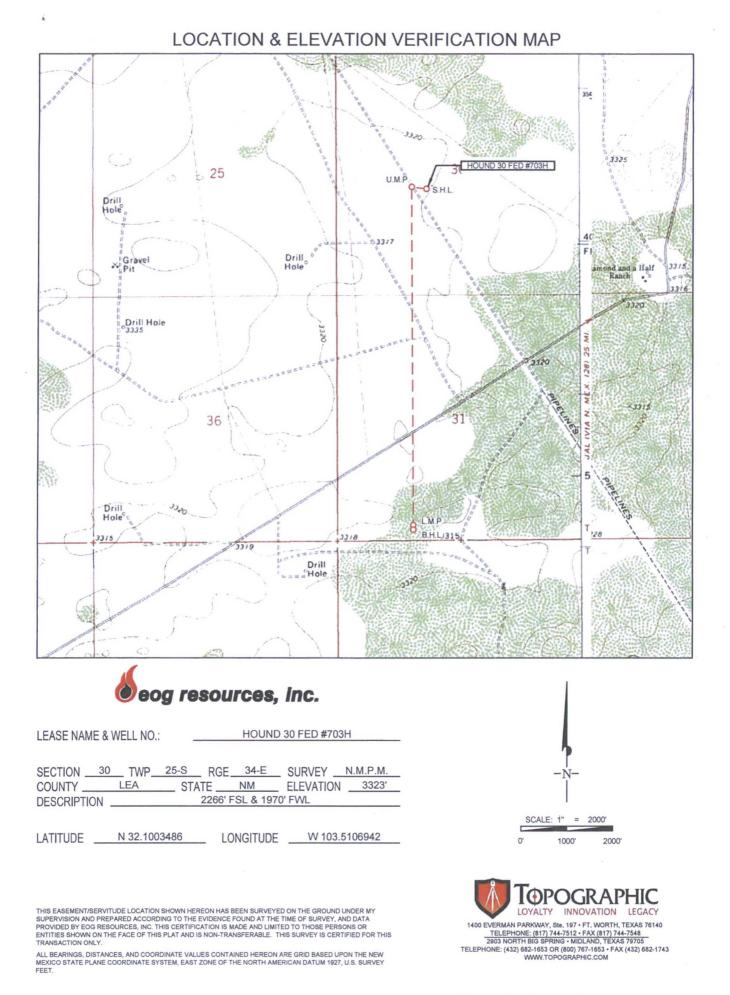
a'

## RECLAMATION AND FACILITY DIAGRAM - PRODUCTION FACILITIES DIAGRAM

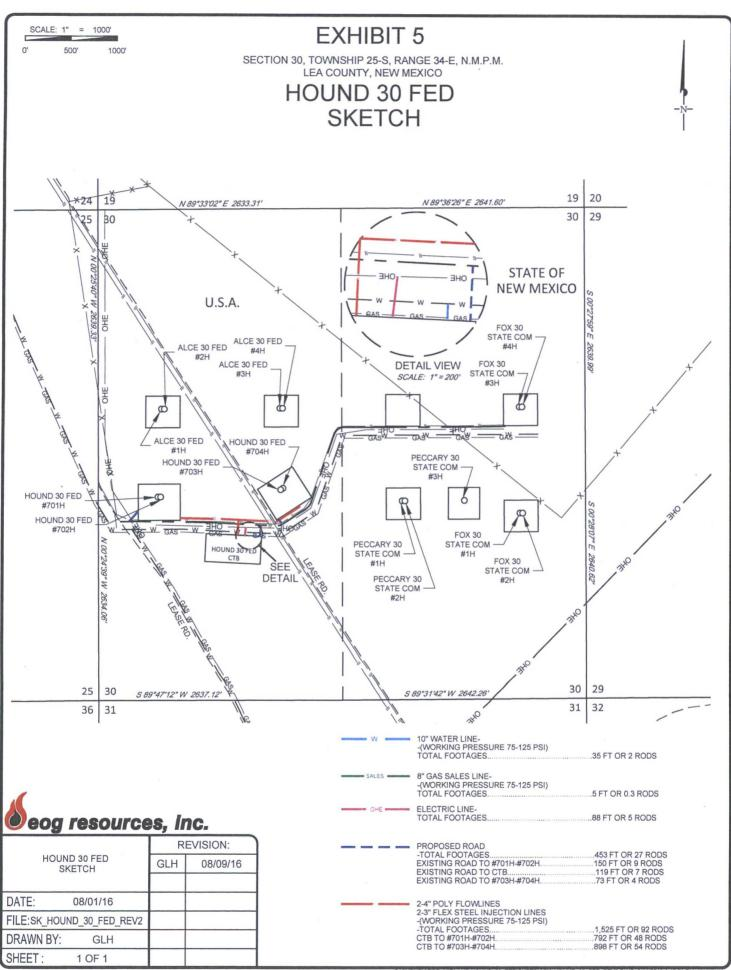


Y:\SURVEY\EOG\_MIDLAND\HOUND\_30\_FED\FINAL\_PRODUCTS\LO\_HOUND\_30\_FED\_703H.DWG 8/22/2016 11:33:07 AM tstewart





Y:\SURVEY/EOG\_MIDLAND\HOUND\_30\_FED\FINAL\_PRODUCTS\LO\_HOUND\_30\_FED\_703H.DWG 8/22/2016 11:32:57 AM tstewart



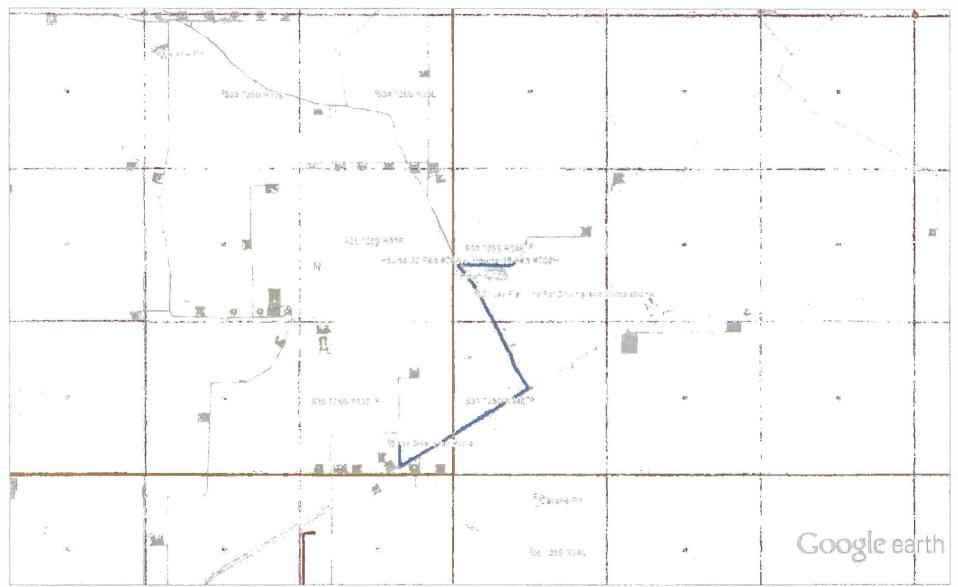
S:ISURVEYIEOG\_MIDLAND/HOUND\_30\_FEDISKETCHISK\_HOUND\_30\_FED\_REV2.DWG\_8/11/2016\_1:45:51 PM\_ghombed

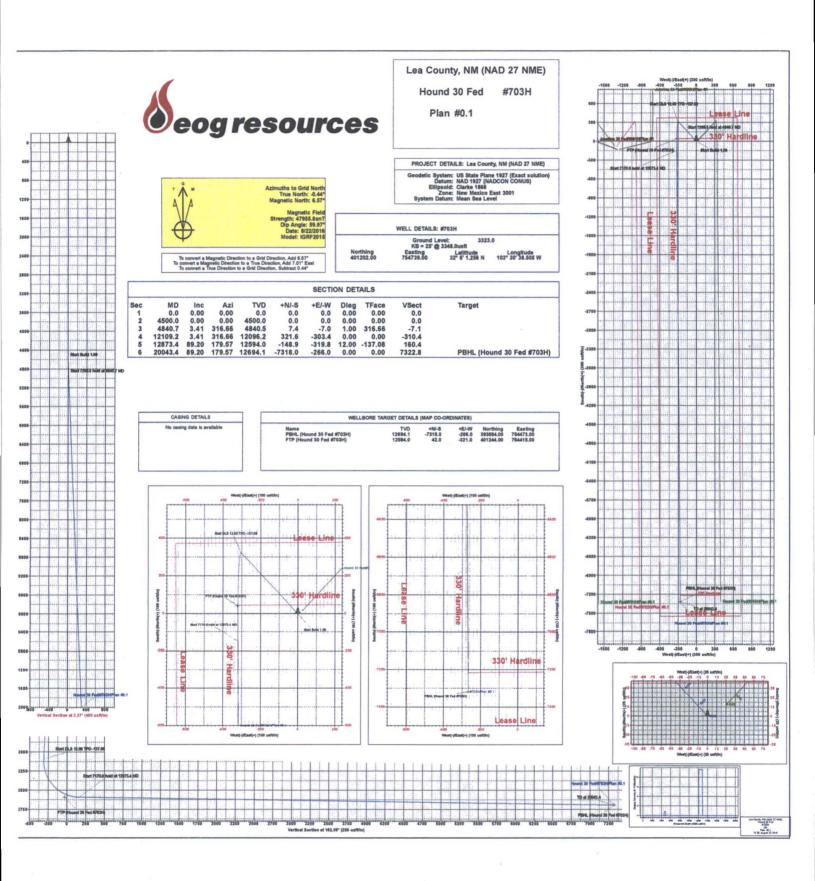
## Hound 30 Fed Caliche and Water Source Map

## Hound 30 Fed #701H - #704H Wells - \$30 T255 R34E

Caliche Pits located in S6 T26S R34E and S23 T25S R34E

Water Source Black Bear Frac Pond located in S36 T25S R33E12" Lay Flat will leave the Black Bear Frac Pond heading S following existing lease road. Turn and head NE following Battle Axe Road. Turn and head NW following lease road. Turn and head E to locations on N side of lease road.





and the second se

and the second second