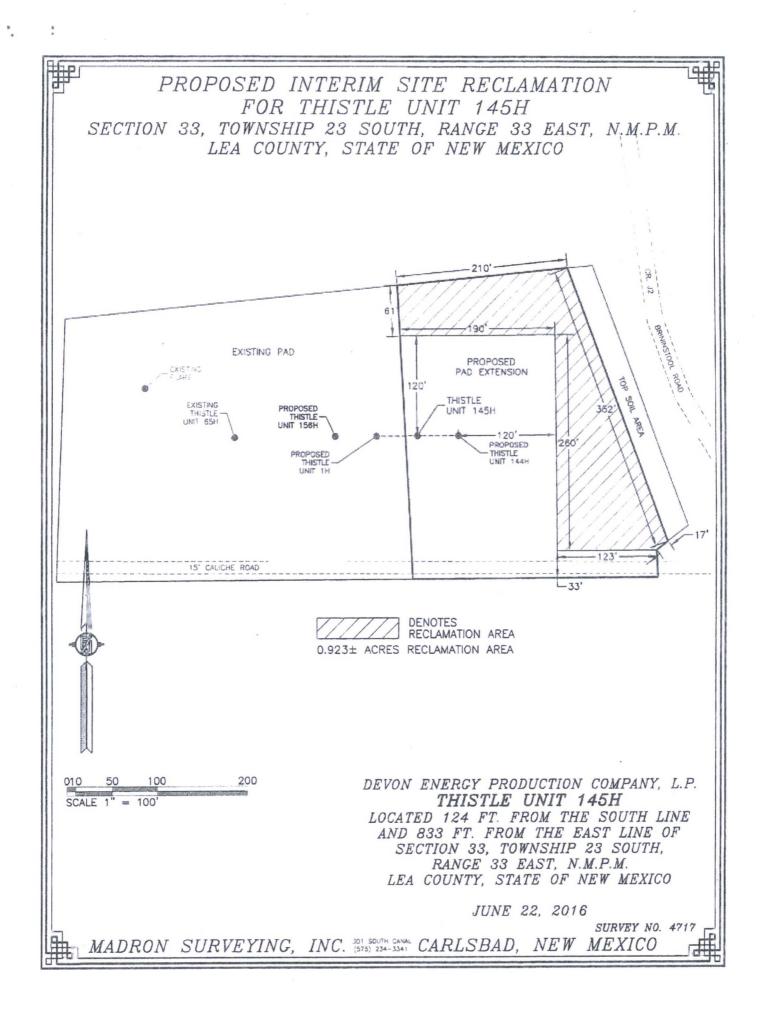
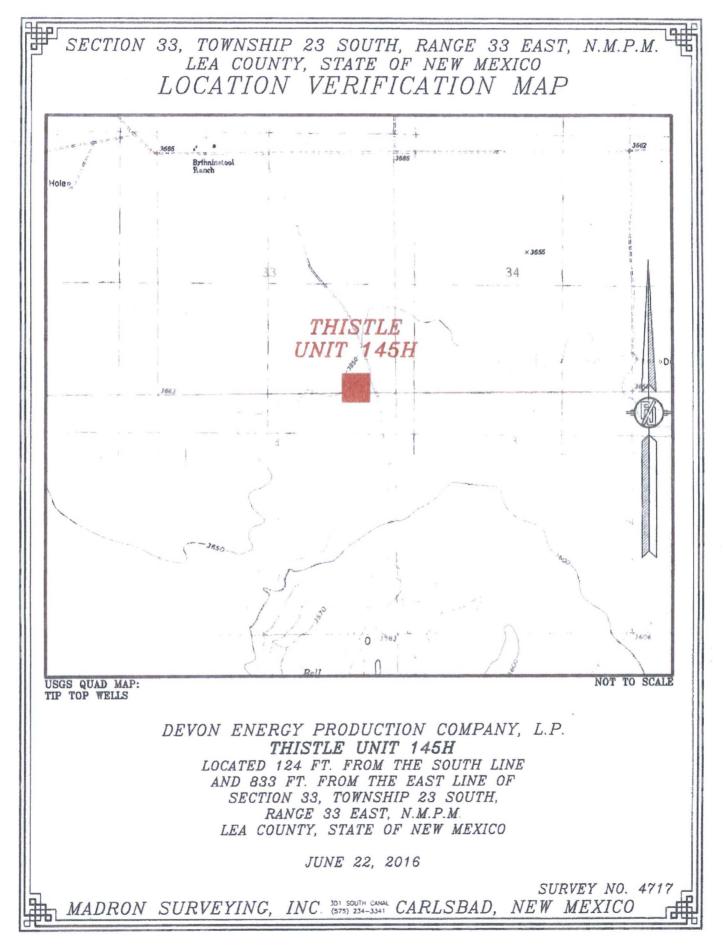


.

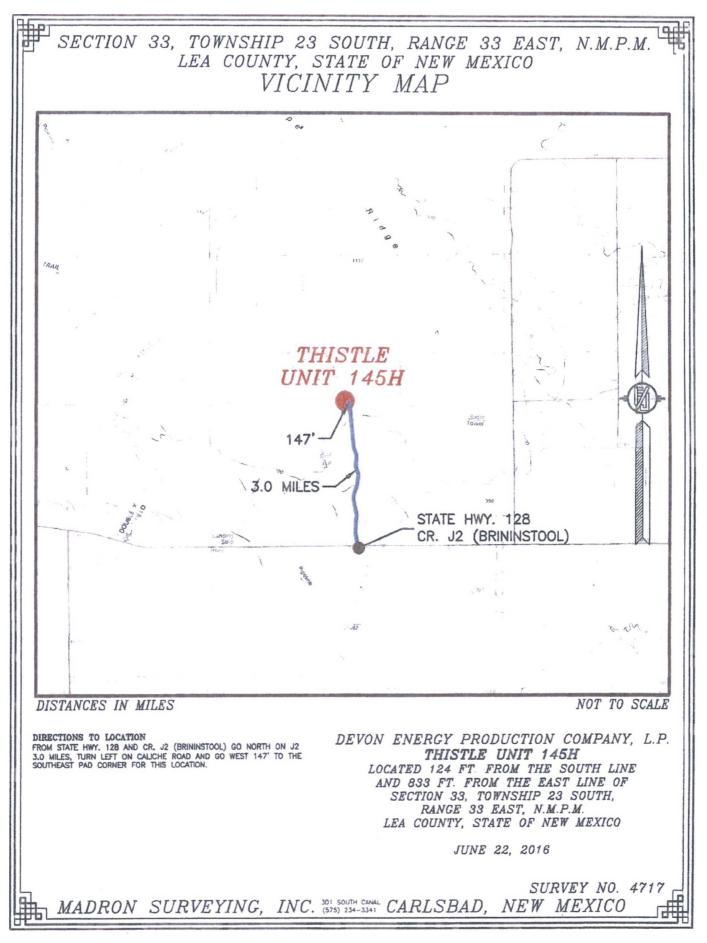
1






.

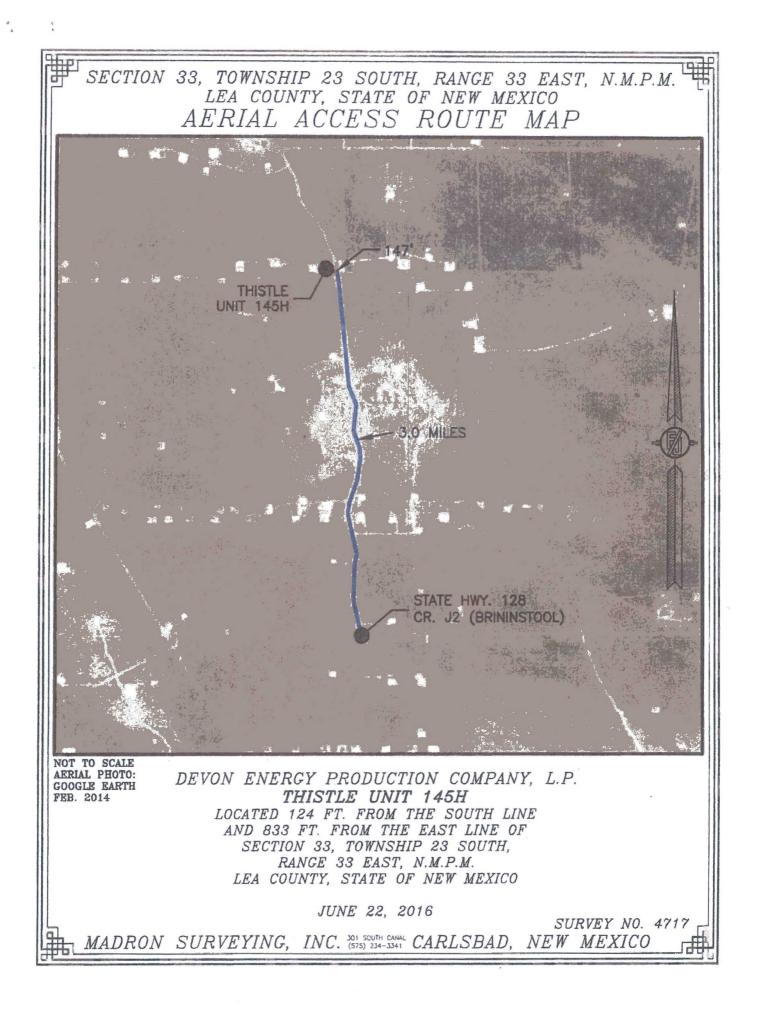
4

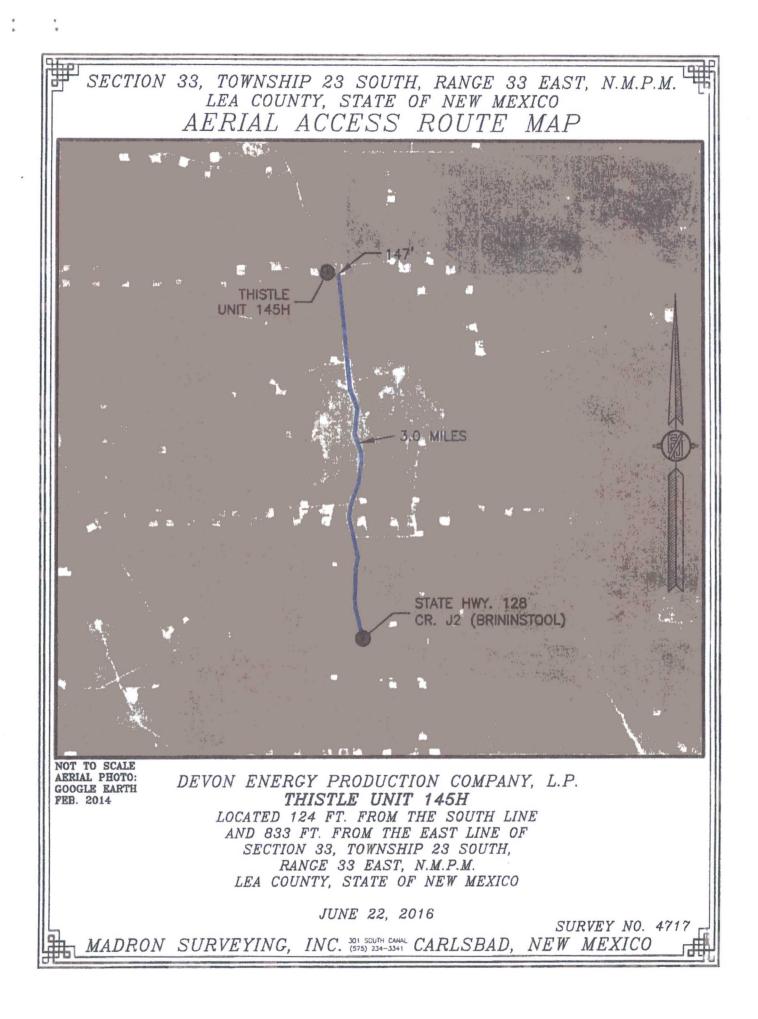


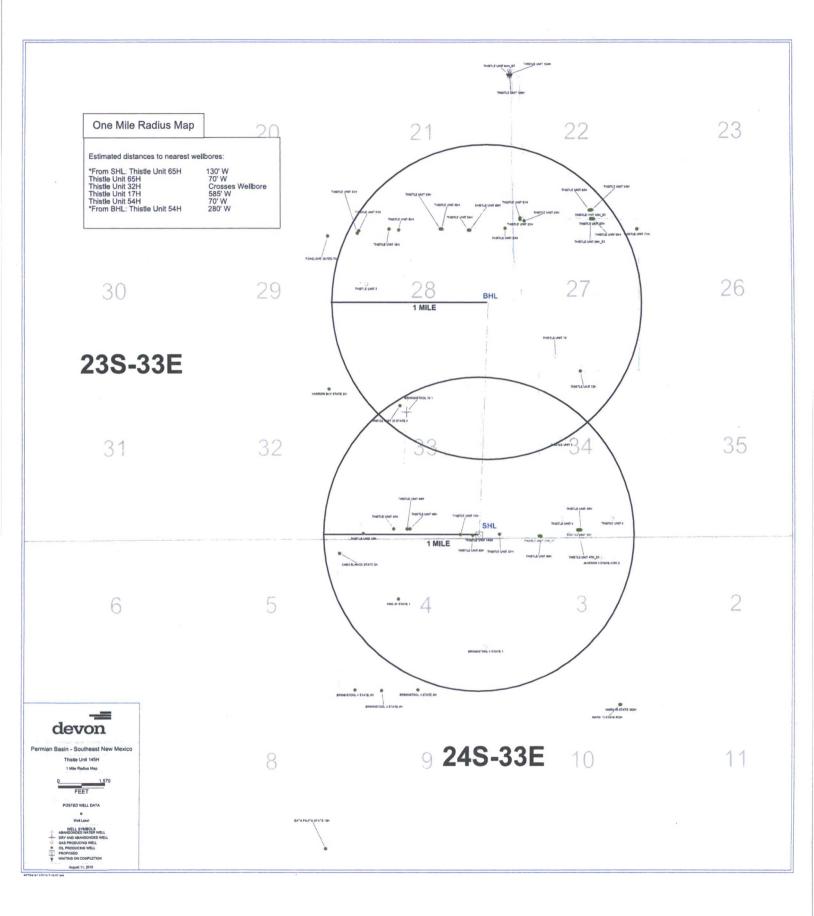
*

4

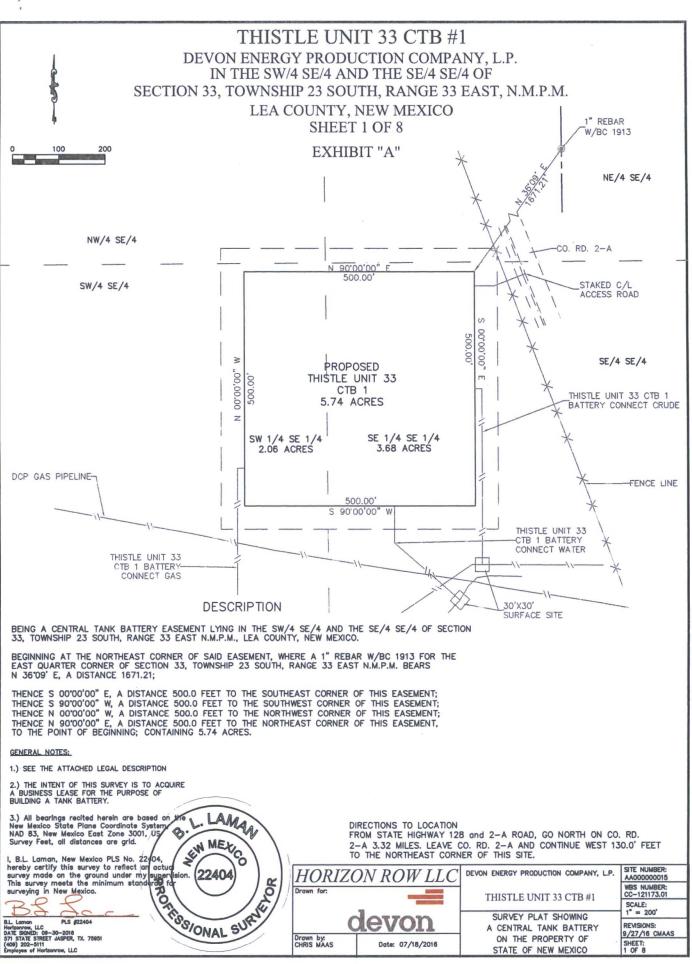


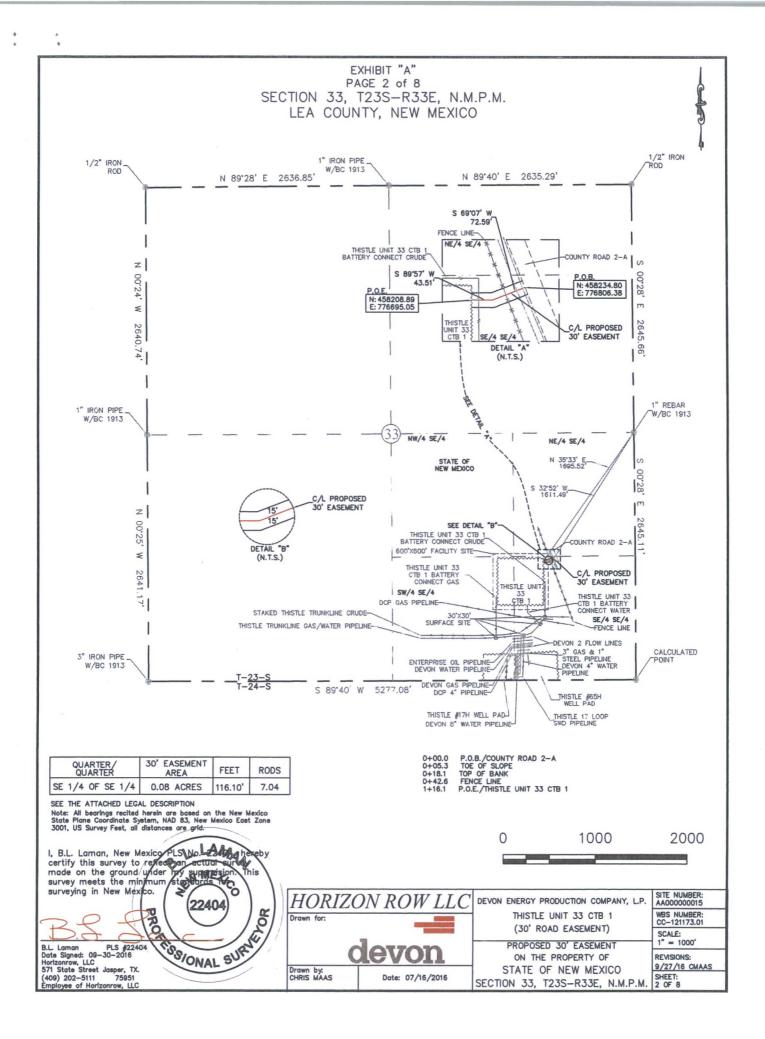






* *





LEGAL DESCRIPTION

FOR

DEVON ENERGY PRODUCTION COMPANY, L.P.

STATE OF NEW MEXICO

30' EASEMENT DESCRIPTION:

BEING an easement thirty (30) feet in width lying fifteen (15) feet on the right side and fifteen (15) feet on the left side of the survey centerline described below, being out of the southeast quarter of the southeast quarter (SE ¹/₄ SE ¹/₄) of Section 33, Township 23 South, Range 33 East, N.M.P.M., Lea County, New Mexico, and being out of a parcel of land owned by the State of New Mexico. Said centerline of easement being more particularly described as follows:

Commencing from a 1" rebar w/ BC1913 found for the east quarter corner of Section 33, T23S-R33E, N.M.P.M., Lea County, New Mexico;

Thence S 32°52' W, a distance of 1611.49' to the **Point of Beginning** of this easement having coordinates of Northing=458234.80 feet, Easting=776806.38 feet and continuing the following courses;

Thence S 69°07' W, a distance of 72.59' to an angle point;

Thence S 89°57' E, a distance of 43.51' to the **Point of Ending** having coordinates of Northing=458208.89 feet, Easting=776695.05 feet, from said point a 1" rebar w/ BC1913 found for the east quarter corner of Section 33, T23S-R33E, N.M.P.M., Lea County, New Mexico bears N 35°33' E a distance of 1695.52', covering **116.10' or 7.04 rods** and having an area of **0.08 acres**.

NOTES:

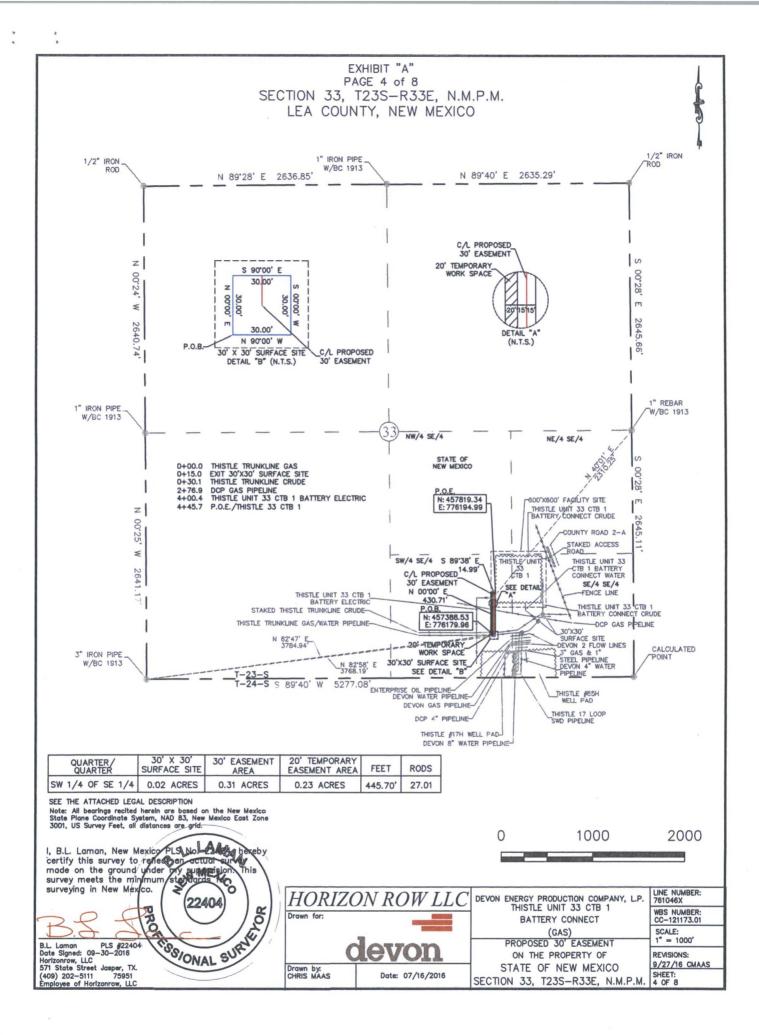
Bearings, distances and coordinates shown herein are based on New Mexico State Plane Coordinate System, NAD 83, East Zone 3001, US Survey Feet, all distances are grid.

I, B.L. Laman, New Mexico PLS No. 22404, hereby certify this survey to reflect an actual survey made on the ground under my supervision. This survey meets the minimum standards for surveying in New Mexico.

B.L. Laman PLS 22404 Date Signed: 09/30/2016 Horizon Row, LLC 571 State Street, Jasper, TX (409) 202-5111 75951 Employee of Horizon Row, LLC



Sheet 3 of 8



LEGAL DESCRIPTION

FOR

DEVON ENERGY PRODUCTION COMPANY, L.P.

STATE OF NEW MEXICO

30' EASEMENT DESCRIPTION:

BEING an easement thirty (30) feet in width lying fifteen (15) feet on the right side and fifteen (15) feet on the left side of the survey centerline described below, being out of the southwest quarter of the southeast quarter (SW ¼ SE ¼) of Section 33, Township 23 South, Range 33 East, N.M.P.M., Lea County, New Mexico, and being out of a parcel of land owned by the State of New Mexico. Said centerline of easement being more particularly described as follows:

Commencing from a 3" iron pipe w/ BC1913 found for the southwest corner of Section 33, T23S-R33E, N.M.P.M., Lea County, New Mexico;

Thence N 82°47' E, a distance of 3784.94' to the **Point of Beginning** of this easement having coordinates of Northing=457388.53 feet, Easting=776179.96 feet and continuing the following courses;

Thence N 00°00' E, a distance of 430.71' to an angle point;

Thence S 89°38' E, a distance of 14.99' to the **Point of Ending** having coordinates of Northing=457819.34 feet, Easting=776194.99 feet, from said point a 1" rebar w/ BC1913 found for the east quarter corner of Section 33, T23S-R33E, N.M.P.M., Lea County, New Mexico bears N 40°01' E a distance of 2310.25', covering **445.70' or 27.01 rods** and having an area of **0.31 acres**.

20' TEMPORARY WORK SPACE DESCRIPTION:

Being a temporary work space twenty (20) feet in width lying on the left side and adjoining the left side of the above described thirty (30) feet easement, having a total area of **0.23 acres.**

30' X 30' SURFACE SITE EASEMENT DESCRIPTION:

Being a surface site easement thirty (30) feet in width and thirty (30) feet in length and out of the southwest quarter of the southeast quarter (SW ½ SE ½) of Section 33, T23S-R33E, N.M.P.M. Lea County, New Mexico, and being more particularly described as follows;

Commencing from a 3" iron pipe w/ BC 1913 for the southwest corner of Section 33, T23S-R33E, N.M.P.M., Lea County, New Mexico;

Thence N 82°58' E a distance of 3768.19'to the Point of Beginning of this surface site and continuing the following courses;

N 00°00' E a distance of 30.00' to a point; S 90°00' E a distance of 30.00' to a point; S 00°00' W a distance of 30.00' to a point; N 90°00' W a distance of 30.00' to the point of beginning, having an area of **0.02 acre**.

NOTES:

Bearings, distances and coordinates shown herein are based on New Mexico State Plane Coordinate System, NAD 83, East Zone 3001, US Survey Feet, all distances are grid.

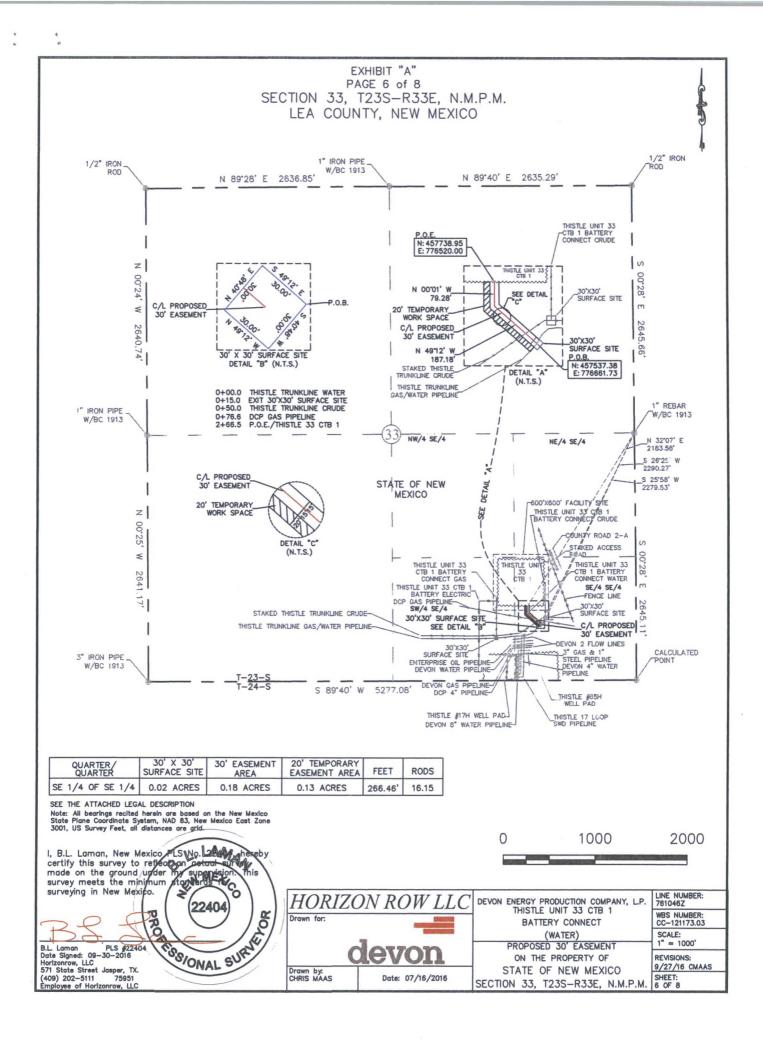
I, B.L. Laman, New Mexico PLS No. 22404, hereby certify this survey to reflect an actual survey made on the ground under my supervision. This survey meets the minimum standards for surveying in New Mexico.

B.L. Laman PLS 22404

Date Signed: 09/30/2016 Horizon Row, LLC 571 State Street, Jasper, TX (409) 202-5111 75951 Employee of Horizon Row, LLC



Sheet 5 of 8



LEGAL DESCRIPTION

FOR

DEVON ENERGY PRODUCTION COMPANY, L.P.

STATE OF NEW MEXICO

30' EASEMENT DESCRIPTION:

BEING an easement thirty (30) feet in width lying fifteen (15) feet on the right side and fifteen (15) feet on the left side of the survey centerline described below, being out of the southeast quarter of the southeast quarter (SE ¼ SE ¼) of Section 33, Township 23 South, Range 33 East, N.M.P.M., Lea County, New Mexico, and being out of a parcel of land owned by the State of New Mexico. Said centerline of easement being more particularly described as follows:

Commencing from a 1" rebar w/ BC1913 found for the east quarter corner of Section 33, T23S-R33E, N.M.P.M., Lea County, New Mexico;

Thence S 26°25' W, a distance of 2290.27' to the **Point of Beginning** of this easement having coordinates of Northing=457537.38 feet, Easting=776661.73 feet and continuing the following courses;

Thence N 49°12' W, a distance of 187.18' to an angle point;

Thence N 00°01' W, a distance of 79.28' to the **Point of Ending** having coordinates of Northing=457738.95 feet, Easting=776520.00 feet, from said point a 1" rebar w/ BC1913 found for the east quarter corner of Section 33, T23S-R33E, N.M.P.M., Lea County, New Mexico bears N 32°07' E a distance of 2183.58', covering **266.46' or 16.15 rods** and having an area of **0.18 acres**.

20' TEMPORARY WORKSPACE DESCRIPTION:

Being a temporary work space twenty (20) feet in width lying on the left side and adjoining the left side of the above described thirty (30) feet easement, having a total area of **0.13 acres.**

30' X 30' SURFACE SITE EASEMENT DESCRIPTION:

Being a surface site easement thirty (30) feet in width and thirty (30) feet in length and out of the southeast quarter of the southeast quarter (SE ¼ SE ¼) of Section 33, T23S-R33E, N.M.P.M. Lea County, New Mexico, and being more particularly described as follows;

Commencing from a 1" rebar w/ BC 1913 for the east quarter corner of Section 33, T23S-R33E, N.M.P.M., Lea County, New Mexico;

Thence S 25°58' W a distance of 2279.53' to the Point of Beginning of this surface site and continuing the following courses;

S 40°48' W a distance of 30.00' to a point; N 49°12' W a distance of 30.00' to a point; N 40°48' E a distance of 30.00' to a point; S 49°12' E a distance of 30.00' to the point of beginning, having an area of **0.02 acre**.

NOTES:

Bearings, distances and coordinates shown herein are based on New Mexico State Plane Coordinate System, NAD 83, East Zone 3001, US Survey Feet, all distances are grid.


I, B.L. Laman, New Mexico PLS No. 22404, hereby certify this survey to reflect an actual survey made on the ground under my supervision. This survey meets the minimum standards for surveying in New Mexico.

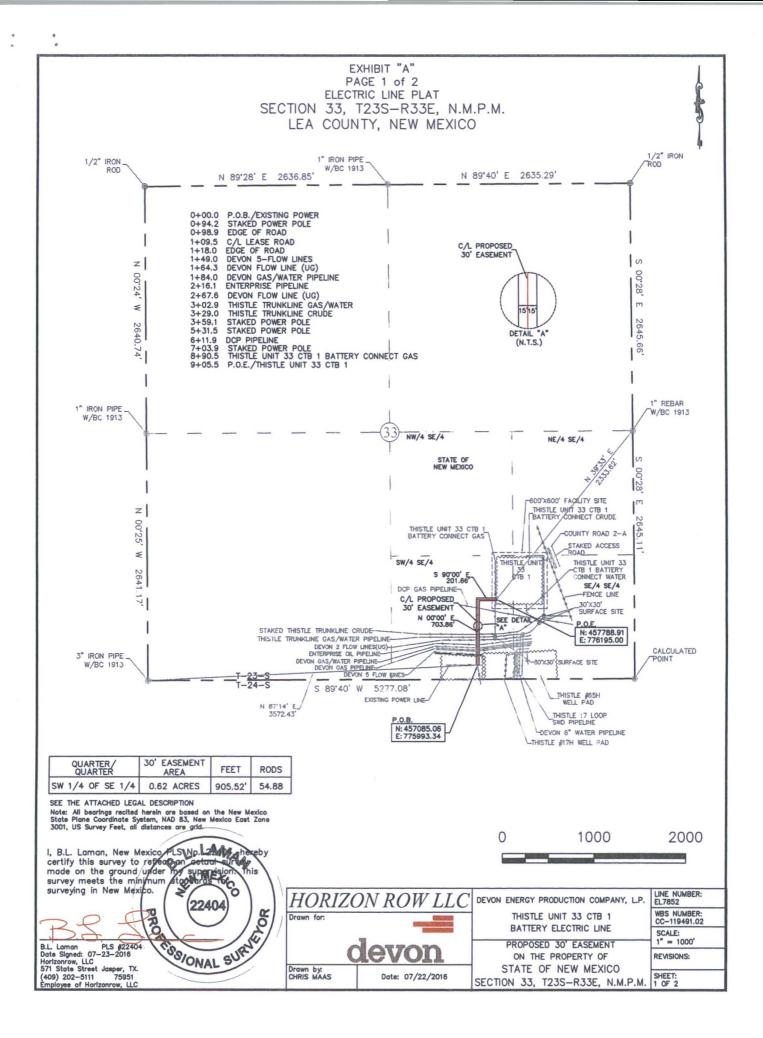
B.L. Laman PLS 22404

Date Signed: 09/30/2016 Horizon Row, LLC 571 State Street, Jasper, TX (409) 202-5111 75951 Employee of Horizon Row, LLC



Sheet 7 of 8





LEGAL DESCRIPTION

FOR

DEVON ENERGY PRODUCTION COMPANY, L.P.

ELECTRIC LINE PLAT

STATE OF NEW MEXICO

30' EASEMENT DESCRIPTION:

BEING an easement thirty (30) feet in width lying fifteen (15) feet on the right side and fifteen (15) feet on the left side of the survey centerline described below, being out of the southwest quarter of the southeast quarter (SW ¼ SE ¼) of Section 33, Township 23 South, Range 33 East, N.M.P.M., Lea County, New Mexico, and being out of a parcel of land owned by the State of New Mexico. Said centerline of easement being more particularly described as follows:

Commencing from a 3" iron pipe w/ BC1913 found for the southwest corner of Section 33, T23S-R33E, N.M.P.M., Lea County, New Mexico;

Thence N 87°14' E, a distance of 3572.43' to the **Point of Beginning** of this easement having coordinates of Northing=457085.06 feet, Easting=775993.34 feet and continuing the following courses;

Thence N 00°00' E, a distance of 703.86' to an angle point;

Thence S 90°00' E, a distance of 201.66' to the **Point of Ending** having coordinates of Northing=457788.91 feet, Easting=776195.00 feet, from said point a 1" rebar w/ BC1913 found for the east quarter corner of Section 33, T23S-R33E, N.M.P.M., Lea County, New Mexico bears N 39°33' E a distance of 2333.62', covering **905.52' or 54.88 rods** and having an area of **0.62 acres**.

NOTES:

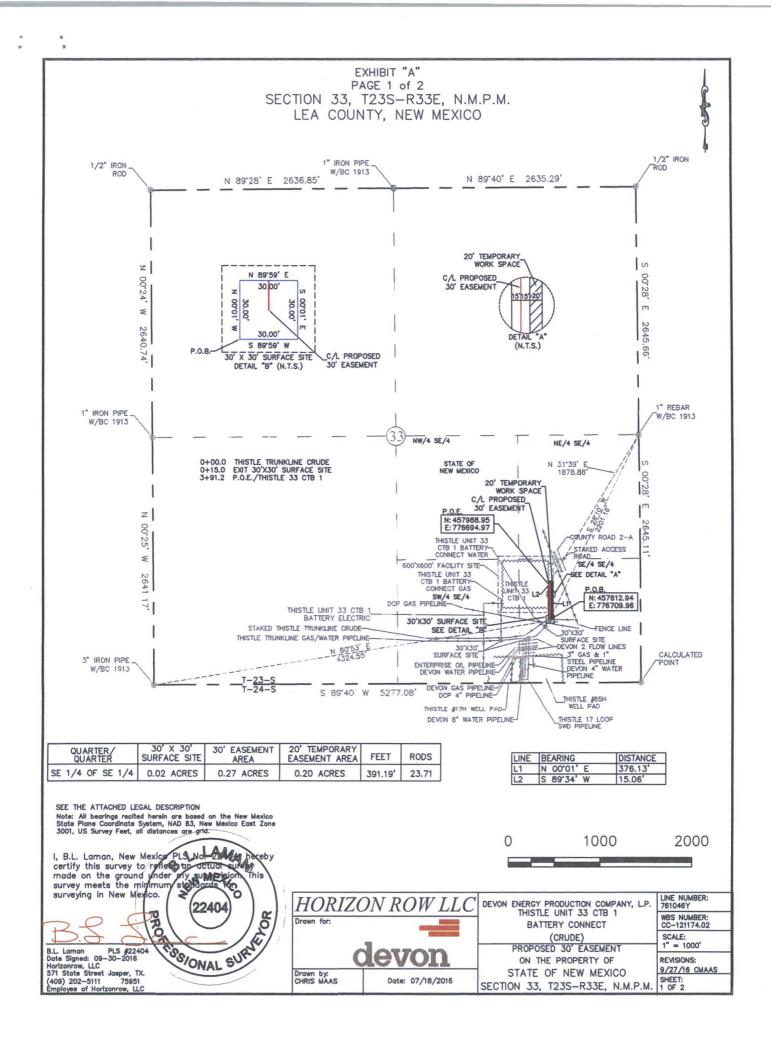
Bearings, distances and coordinates shown herein are based on New Mexico State Plane Coordinate System, NAD 83, East Zone 3001, US Survey Feet, all distances are grid.

I, B.L. Laman, New Mexico PLS No. 22404, hereby certify this survey to reflect an actual survey made on the ground under my supervision. This survey meets the minimum standards for surveying in New Mexico.

B.L. Laman PLS 22404

Date Signed: 07/23/2016 Horizon Row, LLC 571 State Street, Jasper, TX (409) 202-5111 75951 Employee of Horizon Row, LLC





LEGAL DESCRIPTION

FOR

DEVON ENERGY PRODUCTION COMPANY, L.P.

STATE OF NEW MEXICO

30' EASEMENT DESCRIPTION:

BEING an easement thirty (30) feet in width lying fifteen (15) feet on the right side and fifteen (15) feet on the left side of the survey centerline described below, being out of the southeast quarter of the southeast quarter (SE ¹/₄ SE ¹/₄) of Section 33, Township 23 South, Range 33 East, N.M.P.M., Lea County, New Mexico, and being out of a parcel of land owned by the State of New Mexico. Said centerline of easement being more particularly described as follows:

Commencing from a 1" rebar w/ BC1913 found for the east quarter corner of Section 33, T23S-R33E, N.M.P.M., Lea County, New Mexico;

Thence S 26°10' W, a distance of 2201.16' to the **Point of Beginning** of this easement having coordinates of Northing=457612.94 feet, Easting=776709.96 feet and continuing the following courses;

Thence N 00°01' E, a distance of 376.13' to an angle point;

Thence S 89°34' W, a distance of 15.06' to the **Point of Ending** having coordinates of Northing=457988.95 feet, Easting=776694.97 feet, from said point a 1" rebar w/ BC1913 found for the east quarter corner of Section 33, T23S-R33E, N.M.P.M., Lea County, New Mexico bears N 31°39' E a distance of 1878.88', covering **391.19' or 23.71 rods** and having an area of **0.27 acres**.

20' TEMPORARY WORK SPACE DESCRIPTION:

Being a temporary work space twenty (20) feet in width lying on the right side and adjoining the right side of the above described thirty (30) feet easement, having a total area of **0.20 acres**.

30' X 30' SURFACE SITE EASEMENT DESCRIPTION:

Being a surface site easement thirty (30) feet in width and thirty (30) feet in length and out of the southeast quarter of the southeast quarter (SE ¼ SE ¼) of Section 33, T23S-R33E, N.M.P.M. Lea County, New Mexico, and being more particularly described as follows;

Commencing from a 3" iron pipe w/ BC 1913 for the southwest corner of Section 33, T23S-R33E, N.M.P.M., Lea County, New Mexico;

Thence N 80°53' E a distance of 4324.55' to the Point of Beginning of this surface site and continuing the following courses;

N 00°01' W a distance of 30.00' to a point; N 89°59' E a distance of 30.00' to a point; S 00°01' E a distance of 30.00' to a point; S 89°59' W a distance of 30.00' to the point of beginning, having an area of **0.02 acre**.

NOTES:

Bearings, distances and coordinates shown herein are based on New Mexico State Plane Coordinate System, NAD 83, East Zone 3001, US Survey Feet, all distances are grid.

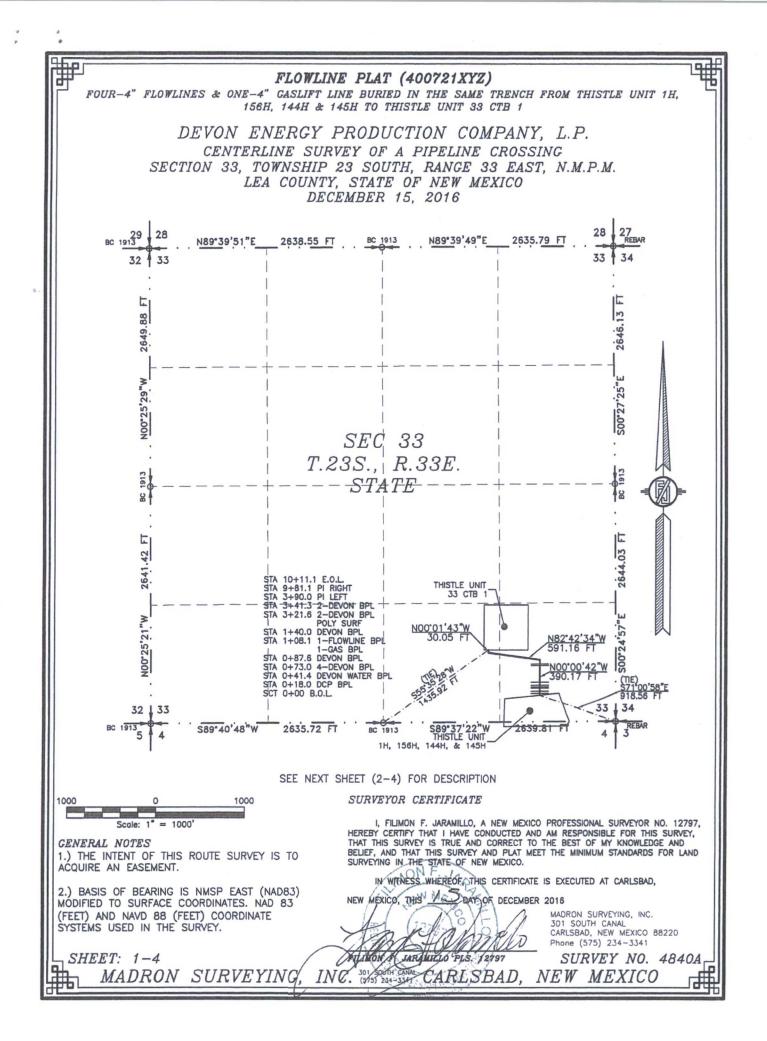
I, B.L. Laman, New Mexico PLS No. 22404, hereby certify this survey to reflect an actual survey made on the ground under my supervision. This survey meets the minimum standards for surveying in New Mexico.

PLS 22404 B.L. Laman

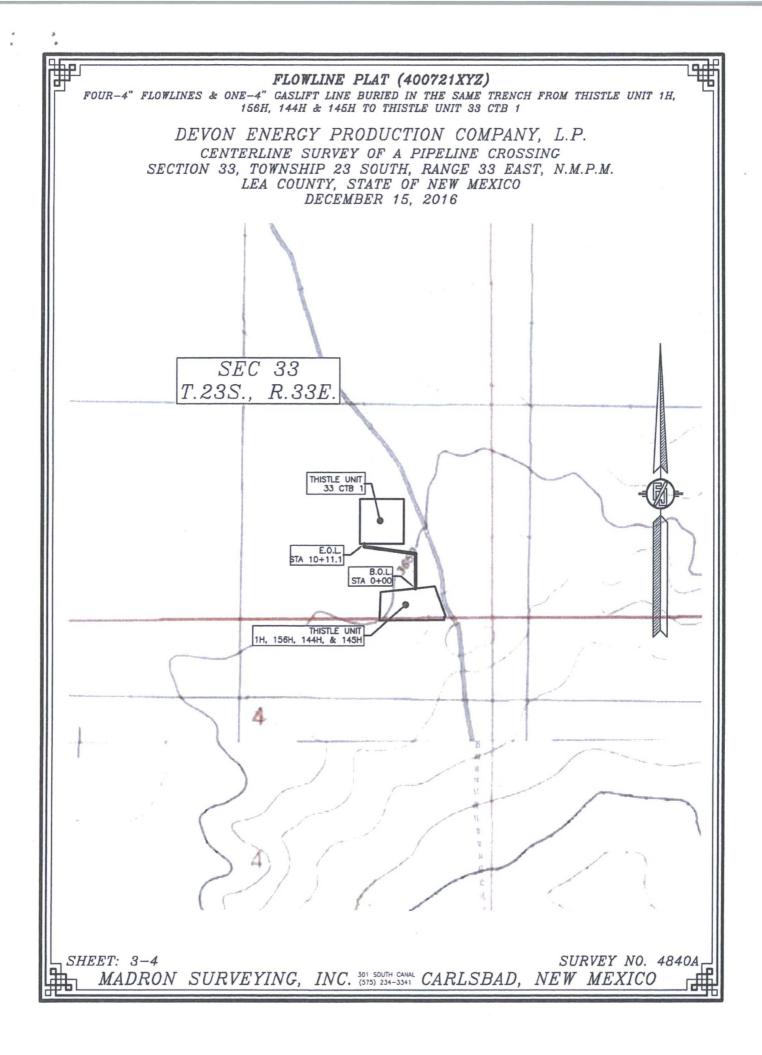
B.L. Laman PLS 22404 Date Signed: 09/30/2016 Horizon Row, LLC 571 State Street, Jasper, TX (409) 202-5111 75951 Employee of Horizon Row, LLC

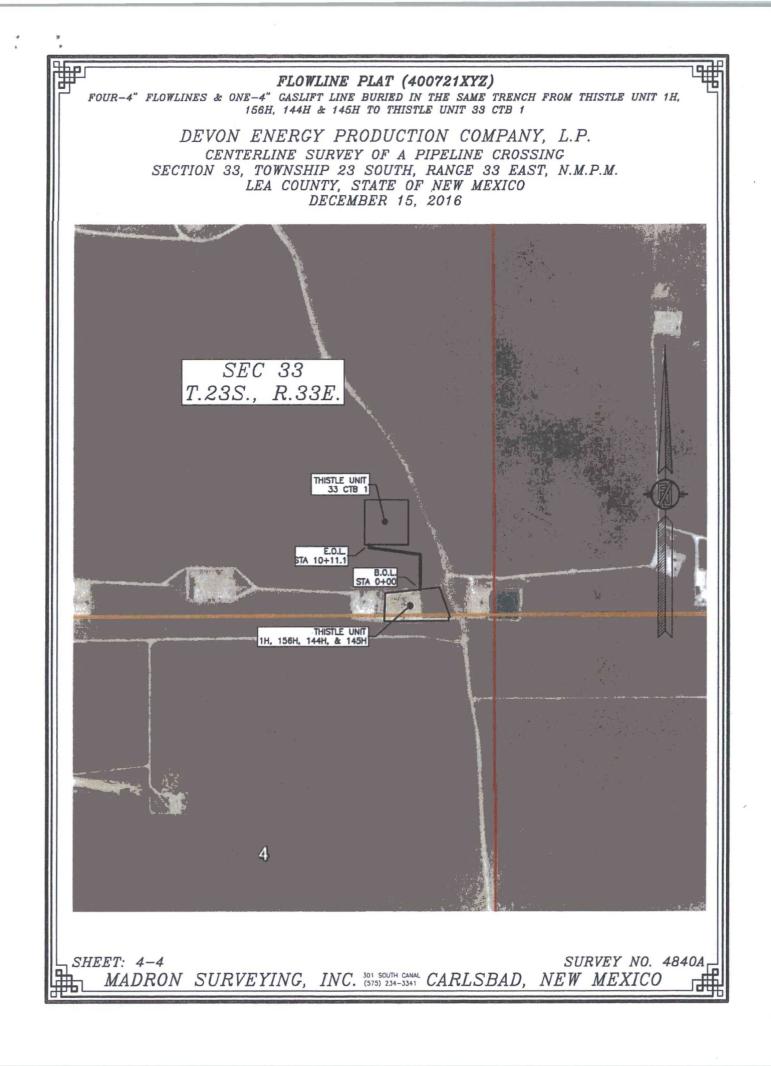


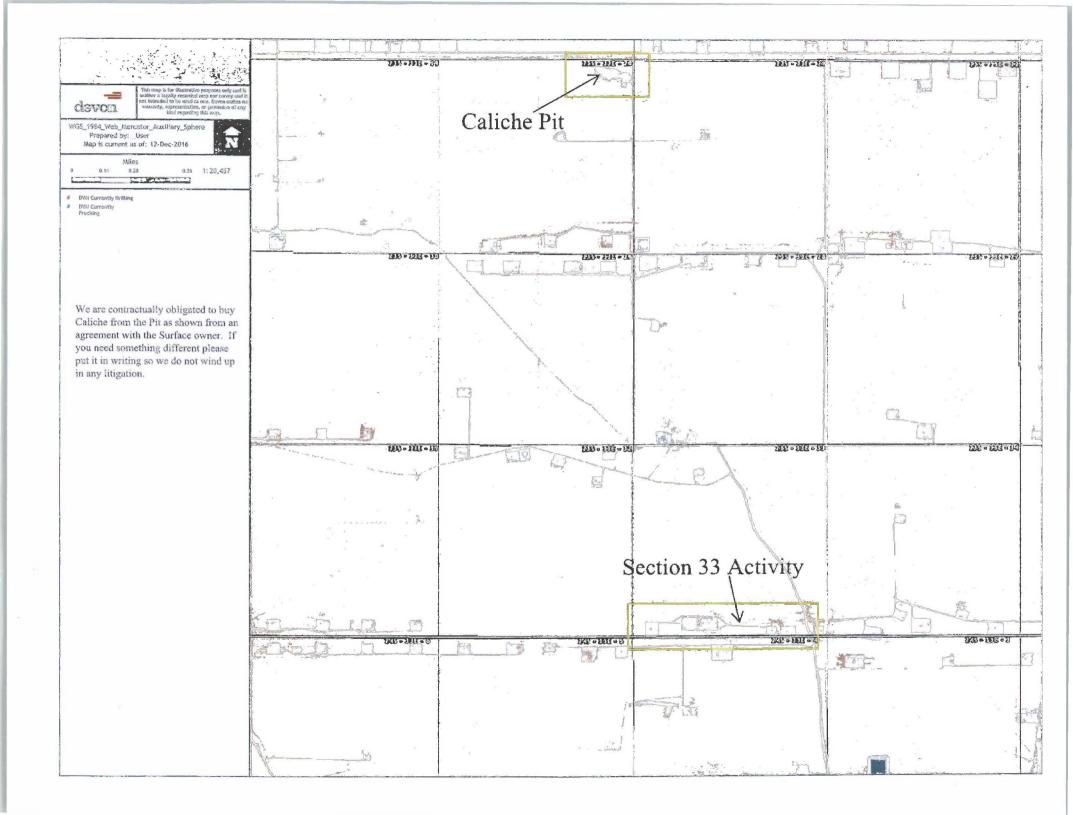
Sheet 2 of 2



FLOWLINE PLAT (400721X72) FOUR-4" PLOWLINES & ONE-4" GASLIPT LINE BURDED IN THE SAME TRENCH FROM THISTLE UNIT 14, 1681, 444 # 1481 TO THISTLE UNIT 32 TO 1 DEVON ENERGY PRODUCTION COMPANY, L.P. CENTERLINE SURVEY OF A PIFELINE CROSSING SECTION 33, TOWNSHIP 23 SOUTH, RANGE 33 EAST, N.M.P.M. LEA COUNTY, STATE OF NEW MEXICO DECEMBER 15, 2016 OF NEW MEXICO DESCREPTION A STRIP OF LAND 30 FEET WOE CROSSING SURVEY: REGINNER AT A POINT WITH THE SEL4 SC/4 OF SAD SECTION 33, TOWNSHIP 23 SOUTH, RANGE 33 EAST, N.M.P.M., LEA COUNTY, STATE OF NEW WERCO AND BEND 15 FEET EACH SDE OF THE FOLLOWING DESCREPC CONTRELMES SURVEY: BEGINNER AT A POINT WITH THE SEL4 SC/4 OF SAD SECTION 33, TOWNSHIP 23 SOUTH, RANGE 33 EAST, N.M.P.M. BEARS STODOSOFE, A DISTANCE OF 30.05 FEET: THE TRANSPIRE CONT THE LINE HEREN DESCREPTION THENCE MOORY & A DISTANCE OF 30.05 FEET: THE TRANSPIRE 23 SOUTH, RANGE 35 EAST, N.M.P.M. BEARS STODOSOFE, A DISTANCE OF 30.05 FEET: THE TRANSPIRE 23 CONTR, RANGE 35 EAST, N.M.P.M. BEARS STODOSOFE, A DISTANCE OF 30.05 FEET: THE TRANSPIRE 23 CONTR, RANGE 35 EAST, N.M.P.M. BEARS STODOSOFE, A DISTANCE OF 30.05 FEET: THE TRANSPIRE 23 CONTR, RANGE 35 EAST, N.M.P.M. BEARS STODOSOFE, STON 33, TOWNSHIP 23 SOUTH, RANGE 35 SOTSOFEDED THENCE MOORTHOR FOR SAD SECTION 33, TOWNSHIP 23 SOUTH, RANGE 35 EAST, N.M.P.M. BEARS ALCOCHE BY FORTES AS FOLLOWS: SAD STEP OF LAND BEARS SOTSOFED 1011.35 FEET OR AN ADLE POINT OF THE LINE HEREN DESCREPTION AND BEING ALCOCHE BY FORTES AS FOLLOWS: SUPERFERENCE THE SCHEMES SOLVED SURVEY IS TO ACOUNT SURVEY TO A SAD SECTION 30, TOWNSHIP 23 SOUTH, RANGE 30 AN REPORTED AN AREFORMED TO MAR SURVEY SUPERFERE<	+					1.05.0-0	
1668, 144H & 145H TO THISTLE UNT 35 CTB 1 DEVION ENERGY PRODUCTION COMPANY, L.P. CENTERLINE SURVEY OF A PIPELINE CROSSING SECTION 33, TOWNSHIP 23 SOUTH, RANCE 33 EAST, N.M.P.M. LEA COUNTY, STATE OF NEW MEXICO DECEMBER 15, 2016 A STRP OF LAND 30 FEET WDE CROSSING TO POWE MEXICO AND BEING 15 FEET EACH SOE OF THE FOLLOWING DESCRIPTION A STRP OF LAND 30 FEET WDE CROSSING STATE OF NEW MEXICO AND BEING 15 FEET EACH SOE OF THE FOLLOWING DESCRIPCIONE CONTROL WAYS: BEGINNING AT A POINT WITHIN THE SEX SEX 54 SEV 4 OF SAD SECTION 33, TOWNSHIP 23 SOUTH, RANCE 33 EAST, N.M.P.M. BEAST STUDIEST, A DISTANCE OF SAD SECTION 33, TOWNSHIP 23 SOUTH, RANCE 33 EAST, N.M.P.M. BEAST STUDIEST, A DISTANCE OF SAD SECTION 33, TOWNSHIP 23 SOUTH, RANCE 33 EAST, N.M.P.M. BEAST STUDIEST, A DISTANCE OF SAD SECTION 33, TOWNSHIP 23 SOUTH, RANCE 33 EAST, N.M.P.M. BEAST STUDIEST, A DISTANCE OF SAD SECTION 33, TOWNSHIP 23 SOUTH, RANCE 33 EAST, N.M.P.M. BEAST STUDIEST, A DISTANCE OF SAD SECTION 33, TOWNSHIP 23 SOUTH, RANCE 35 EAST, N.M.P.M. BEAST STUDIEST, A DISTANCE OF SAD SECTION 33, TOWNSHIP 23 SOUTH, RANCE 35 EAST, N.M.P.M. BEAST STUDIEST, A DISTANCE OF SAD SECTION 33, TOWNSHIP 23 SOUTH, RANCE 35 EAST, N.M.P.M. BEAST STUDIEST, A DISTANCE OF SAD SECTION 33, TOWNSHIP 23 SOUTH, RANCE 35 EAST, N.M.P.M. BEAST STUDIEST, A DISTANCE OF SAD SECTION 33, TOWNSHIP 23 SOUTH, RANCE 35 EAST, N.M.P.M. BEAST STUDIEST, A DISTANCE OF SAD SECTION 33, TOWNSHIP 23 SOUTH, RANCE 35 EAST, N.M.P.M. BEAST STUDIEST, A DISTANCE OF SAD SECTION 33, TOWNSHIP 23 SOUTH, RANCE 35 EAST, N.M.P.M. BEAST STUDIEST, A DISTANCE OF SAD SECTION 33, TOWNSHIP 23 SOUTH, RANCE 35 EAST, N.M.P.M. BEAST STUDIEST, A DISTANCE OF SAD SECTION 33, TOWNSHIP 23 SOUTH, RANCE 35 EAST, N.M.P.M. BEAST STUDIEST, A DISTANCE OF SAD SECTION 33, TOWNSHIP 23 SOUTH, RANCE 35 EAST, N.M.P.M. BEAST SECTION	F	FOUR-4" FLO	WLINES & ONE			ŧ	
CENTERLINE SURVEY OF A PIPELINE CROSSING SECTION 33, TOWNSHIP 23 SOUTH, RANGE 33 EAST, N.M.P.M. LEA COUNTY, STATE OF NEW MEXICO DECCHAPTION A STRIP OF LAND 30 FEET WIDE CROSSING STATE OF NEW MEXICO LAND IN SECTION 33, TOWNSHIP 23 SOUTH, RANGE 33 SAST, N.M.P.M. LEA COUNT, STATE OF NEW MEXICO LAND IN SECTION 33, TOWNSHIP 23 SOUTH, RANGE 33 SAST, N.M.P.M. LEA COUNT, STATE OF NEW MEXICO LAND IN SECTION 33, TOWNSHIP 23 SOUTH, RANGE 33 EAST, N.M.P.M. WHENCE THE SOUTHAST CORNER OF SND SECTION 33, TOWNSHIP 23 SOUTH, RANGE 33 EAST, N.M.P.M. WHENCE THE SOUTHAST CORNER OF SND SECTION 33, TOWNSHIP 23 SOUTH, RANGE 33 EAST, N.M.P.M. BEARS 3710058°E, A DISTANCE OF 918-56 FEET; THENCE MODOLOGY A DISTANCE OF 900-57 FEET TO AN ANGLE POINT OF THE LIME HEREIN DESCRIBED; THENCE MODOLOGY A DISTANCE OF 910-57 FEET TO AN ANGLE POINT OF THE LIME HEREIN DESCRIBED; THENCE MODOLOGY A DISTANCE OF 910-57 FEET TO AN ANGLE POINT OF THE LIME HEREIN DESCRIBED; THENCE MODOLOGY A DISTANCE OF 910-57 FEET TO AN ANGLE POINT OF THE LIME HEREIN DESCRIBED; THENCE MODOLOGY A DISTANCE OF 910-57 FEET TO AN ANGLE POINT OF THE LIME HEREIN DESCRIBED; THENCE MODOLOGY A DISTANCE OF 910-57 FEET TO AN ANGLE POINT OF THE LIME HEREIN DESCRIBED; THENCE MODOLOGY A DISTANCE OF 910-57 FEET TO AN ANGLE POINT OF THE LIME HEREIN DESCRIBED; THENCE MODOLOGY A DISTANCE OF 910-57 FOOS D.0111 ACRES SN/F4 SE/4 160.52 LF. \$1.55 FOOS D.556 ACRES SN/F4 SE/4 160.52 LF. \$1.57 FOOS D.111 ACRES SN/F4 SE/4 160.		10011 + 120					
A STEP OF LAND 30 FEET WIDE CROSSING STATE OF NEW MEXICO LAND IN SECTION 33, TOWINSHIP 23 SOUTH, RANGE 33 EAST, NUMPUM. LEA COUNT, STATE OF NEW MEXICO AND BEING IS FEET EACH SIDE OF THE FOLLOWING DECINING AT A POINT WITH THE EAST CORNER OF SAU SECTION 33, TOWINSHIP 23 SOUTH, RANGE 33 EAST, NUMPUM. MEXICO 47 POINT WITH THE SAU SECTION 33, TOWINSHIP 23 SOUTH, RANGE 33 EAST, NUMPUM. BEARS STOYS'ST, A DESTANCE OF 390.17 FEET TO AN ANOLE POINT OF THE LINE HEREIN DESCRIBED: THENCE NOTOO'ST, A DISTANCE OF 390.17 FEET TO AN ANOLE POINT OF THE LINE HEREIN DESCRIBED: THENCE NOTOO'ST, A DISTANCE OF 390.17 FEET TO AN ANOLE POINT OF THE LINE HEREIN DESCRIBED: THENCE NOTOO'ST, A DISTANCE OF 390.17 FEET TO AN ANOLE POINT OF THE LINE HEREIN DESCRIBED: THENCE NOTOO'ST, A DISTANCE OF 390.17 FEET TO AN ANOLE POINT OF THE LINE HEREIN DESCRIBED: THENCE NOTO'ST, A DISTANCE OF 300.5 FEET THE TERNINUS OF THIS CENTERINE SURVEY, WHENCE THE SOUTH QUARTER CORNER OF SAUD SECTION 33, TOWNSHIP 23 SOUTH, RANGE 33 EAST, N.M.P.M. BEARS SS5'35'28'W, A DISTANCE OF LAND BEING 1011.38 FEET OR 61.30 RODS IN LENGTH, CONTAINING 0.697 ACRES MORE OR LESS SAUD STRIP OF LAND BEING 1011.38 FEET OR 61.30 RODS 0.586 ACRES SW/4 SE/4 160.82 LF. 5.75 RODS 0.586 ACRES SW/4 SE/4 160.82 LF. 9.75 RODS 0.111 ACRES CENERAL NOTES 1.11 ACRES 1.11 ACRES 1.11 ACRES 2.1 DEGINERING TO THING SURVEYS TRUE AND CORNER TO THE BENDONE SURVEY MENDE A		CENTERLINE SURVEY OF A PIPELINE CROSSING SECTION 33, TOWNSHIP 23 SOUTH, RANGE 33 EAST, N.M.P.M. LEA COUNTY, STATE OF NEW MEXICO					
NM.P.M., WHENCE THE SOUTHEAST CORRER OF SAD SECTION 33, TOWNSHIP 23 SOUTH, RANCE 33 EAST, N.M.P.M. BEARS STYTO'S'S'E, A DISTANCE OF 330.17 FEET TO AN ANOLE POINT OF THE LINE HEREIN DESCRIBED; THENCE NOTO'S'E'L, A DISTANCE OF 330.15 FEET TO AN ANOLE POINT OF THE LINE HEREIN DESCRIBED; THENCE NOTO'S'E'L, ADD SECTION 33, TOWNSHIP 23 SOUTH, RANCE 33 EAST, N.M.P.M. BEARS S53'36'28'W, A DISTANCE OF 143.59.2 FEET; SAID STRIP OF LAND BEING 1011.38 FEET OR 61.30 RODS IN LENGTH, CONTAINING 0.697 ACRES MORE OR LESS AND BEING ALLOCATED BY FORTIES AS FOLLOWS: SE/4 SE/4 850.56 L.F. SW/4 SE/4 160.82 L.F. 9.75 RODS 0.516 ACRES SW/4 SE/4 160.82 L.F. 9.75 RODS 0.111 ACRES 1. THLION F. JARWILLO, A NEW MEDICO PROFESSIONAL SURFYOR NO. 1277, THIT THIS SURRY IS THE ANOLE CORRECT TO THE BERNES TO ME NOMESTER LAND SURFY, THIT THIS SURRY IS THE ANOLE CORRECT TO THE SURFY IS TO ACQUIRE AN EASEMENT. 1. THE IND F. THIS ROUTE SURFY IS TO ACQUIRE		A STRIP OF LAND 30 FEET WIDE CROSSING STATE OF NEW MEXICO LAND IN SECTION 33, TOWNSHIP 23 SOUTH, RANGE 33 EAST, N.M.P.M., LEA COUNTY, STATE OF NEW MEXICO AND BEING 15 FEET EACH SIDE OF THE FOLLOWING					
AND BEING ALLOCATED BY FORTIES AS FOLLOWS: SE/4 SE/4 SE/4 850.56 LF. 51.55 RODS 0.586 ACRES SW/4 SE/4 160.82 LF. 9.75 RODS 0.111 ACRES SURVEYOR CERTIFICATE L FLMON F. JARAMILO, A NEW MEXICO PROFESSIONAL SURVEYOR NO. 12797, HERED CERTIFICATE L FLMON F. JARAMILO, A NEW MEXICO PROFESSIONAL SURVEYOR NO. 12797, HERED CERTIFICATE L FLMON F. JARAMILO, A NEW MEXICO PROFESSIONAL SURVEYOR NO. 12797, HERED CERTIFICATE L FLMON F. JARAMILO, A NEW MEXICO PROFESSIONAL SURVEYOR NO. 12797, HERED CERTIFICATE L FLMON F. JARAMILO, A NEW MEXICO PROFESSIONAL SURVEYOR NO. 12797, HERED CERTIFICATE L FLMON F. JARAMILO, A NEW MEXICO PROFESSIONAL SURVEYOR NO. 12797, HERED CERTIFICATE L FLMON F. JARAMILO, A NEW MEXICO PROFESSIONAL SURVEYOR NO. 12797, HERED CERTIFICATE L FLMON F. JARAMILO, A NEW MEXICO PROFESSIONAL SURVEYOR NO. 12797, HERED CERTIFICATE L FLMON F. JARAMILO, A NEW MEXICO PROFESSIONAL SURVEYOR NO. 12797, HERED CERTIFICATE L FLMON F. JARAMILO, A NEW MEXICO PROFESSIONAL SURVEYOR NO. 12797, HERED CERTIFICATE L FLMON F. JARAMILO, A NEW MEXICO PROFESSIONAL SURVEYOR NO. 12797, HERED CERTIFICATE IS SURVEY IS TO ACOUNTE AN REASEMENT. L MARKED THE STATION WITH STAT		N.M.P.M., WHENC BEARS S71'00'5 THENCE N00'00' THENCE N82'42' THENCE N00'01' QUARTER CORNE	E THE SOUTHEAS 8"E, A DISTANCE 42"W A DISTANCE 34"W A DISTANCE 43"W A DISTANCE 43"W A DISTANCE R OF SAID SECTI	ST CORNER OF S/ OF 918.56 FEET; OF 390.17 FEE OF 591.16 FEE OF 30.05 FEET	AID SECTION 33, TOWNSHIP 23 SOUTH, RANGE 33 EAST, N.M.P.M. ; T TO AN ANGLE POINT OF THE LINE HEREIN DESCRIBED; T TO AN ANGLE POINT OF THE LINE HEREIN DESCRIBED; THE TERMINUS OF THIS CENTERLINE SURVEY, WHENCE THE SOUTH		
SW/4 SE/4 160.82 LF. 9.75 RODS 0.111 ACRES SW/4 SE/4 160.82 LF. 9.75 RODS 0.111 ACRES SURVEYOR CERTIFICATE SHEET: 2-4 SURVEYOR SURVEYOR NO. 12787, TABLES SURVEYOR OF THIS SURVEYOR NO. 12787, THE SURVEYOR SURVEYOR SURVEYOR NO. 12787, THE SURVEYOR SURVEYOR SURVEYOR NO. 12787, THE SURVEYOR SURVEYOR SURVEYOR NO. 12787, THE INTENT OF THIS ROUTE SURVEYOR IS TO SURVEYOR SURVEYOR SURVEYOR NO. 12787, THE SURVEYOR SURVEYOR SURVEYOR NO. 12787, THE SURVEYOR SURVEYOR SURVEYOR NO. 12787, THE SURVEYOR SURVEYOR SURVEYOR NO. 12787, THE INTENT OF THIS ROUTE SURVEYOR IS TO SURVEYOR THIS SURVEYOR SURVEYOR NO. 12787, THE INTENT OF THIS ROUTE SURVEYOR NO. 1278, THE INTENT OF THIS ROUTE SURVEYOR NO. 1278, THE							
GENERAL NOTES 1.) THE INTENT OF THIS ROUTE SURVEY IS TO ACQUIRE AN EASEMENT. 2.) BASIS OF BEARING IS NMSP EAST MODIFIED TO SURFACE COORDINATES. IN WITNESS WHEREOF, THIS SURVEY AND THAT THIS SURVEY AND PLAT MEET THE MINIMUM STANDARDS FOR LAND BELIEF, AND THAT THIS SURVEY AND PLAT MEET THE MINIMUM STANDARDS FOR LAND SURVEYING IN THE STATE OF NEW MEXICO. IN WITNESS WHEREOF, THIS CERTIFICATE IS EXECUTED AT CARLSBAD, NEW MEXICO, THIS OF DECEMBER 2018 MADRON SURVEYING, INC. 301 SOUTH CANAL SHEET: 2-4							
GENERAL NOTES 1.) THE INTENT OF THIS ROUTE SURVEY IS TO ACQUIRE AN EASEMENT. 2.) BASIS OF BEARING IS NMSP EAST MODIFIED TO SURFACE COORDINATES. IN WITNESS WHEREOF, THIS SURVEY AND THAT THIS SURVEY AND PLAT MEET THE MINIMUM STANDARDS FOR LAND BELIEF, AND THAT THIS SURVEY AND PLAT MEET THE MINIMUM STANDARDS FOR LAND SURVEYING IN THE STATE OF NEW MEXICO. IN WITNESS WHEREOF, THIS CERTIFICATE IS EXECUTED AT CARLSBAD, NEW MEXICO, THIS OF DECEMBER 2018 MADRON SURVEYING, INC. 301 SOUTH CANAL SHEET: 2-4							
GENERAL NOTES 1.) THE INTENT OF THIS ROUTE SURVEY IS TO ACQUIRE AN EASEMENT. 2.) BASIS OF BEARING IS NMSP EAST MODIFIED TO SURFACE COORDINATES. HERET: 2-4							
	1.) ACQ 2.) MOD	THE INTENT OF DUIRE AN EASEME BASIS OF BEARIN DIFIED TO SURFAC	ENT. NG IS NMSP EAST CE COORDINATES.		HEREBY CERTIFY THAT I HAVE CONDUCTED AND AM RESPONSIBLE FOR THIS SURVEY, THAT THIS SURVEY IS TRUE AND CORRECT TO THE BEST OF MY KNOWLEDGE AND BELIEF, AND THAT THIS SURVEY AND PLAT MEET THE MINIMUM STANDARDS FOR LAND SURVEYING IN THE STATE OF NEW MEXICO. IN WITNESS WHEREOF, THIS CERTIFICATE IS EXECUTED AT CARLSBAD, NEW MEXICO, THIS DAY OF DECEMBER 2016 MADRON SURVEYING, INC. 301 SOUTH CANAL CARLSBAD, NEW MEXICO 88220 Phone (575) 234-3341		
				YING, IN	All X VI The All I	山	







H&P Flex Rig Location Layout 4 Well Pad

