District I 1625 N. French Dr . Hobbs NM 88240 Phone (575) 393-6161 Fax (575) 393-0720 District II 811 S First St., Artesia, NM 88210 Phone (575) 748-1283 Fax (575) 748-9720 District III 1000 Rio Brazos Road, Aztec, NM 87410 Phone: (505) 334-6178 Fax: (505) 334-6170 District IV 1220 S St. Francis Dr. Sante Fe, NM 87505 Phone (505) 476-3460 Fax: (505) 476-3460

State of New Mexico
Energy, Minerals & Natural Resources

Department
OIL CONSERVATION DIVISION
1220 South St. Francis Discources

AMENDED REPORT

991

WEST

LEA

WELL LOCATION AND ACREAGE DEDICATION PLAT

¹ API Number	ber ² Pool Code			³ Pool Name			
30-025- 43	647	98094		Wc-025 G-09 S253336D; Upper Wo	1fcamp		
Property Code			5Pi	roperty Name	⁶ Well Number		
317458		#703H					
OGRID No.			8O	perator Name	⁹ Elevation		
7377	EOG RESOURCES, INC.				3318'		
			100	for I anding	***************************************		

Surface Location

UL or lot no.	Section 2	Township 26-S	33-E	Lot ldn	Feet from the 2102'	North/South line SOUTH	Feet from the 481'	East/West line WEST	LEA
UL or lot no. Section Township Range Lot Idn Feet from the North/South line Feet from the East/West line County									

SOUTH

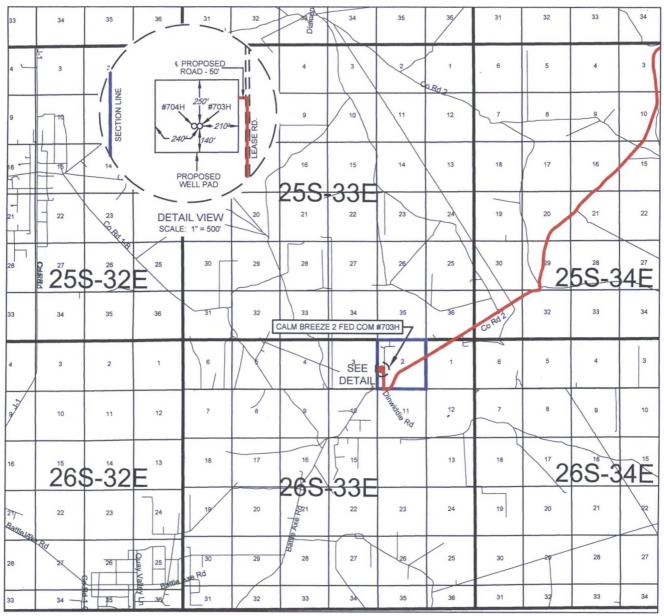
Dedicated Acres Consolidation Code Order No. 240.00

No allowable will be assigned to this completion until all interests have been consolidated or a non-standard unit has been approved by the division. X=742273 70 X=743595 02

230

Y=390928.58 Y=390937.6 MAINE ¹⁷OPERATOR CERTIFICATION 330 UPPER MOST PER NEW MEXICO EAST hereby certify that the information contained herein is true and comple NAD 1927 the best of my knowledge and belief, and that this organization either X=743267 ns a working interest or unleased mineral interest in the land includi AZ = 67.49 Y=390605 550 3 sed bottom hale location or has a right to drill this well at this LAT.: N 32.0714560 pursuant to a contract with an owner of such a mineral or LONG.: W 103.5479873 rking interest, or to a voluntary pooling agreement or a compulsors NAD 1983 order heretofore entered by the division X=784454 Y=390662 LAT.: N 32.0715810 LONG.: W 103.5484554 X=742293.26 8/24/16 Y=388289.95 SURFACE LOCATION 3 2 1 NEW MEXICO EAST NAD 1927 Stan Wagner 10 X=742759 11 12 Y=390395 LAT.: N 32.0708869 LONG: W 103.5496334 NAD 1983 E-mail Address LOWER MOST PERF X=783946 NEW MEXICO EAST Y=390452 NAD 1927 LAT.: N 32.0710119 X=743321 AZ = 179.58°, 7258.4 ¹⁸SURVEYOR CERTIFICATION LONG.: W 103.5501015 Y=383347 I hereby certify that the well location shown on this LAT. N 32.0515035 plat was plotted from field notes of actual surveys LONG. W 103.5479853 NAD 1983 made by me or under my supervision, and that the X=784508 same is true to the best of my belief. Y=383404 LAT. N 32.0516286 LONG.: W 103.5484521 or Papton Marie Jay BOTTOM HOLE LOCATION NEW MEXICO EAST NAD 1927 X=743322 18329 Y=383247 LAT N 32 0512286 LONG.: W 103.5479852 NAD 1983 AZ = 179.58° X=784509 Y=383304 330' x X=742331.94 LAT. N 32.0513537 > 330' X=743653.32 Y=383019.25 LONG.: W 103.5484520 Y=383010.87 ISURVEYLEGG_MIDLANDICALM_BREEZE_2_FED_COM/FINAL_PRODUCTS/LO_CALMBREEZE2FEDCOM_703H_REV1 DWG 10/24/2016 8 45 46 AM tstew

EXHIBIT 2 VICINITY MAP




eog resources, inc.

LEASE NAME & WELL NO.:			CALM BREEZE 2 FED COM #703H					
SECTION2_ COUNTY						N.M.P.M.		
DESCRIPTION _			2102' F	SL & 481	'FWL			
DISTANCE & DIRI	ECTION							

FROM INT, OF NM-18 N & NM-128, GO WEST ON NM-128 W ±14,1 MILES. THENCE SOUTHWEST (LEFT) ON BATTLE AXE RD. ±13.2 MILES, THENCE WEST (RIGHT) ON BATTLE AXE RD./ J-2 ±0.1 MILES, THENCE NORTH (RIGHT) ON LEASE RD. ±0.5 MILES, THENCE WEST (LEFT) ON A PROPOSED RD. ±50 FEET TO A POINT ±258 FEET NORTHEAST OF THE LOCATION.

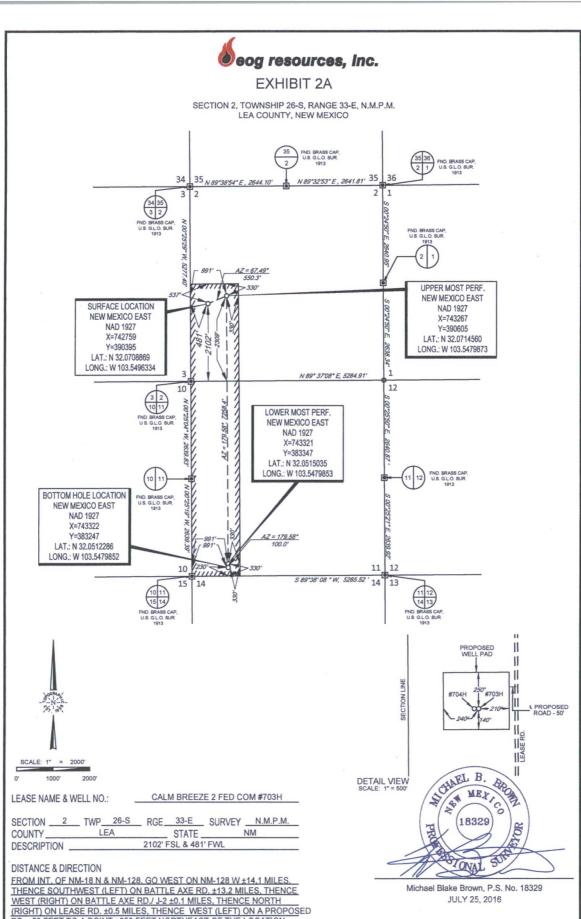
THIS EASEMENT/SERVITUDE LOCATION SHOWN HEREON HAS BEEN SURVEYED ON THE GROUND UNDER MY SUPERVISION AND PREPARED ACCORDING TO THE EVIDENCE FOUND AT THE TIME OF SURVEY, AND DATA PROVIDED BY EOG RESOURCES, INC. THIS CERTIFICATION IS MADE AND LIMITED TO THOSE PERSONS OR ENTITIES SHOWN ON THE FACE OF THIS PLAT AND IS NON-TRANSFERABLE. THIS SURVEY IS CERTIFIED FOR THIS TRANSACTION ONLY.

ALL BEARINGS, DISTANCES, AND COORDINATE VALUES CONTAINED HEREON ARE GRID BASED UPON THE NEW MEXICO STATE PLANE COORDINATE SYSTEM, EAST ZONE OF THE NORTH AMERICAN DATUM 1927, U.S. SURVEY





1400 EVERMAN PARKWAY, Ste. 187 • FT. WORTH, TEXAS 76140 TELEPHONE: (817) 744-7512 • FAX (817) 744-7548 2903 NORTH BIG SPRING • MIDLAND, TEXAS 79705 TELEPHONE: (432) 682-1653 OR (800) 767-1653 • FAX (432) 682-1743 WWW.TOPOGRAPHIC.COM



RD. ±50 FEET TO A POINT ±258 FEET NORTHEAST OF THE LOCATION.

ALL BEARINGS, DISTANCES, AND COORDINATE VALUES CONTAINED HEREON ARE GRID BASED UPON THE NEW MEXICO STATE PLANE COORDINATE SYSTEM, EAST ZONE OF THE NORTH AMERICAN DATUM 1927, U.S. SURVEY FEET

THIS EASEMENT/SERVITUDE LOCATION SHOWN HEREON HAS BEEN SURVEYED ON THE GROUND UNDER MY SUPERVISION AND PREPARED ACCORDING TO THE EVIDENCE FOUND AT THE TIME OF SURVEY, AND DATA PROVIDED BY EGO RESOURCES, INC. THIS CERTIFICATION IS MADE AND LIMITED TO THOSE PERSONS OR ENTITIES SHOWN ON THE FACE OF THIS PLAT AND IS NON-TRANSFERABLE. THIS SURVEY IS CERTIFIED FOR THIS TRANSACTION ONLY.

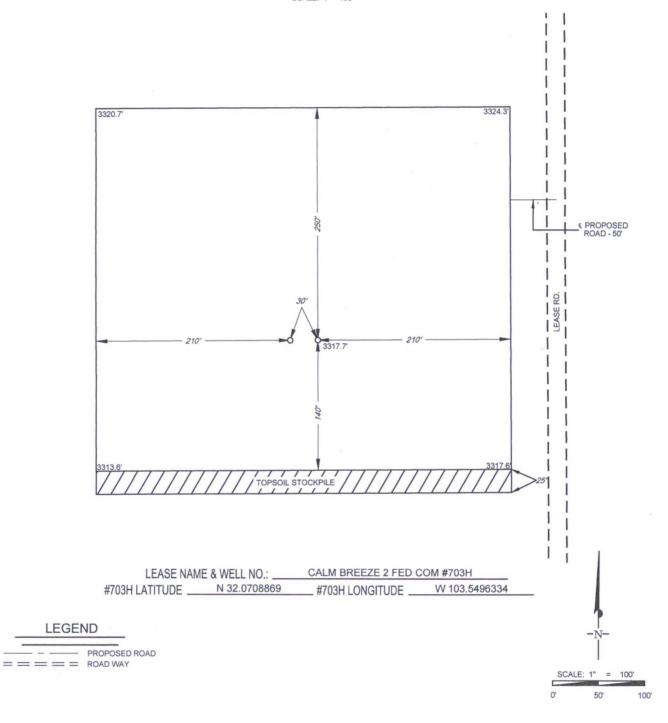


1400 EVERMAN PARKWAY, Ste. 197 • FT. WORTH, TEXAS 76140 TELEPHONE: (817) 744-7512 • FAX. (817) 744-7543 2003 NORTH Big SPRING • MIDLAND, TEXAS 79705 TELEPHONE: (432) 682-1653 OR (600) 767-1653 • FAX. (432) 682-1743 WWW.TOPOGRAPHIC. COM



SECTION 2, TOWNSHIP 26-S, RANGE 33-E, N.M.P.M. LEA COUNTY, NEW MEXICO

DETAIL VIEW SCALE: 1" = 100'



ALL BEARINGS, DISTANCES, AND COORDINATE VALUES CONTAINED HEREON ARE GRID BASED UPON THE NEW MEXICO STATE PLANE COORDINATE SYSTEM, EAST ZONE OF THE NORTH AMERICAN DATUM 1927, U.S. SURVEY FEET

THIS PROPOSED PAD SITE LOCATION SHOWN HEREON HAS BEEN SURVEYED ON THE GROUND UNDER MY SUPERVISION AND PREPARED ACCORDING TO THE EVIDENCE FOUND AT THE TIME OF SURVEY, AND DATA PROVIDED BY EGG RESOURCES, INC. THIS CERTIFICATION IS MADE AND LIMITED TO THOSE PERSONS OR ENTITIES SHOWN ON THE FACE OF THIS PLAT AND IS NON-TRANSFERABLE. THIS SURVEY IS CERTIFIED FOR THIS TRANSACTION ONLY.



1400 EVERMAN PARKWAY, Ste. 197 • FT. WORTH, TEXAS 76140

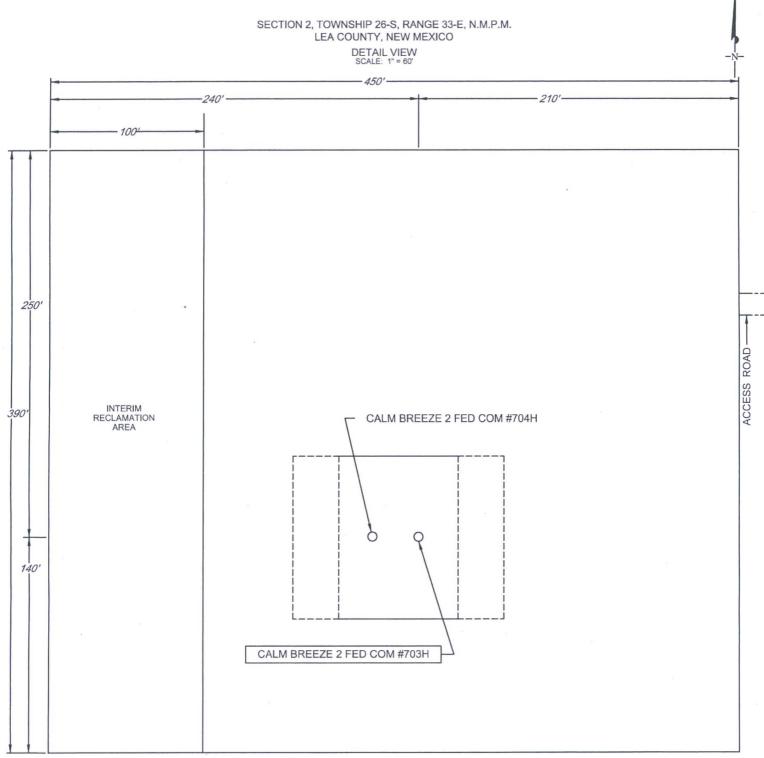
TELEPHONE: (817) 744-7512 • FAX (817) 744-7548

2903 NORTH BIG SPRING • MIDLAND, TEXAS 79705

TELEPHONE: (432) 682-1653 OR (800) 767-1653 • FAX (432) 682-1743

WWW.TOPOGRAPHIC.COM

EXHIBIT 2C RECLAMATION AND FACILITY DIAGRAM - PRODUCTION FACILITIES DIAGRAM

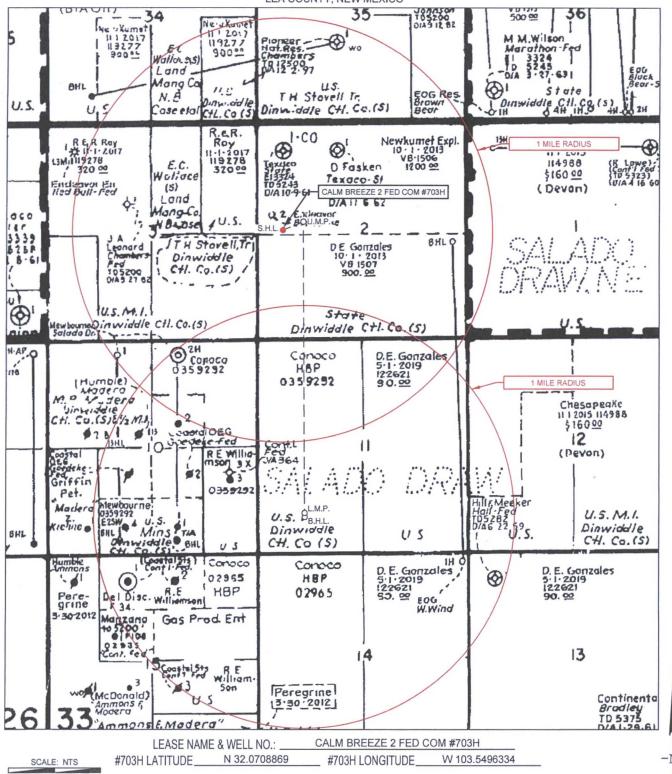


TOPSOIL STORAGE

EXHIBIT 3

eog resources, inc.

SECTION 2, TOWNSHIP 26-S, RANGE 33-E, N.M.P.M. LEA COUNTY, NEW MEXICO



ALL BEARINGS, DISTANCES, AND COORDINATE VALUES CONTAINED HEREON ARE GRID BASED UPON THE NEW MEXICO STATE PLANE COORDINATE SYSTEM, EAST ZONE OF THE NORTH AMERICAN DATUM 1927, U.S. SURVEY FEET

THIS EASEMENT/SERVITUDE LOCATION SHOWN HEREON HAS BEEN SURVEYED ON THE GROUND UNDER MY SUPERVISION AND PREPARED ACCORDING TO THE EVIDENCE FOUND AT THE TIME OF SURVEY, AND DATA PROVIDED BY EOG RESOURCES, INC. THIS CERTIFICATION IS MADE AND LIMITED TO THOSE PERSONS OR ENTITIES SHOWN ON THE FACE OF THIS PLAT AND IS NON-TRANSFERABLE. THIS SURVEY IS CERTIFIED FOR THIS TRANSACTION ONLY.



1400 EVERMAN PARKWAY, Ste. 197 • FT. WORTH, TEXAS 76140

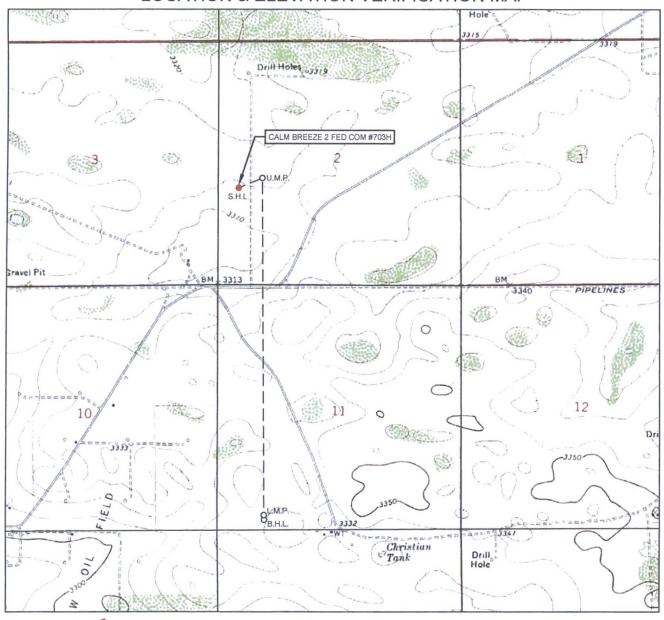
TELEPHONE: (817) 744-7512 • FAX (817) 744-7548

2903 NORTH BIG SPRING • MIDLAND, TEXAS 79705

TELEPHONE: (432) 682-1653 OR (800) 767-1653 • FAX (432) 682-1743

WWW.TOPOGRAPHIC.COM

LOCATION & ELEVATION VERIFICATION MAP



eog resources, inc.

LEASE NAME & WELL NO .:


CALM BREEZE 2 FED COM #703H

 SECTION
 2
 TWP
 26-S
 RGE
 33-E
 SURVEY
 N.M.P.M.

 COUNTY
 LEA
 STATE
 NM
 ELEVATION
 3318'

 DESCRIPTION
 2102' FSL & 481' FWL

LATITUDE N 32.0708869 LONGITUDE W 103.5496334



THIS EASEMENT/SERVITUDE LOCATION SHOWN HEREON HAS BEEN SURVEYED ON THE GROUND UNDER MY SUPERVISION AND PREPARED ACCORDING TO THE EVIDENCE FOUND ATTHE TIME OF SURVEY, AND DATA PROVIDED BY EGG RESOURCES, INC. THIS CERTIFICATION IS MADE AND LIMITED TO THOSE PRESONS OR ENTITIES SHOWN ON THE FACE OF THIS PLAT AND IS NON-TRANSFERABLE. THIS SURVEY IS CERTIFIED FOR THIS TRANSACTION ONLY.

ALL BEARINGS, DISTANCES, AND COORDINATE VALUES CONTAINED HEREON ARE GRID BASED UPON THE NEW MEXICO STATE PLANE COORDINATE SYSTEM, EAST ZONE OF THE NORTH AMERICAN DATUM 1927, U.S. SURVEY FEET.



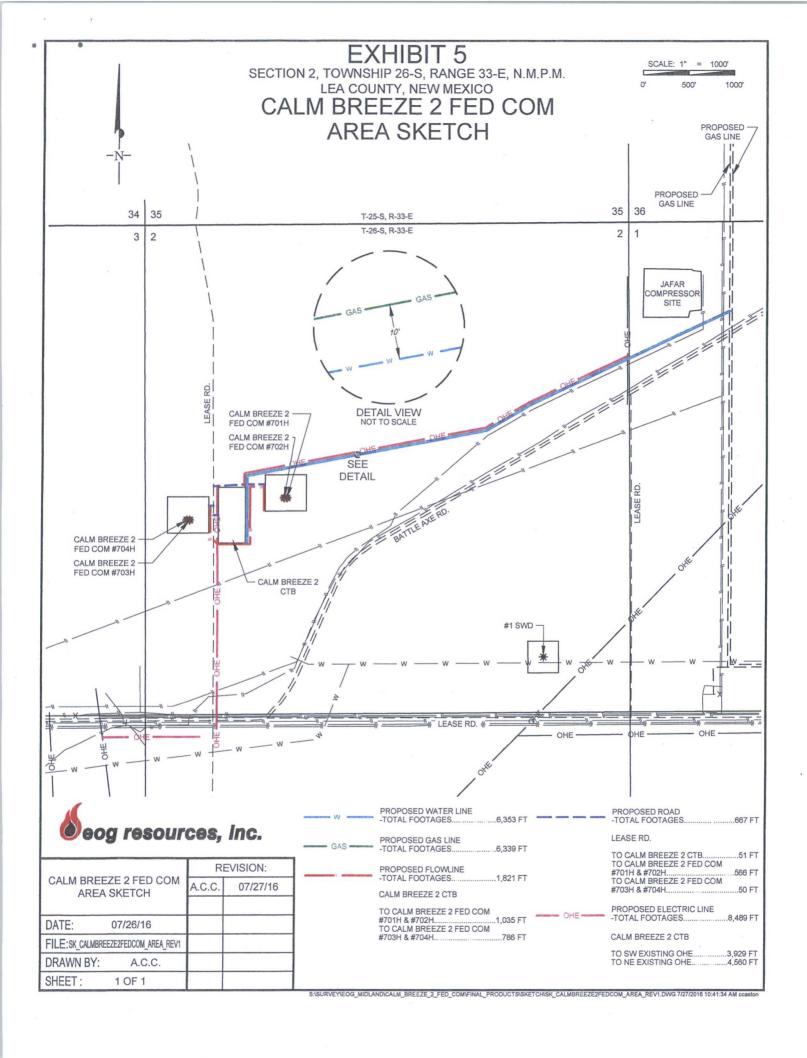
1400 EVERMAN PARKWAY, Ste. 197 • FT. WORTH, TEXAS 76140

TELEPHONE: (817) 744-7512 • FAX (817) 744-7548

2903 NORTH BIG SPRING • MIDLAND, TEXAS 79705

TELEPHONE: (432) 682-1653 OR (800) 767-1653 • FAX (432) 682-1743

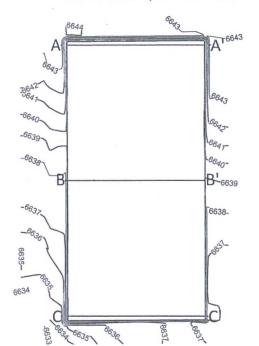
WWW.TOPOGRAPHIC.COM



SCALE: 1" = 200' 0' 100' 200'

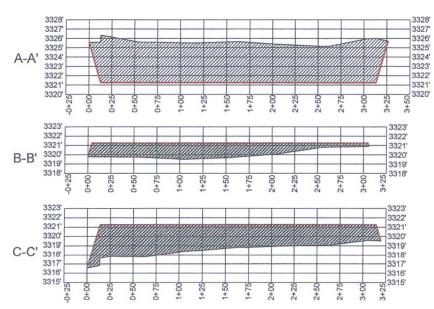
EXHIBIT 6

SECTION 2, TOWNSHIP 26-S, RANGE 33-E, N.M.P.M. LEA COUNTY, NEW MEXICO



Top of pad elevation: 3321.2690 Cut Slope: 33.33% 3.00:1 18.43° Fill Slope: 33.33% 3.00:1 18.43° Balance Tolerance (C.Y.): 0.00 Cut Swell Factor: 1.00 Fill Shrink Factor: 1.00

Pad Earthwork Volumes Cut: 208,975.3 C.F., 7,739.82 C.Y. Fill: 208,975.3 C.F., 7,739.82 C.Y. Balance Export: 0.0 C.F., 0.00 C.Y. Area: 195419.8 Sq.Ft., 4.486 Acres



Horizontal Scale = 1:100 Vertical Scale = 1:5



eoa resources. Inc.

1400 EVERMAN PARKWAY, Ste. 197 • FT. WORTH, TEXAS 76140 TELEPHONE: (817) 744-7512 • FAX (817) 744-7548 TEXAS FIRM REGISTRATION NO. 10042504 WWW.TOPOGRAPHIC.COM

Michael Blake Brown, P.S. No. 18329 JULY 26, 2016

		AND DESCRIPTION OF THE PERSON NAMED IN COLUMN TWO IS NOT THE PERSON NAMED IN COLUMN TWO IS NAMED IN COLUM		
	REVISION:			
CALM BREEZE 2 FED COM CTB SITE PRO	INT	DATE		
O I D O I I I I I I	×			
DATE: 07/26/16				
FILE: CD_CALMBREEZE2FEDCOM_CTB_SITE_PRO				
DRAWN BY: MML				
SHEET: 1 OF 1				

NOTES:

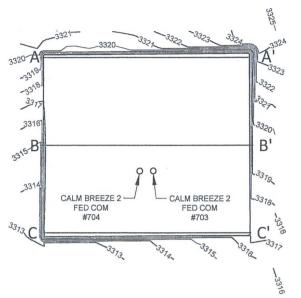
ORIGINAL DOCUMENT SIZE: 8.5" X 11"

ALL BEARINGS, DISTANCES, AND COORDINATE VALUES CONTAINED HEREIN ARE GRID BASED UPON THE NEW MEXICO STATE PLANE
COORDINATE SYSTEM, EAST ZONE, U.S. SURVEY FEET, NORTH AMERICAN DATUM 1927.
CERTIFICATION IS MADE ONLY TO THE LOCATION OF THIS EASEMENT, IN RELATION TO THE EVIDENCE FOUND DURING A FIELD SURVEY,
MADE ON THE GROUND, UNDER MY SUPERVISION, AND USING DOCUMENTATION PROVIDED BY EOG RESOURCES, INC. ONLY
UTILITIES/EASEMENTS THAT WERE VISIBLE ON THE DATE OF THIS SURVEY, WITHIN/ADJOINING THIS EASEMENT, HAVE BEEN LOCATED AS
SHOWN HEREON OF WHICH I HAVE KNOWLEDGE. THIS CERTIFICATION IS LIMITED TO THOSE PERSONS OR ENTITIES SHOWN ON THE
FACE OF THIS PLAT AND IS NON-TRANSFERABLE, AND MADE FOR THIS TRANSACTION ONLY.

EXHIBIT 6


SCALE: 1" = 200' 200 100


SECTION 2, TOWNSHIP 26-S, RANGE 33-E, N.M.P.M. LEA COUNTY, NEW MEXICO



Top of pad elevation: 3317.1609 Cut Slope: 33.33% 3.00:1 18.43° Fill Slope: 33.33% 3.00:1 18.43° Balance Tolerance (C.Y.): 0.00 Cut Swell Factor: 1.00 Fill Shrink Factor: 1.00

Pad Earthwork Volumes Cut: 176,024.8 C.F., 6,519.44 C.Y. Fill: 176,024.8 C.F., 6,519.44 C.Y. Balance Export: 0.0 C.F., 0.00 C.Y. Area: 191249.6 Sq.Ft., 4.390 Acres





Horizontal Scale = 1:100 Vertical Scale = 1:5

3317

3316



eog resources, inc.

1400 EVERMAN PARKWAY, Ste. 197 • FT. WORTH, TEXAS 76140 TELEPHONE: (817) 744-7512 FAX (817) 744-7548 TEXAS FIRM REGISTRATION NO. 10042504 WWW.TOPOGRAPHIC.COM

Michael Blake Brown, P.S. No. 18329 JULY 26, 2016

3317

3316

		THE RESERVE THE PERSON NAMED IN COLUMN TWO IS NOT THE PERSON NAMED IN COLUMN TWO IS NAMED IN COLUMN TWO I	
	REVISION:		
CALM BREEZE 2 FED COM 703H-704H SITE PRO	INT	DATE	
700117011101121110			
DATE: 07/26/16	2		
FILE; CD_CALMBREEZE2FEDCOM_703H-704H_SITE_PRO			
DRAWN BY: MML			
SHEET: 1 OF 1			

NOTES: ORIGINAL DOCUMENT SIZE: 8.5" X 11"

ALL BEARINGS, DISTANCES, AND COORDINATE VALUES CONTAINED HEREIN ARE GRID BASED UPON THE NEW MEXICO STATE PLANE

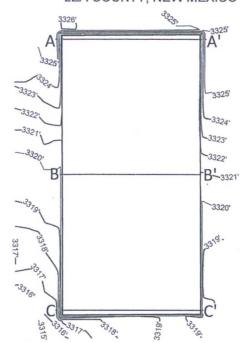
ALL BEARINGS, DISTANCES, AND COORDINATE VALUES CONTAINED HEREIN ARE GRID BASED UPON THE NEW MEXICO STATE PLANE COORDINATE SYSTEM, EAST ZONE, U.S. SURVEY FEET, NORTH AMERICAN DATUM 1927.
CERTIFICATION IS MADE ONLY TO THE LOCATION OF THIS EASEMENT, IN RELATION TO THE EVIDENCE FOUND DURING A FIELD SURVEY, MADE ON THE GROUND, UNDER MY SUPERVISION, AND USING DOCUMENTATION PROVIDED BY EOG RESOURCES, INC. ONLY UTILITIES/EASEMENTS THAT WERE VISIBLE ON THE DATE OF THIS SURVEY, WITHINADJOINING THIS EASEMENT, HAVE BEEN LOCATED AS SHOWN HEREON OF WHICH I HAVE KNOWLEDGE. THIS CERTIFICATION IS LIMITED TO THOSE PERSONS OR ENTITIES SHOWN ON THE FACE OF THIS PLAT AND IS NON-TRANSFERABLE, AND MADE FOR THIS TRANSACTION ONLY.

S:ISURYEYIEOG_MIDLANDICALM_BREEZE_2_FED_COMIFINAL_PRODUCTSICD_CALMBREEZE2FEDCOM_703H-704H_SITE_PRO.DWG 7/26/2016 8:03:58 AM

EXHIBIT 6

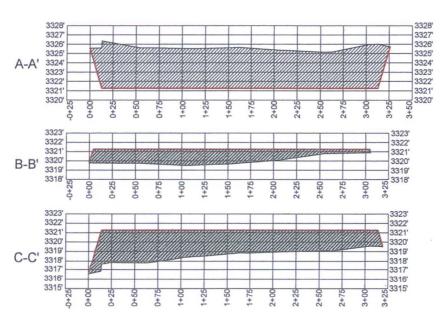
SCALE: 1" = 200' O' 100 200

SECTION 2, TOWNSHIP 26-S, RANGE 33-E, N.M.P.M. LEA COUNTY, NEW MEXICO



Top of pad elevation: 3321.2690 Cut Slope: 33.33% 3.00:1 18.43° Fill Slope: 33.33% 3.00:1 18.43° Balance Tolerance (C.Y.): 0.00 Cut Swell Factor: 1.00 Fill Shrink Factor: 1.00

Pad Earthwork Volumes Cut: 208,975.3 C.F., 7,739.82 C.Y. Fill: 208,975.3 C.F., 7,739.82 C.Y. Balance Export: 0.0 C.F., 0.00 C.Y. Area: 195419.8 Sq.Ft., 4.486 Acres



Horizontal Scale = 1:100 Vertical Scale = 1:5



eog resources. Inc.

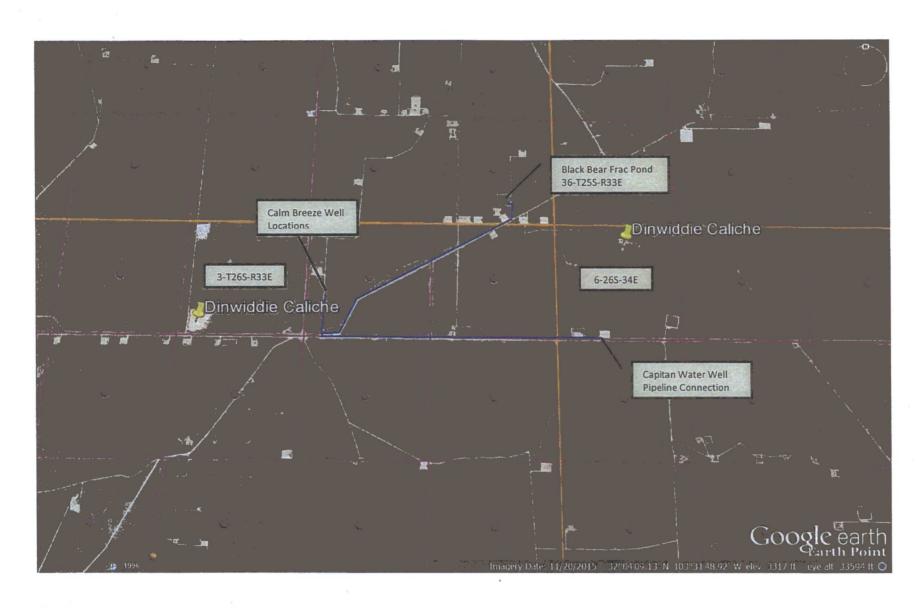
1400 EVERMAN PARKWAY, Ste. 197 • FT. WORTH, TEXAS 76140 TELEPHONE: (817) 744-7512 • FAX (817) 744-7548 TEXAS FIRM REGISTRATION NO. 10042504 WWW.TOPOGRAPHIC.COM

Michael Blake Brown, P.S. No. 18329 JULY 26, 2016

	REVISION:		
CALM BREEZE 2 FED COM CTB SITE PRO	INT	DATE	7
OIDOILLING			7
DATE: 07/26/16			
FILE:CD_CALMBREEZE2FEDCOM_CTB_SITE_PRO			
DRAWN BY: MML			
SHEET: 1 OF 1			

NOTES: 1.

OTES:
ORIGINAL DOCUMENT SIZE: 8.5" X 11"
ALL BEARINGS, DISTANCES, AND COORDINATE VALUES CONTAINED HEREIN ARE GRID BASED UPON THE NEW MEXICO STATE PLANE
COORDINATE SYSTEM, EAST ZONE, U.S. SURVEY FEET, NORTH AMERICAN DATUM 1927.
CERTIFICATION IS MADE ONLY TO THE LOCATION OF THIS EASEMENT, IN RELATION TO THE EVIDENCE FOUND DURING A FIELD SURVEY,
MADE ON THE GROUND, UNDER MY SUPERVISION, AND USING DOCUMENTATION PROVIDED BY EGG RESOURCES, INC. ONLY
UTILITIES/EASEMENTS THAT WERE VISIBLE ON THE DATE OF THIS SURVEY, WITHIN/ADJOINING THIS EASEMENT, HAVE BEEN LOCATED AS
SHOWN HEREON OF WHICH I HAVE KNOWLEDGE. THIS CERTIFICATION IS LIMITED TO THOSE PERSONS OR ENTITIES SHOWN ON THE
FACE OF THIS PLAT AND IS NON-TRANSFERABLE, AND MADE FOR THIS TRANSACTION ONLY.



Calm Breeze Caliche & Water Source Map Sec 2, T26S, R33E Lea County, NM