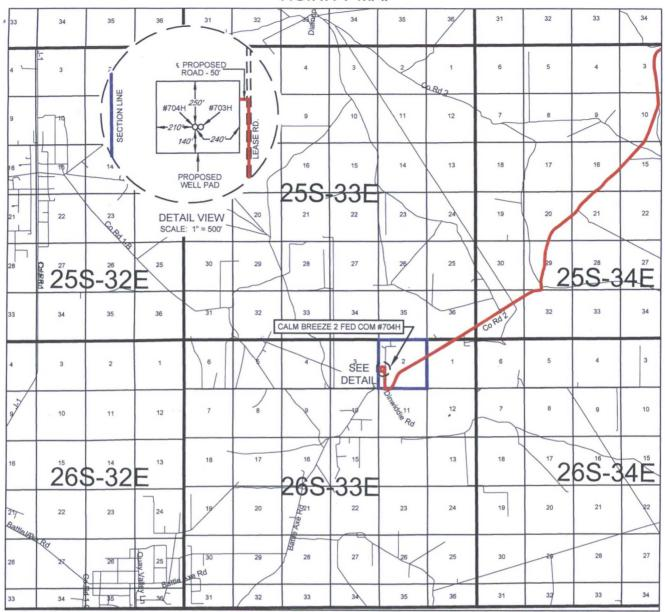
EXHIBIT 2 VICINITY MAP





LEASE NAME & WELL NO.:		CALM BREEZE 2 FED COM #704H				
SECTION2_ COUNTY				SURVEY		
DESCRIPTION			SL & 451			

DISTANCE & DIRECTION

FROM INT, OF NM-18 N & NM-128, GO WEST ON NM-128 W ±14.1 MILES. THENCE SOUTHWEST (LEFT) ON BATTLE AXE RD. ±13.2 MILES, THENCE WEST (RIGHT) ON BATTLE AXE RD./ J-2 ±0.1 MILES, THENCE NORTH (RIGHT) ON LEASE RD. ±0.5 MILES, THENCE WEST (LEFT) ON A PROPOSED RD. ±50 FEET TO A POINT ±283 FEET NORTHEAST OF THE LOCATION.

THIS EASEMENT/SERVITUDE LOCATION SHOWN HEREON HAS BEEN SURVEYED ON THE GROUND UNDER MY SUPERVISION AND PREPARED ACCORDING TO THE EVIDENCE FOUND AT THE TIME OF SURVEY, AND DATA PROVIDED BY EGG RESOURCES, INC. THIS CERTIFICATION IS MADE AND LIMITED TO THOSE PERSONS OR ENTITIES SHOWN ON THE FACE OF THIS PLAT AND IS NON-TRANSFERABLE. THIS SURVEY IS CERTIFIED FOR THIS TRANSACTION ONLY.

ALL BEARINGS, DISTANCES, AND COORDINATE VALUES CONTAINED HEREON ARE GRID BASED UPON THE NEW MEXICO STATE PLANE COORDINATE SYSTEM, EAST ZONE OF THE NORTH AMERICAN DATUM 1927, U.S. SURVEY FEET.



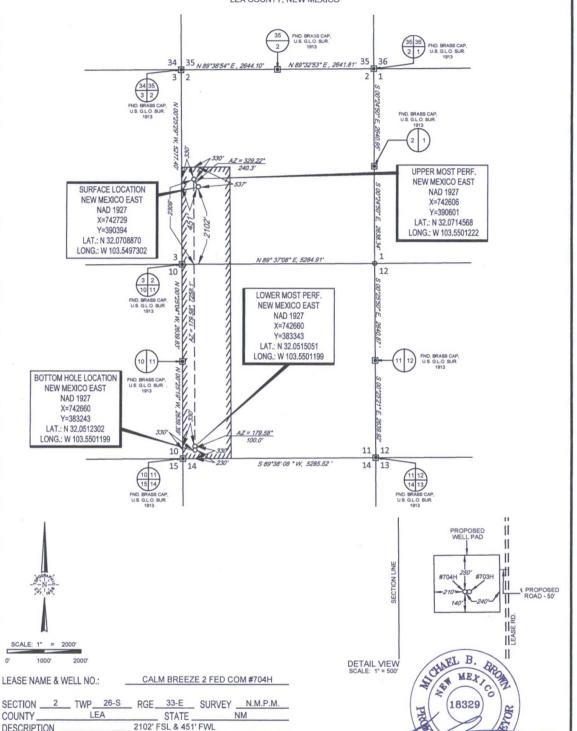


1400 EVERMAN PARKWAY, Ste. 197 • FT. WORTH, TEXAS 76140
TELEPHONE: (817) 744-7512 • FAX (817) 744-7548
2903 NORTH BIG SPRING • MIDLAND, TEXAS 78705
TELEPHONE: (432) 682-1653 OR (800) 767-1653 • FAX (432) 682-1743
WWW.TOPOGRAPHIC.COM



EXHIBIT 2A

SECTION 2, TOWNSHIP 26-S, RANGE 33-E, N.M.P.M. LEA COUNTY, NEW MEXICO



DISTANCE & DIRECTION

DESCRIPTION

EROM INT. OF NM-18 N & NM-128. GO WEST ON NM-128 W ±14.1 MILES.

THENCE SOUTHWEST (LEFT) ON BATTLE AXE RD, ±13.2 MILES, THENCE
WEST (RIGHT) ON BATTLE AXE RD./ J-2 ±0.1 MILES, THENCE NORTH (RIGHT) ON LEASE RD. ±0.5 MILES, THENCE WEST (LEFT) ON A PROPOSED RD. ±50 FEET TO A POINT ±283 FEET NORTHEAST OF THE LOCATION.

ALL BEARINGS, DISTANCES, AND COORDINATE VALUES CONTAINED HEREON ARE GRID BASED UPON THE NEW MEXICO STATE PLANE COORDINATE SYSTEM, EAST ZONE OF THE NORTH AMERICAN DATUM 1927, U.S. SURVEY FEET

THIS EASEMENT/SERVITUDE LOCATION SHOWN HEREON HAS BEEN SURVEYED ON THE GROUND UNDER MY SUPERVISION AND PREPARED ACCORDING TO THE EVIDENCE FOUND AT THE TIME OF SURVEY, AND DATA PROVIDED BY EGO RESOURCES, INC. THIS CERTIFICATION IS MADE AND LIMITED TO THOSE PERSONS OR ENTITIES SHOWN ON THE FACE OF THIS PLAT AND IS NON-TRANSFERABLE. THIS SURVEY IS CERTIFIED FOR THIS TRANSACTION ONLY.





1400 EVERMAN PARKWAY, Ste. 197 • FT, WORTH, TEXAS 76140 TELEPHONE: (37) 744-7512 - FAX (817) 744-7548

2903 NORTH BIG SPRING - MIDLAND, TEXAS 79705

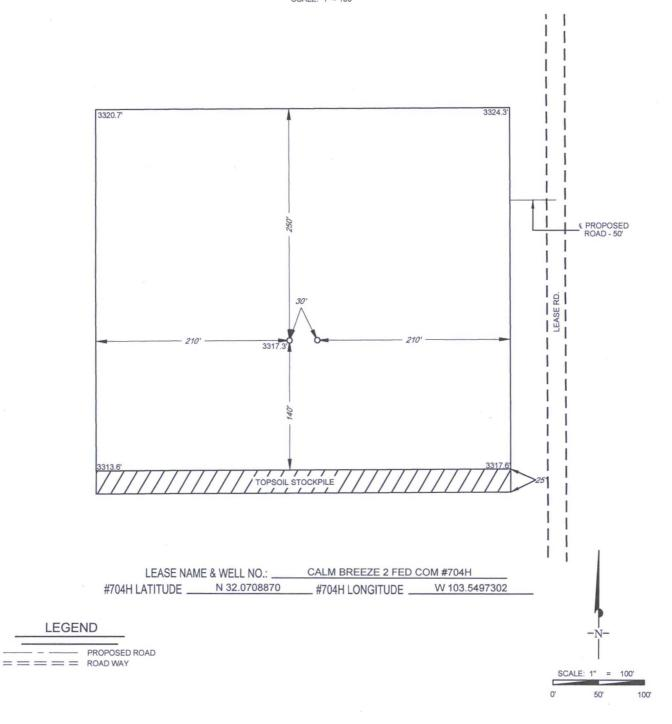
TELEPHONE: (432) 682-1653 OR (800) 767-1653 - FAX (432) 682-1743

WWW.TOPOGRAPHIC.COM



SECTION 2, TOWNSHIP 26-S, RANGE 33-E, N.M.P.M. LEA COUNTY, NEW MEXICO

DETAIL VIEW SCALE: 1" = 100'



ALL BEARINGS, DISTANCES, AND COORDINATE VALUES CONTAINED HEREON ARE GRID BASED UPON THE NEW MEXICO STATE PLANE COORDINATE SYSTEM, EAST ZONE OF THE NORTH AMERICAN DATUM 1927, U.S. SURVEY FEET

THIS PROPOSED PAD SITE LOCATION SHOWN HEREON HAS BEEN SURVEYED ON THE GROUND UNDER MY SUPERVISION AND PREPARED ACCORDING TO THE EVIDENCE FOUND AT THE TIME OF SURVEY, AND DATA PROVIDED BY EGG RESOURCES, INC. THIS CERTIFICATION IS MADE AND LIMITED TO THOSE PERSONS OR ENTITIES SHOWN ON THE FACE OF THIS PLAT AND IS NON-TRANSFERBLE. THIS SURVEY IS CERTIFIED FOR THIS TRANSACTION ONLY.



1400 EVERMAN PARKWAY, Ste. 197 • FT. WORTH, TEXAS 76140

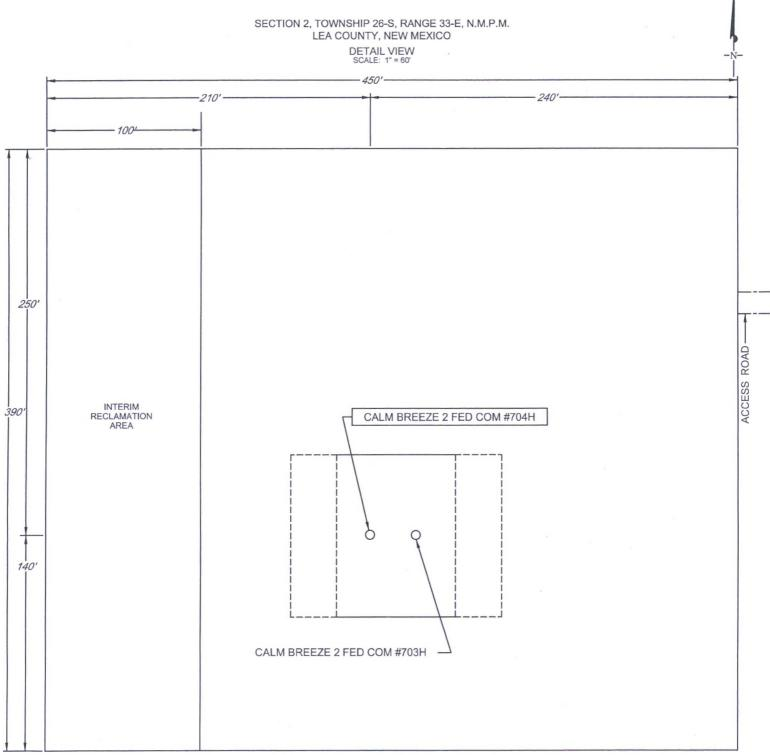
TELEPHONE: (817) 744-7512 • FAX (817) 744-7548

2903 NORTH BIG SPRING • MIDLAND, TEXAS 79705

TELEPHONE: (432) 682-1653 OR (800) 767-1653 • FAX (432) 682-1743

WWW.TOPOGRAPHIC.COM

EXHIBIT 2C RECLAMATION AND FACILITY DIAGRAM - PRODUCTION FACILITIES DIAGRAM



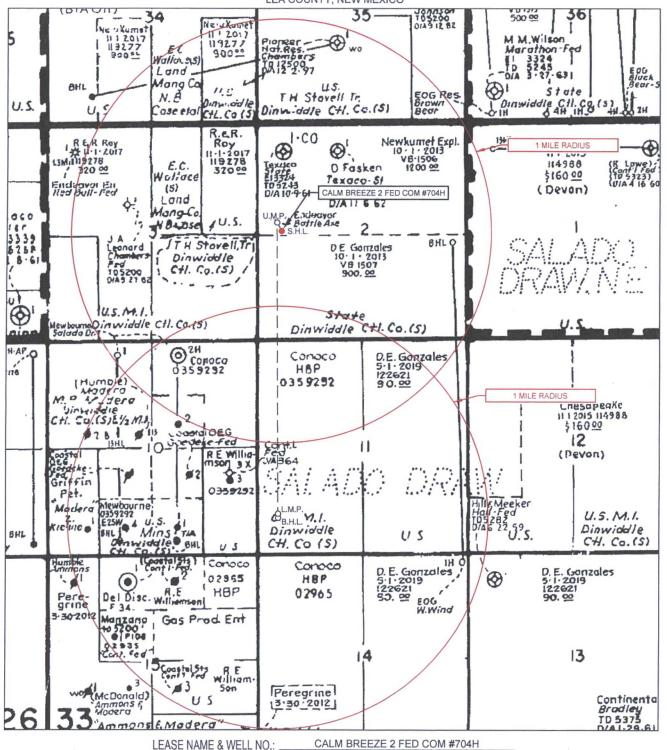
TOPSOIL STORAGE

LEASE NAME & WELL NO.: ____CALM BREEZE 2 FED COM #704H ______ #704H LATITUDE ____ N 32.0708870 _____ #704H LONGITUDE ____ W 103.5497302

EXHIBIT 3



SECTION 2, TOWNSHIP 26-S, RANGE 33-E, N.M.P.M. LEA COUNTY, NEW MEXICO



ALL BEARINGS, DISTANCES, AND COORDINATE VALUES CONTAINED HEREON ARE GRID BASED UPON THE NEW MEXICO STATE PLANE COORDINATE SYSTEM, EAST ZONE OF THE NORTH AMERICAN DATUM 1927, U.S. SURVEY FEET

SCALE: NTS

THIS EASEMENT/SERVITUDE LOCATION SHOWN HEREON HAS BEEN SURVEYED ON THE GROUND UNDER MY SUPERVISION AND PREPARED ACCORDING TO THE EVIDENCE FOUND AT THE TIME OF SURVEY, AND DATA PROVIDED BY EOG RESOURCES, INC. THIS CERTIFICATION IS MADE AND LIMITED TO THOSE PERSONS OR ENTITIES SHOWN ON THE FACE OF THIS PLAT AND IS NON-TRANSFERABLE. THIS SURVEY IS CERTIFIED FOR THIS TRANSACTION ONLY.

#704H LATITUDE.

N 32.0708870



1400 EVERMAN PARKWAY, Ste. 197 • FT. WORTH, TEXAS 76140

TELEPHONE: (817) 744-7512 • FAX (817) 744-7548

2903 NORTH BIG SPRING • MIDLAND, TEXAS 79705

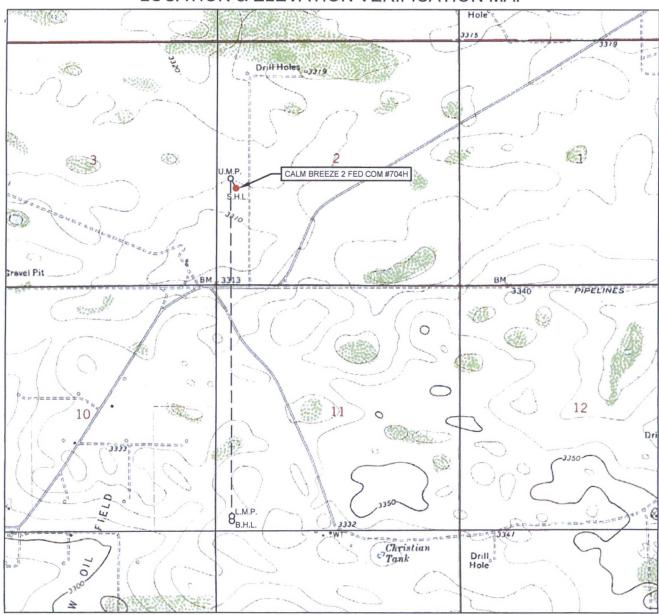
TELEPHONE: (432) 682-1653 OR (800) 767-1653 • FAX (432) 682-1743

WWW.TOPOGRAPHIC.COM

W 103.5497302

#704H LONGITUDE.

LOCATION & ELEVATION VERIFICATION MAP



eog resources, inc.

LEASE NAME & WELL NO .:

CALM BREEZE 2 FED COM #704H

 SECTION
 2
 TWP
 26-S
 RGE
 33-E
 SURVEY
 N.M.P.M.

 COUNTY
 LEA
 STATE
 NM
 ELEVATION
 3317'

 DESCRIPTION
 2102' FSL & 451' FWL

LATITUDE N 32.0708870 LONGITUDE W 103.5497302



THIS EASEMENT/SERVITUDE LOCATION SHOWN HEREON HAS BEEN SURVEYED ON THE GROUND UNDER MY SUPERVISION AND PREPARED ACCORDING TO THE EVIDENCE FOUND AT THE TIME OF SURVEY, AND DATA PROVIDED BY EOG RESOURCES, INC. THIS CERTIFICATION IS MADE AND LIMITED TO THOSE PERSONS OR ENTITIES SHOWN ON THE FACE OF THIS PLAT AND IS NON-TRANSFERABLE. THIS SURVEY IS CERTIFIED FOR THIS TRANSACTION ONLY.

ALL BEARINGS, DISTANCES, AND COORDINATE VALUES CONTAINED HEREON ARE GRID BASED UPON THE NEW MEXICO STATE PLANE COORDINATE SYSTEM, EAST ZONE OF THE NORTH AMERICAN DATUM 1927, U.S. SURVEY FEET.



TELEPHONE: (817) 744-7512 - FAX (817) 744-7548
2903 NORTH BIG SPRING - MIDLAND, TEXAS 79705
TELEPHONE: (432) 682-1653 OR (800) 767-1653 - FAX (432) 682-1743
WWW.TOPOGRAPHIC.COM

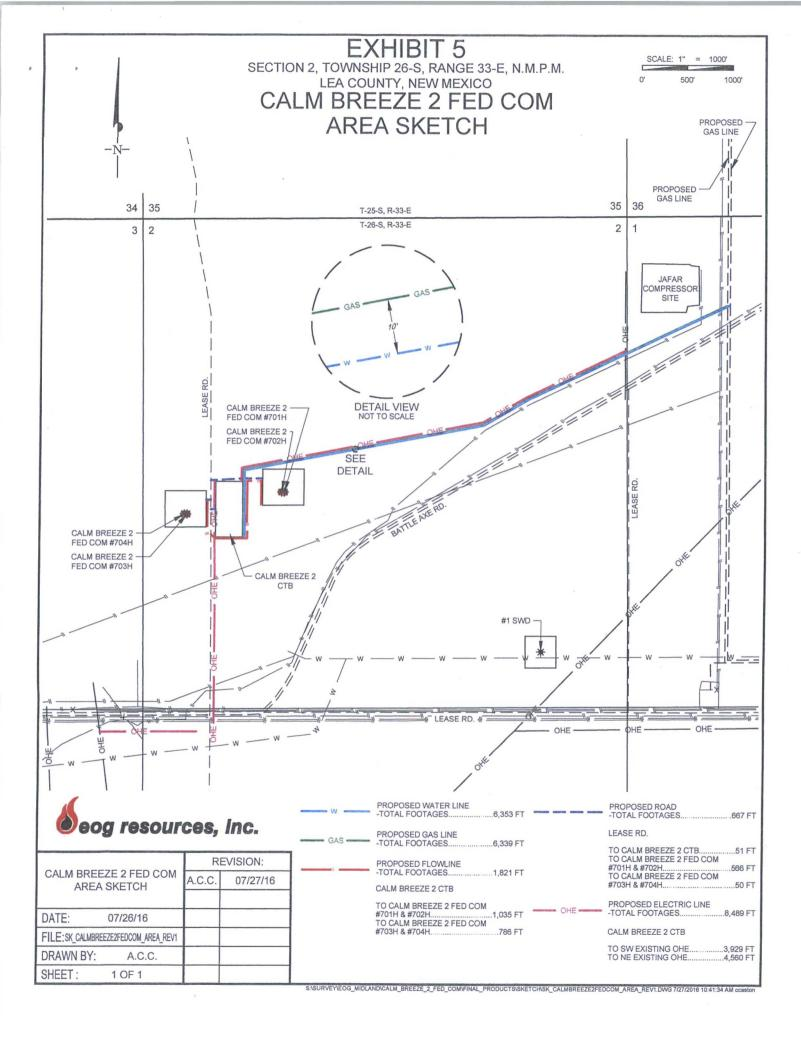
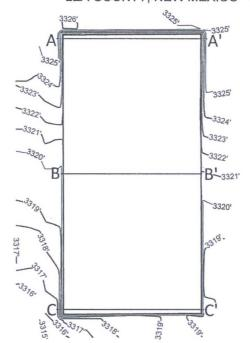


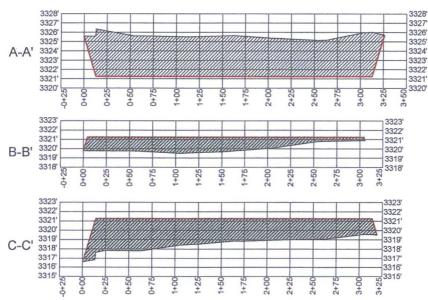
EXHIBIT 6

SCALE: 1" = 200 100' 200 SECTION 2, TOWNSHIP 26-S, RANGE 33-E, N.M.P.M. LEA COUNTY, NEW MEXICO



Top of pad elevation: 3321.2690 Cut Slope: 33.33% 3.00:1 18.43° Fill Slope: 33.33% 3.00:1 18.43° Balance Tolerance (C.Y.): 0.00 Cut Swell Factor: 1.00 Fill Shrink Factor: 1.00

Pad Earthwork Volumes Cut: 208,975.3 C.F., 7,739.82 C.Y. Fill: 208,975.3 C.F., 7,739.82 C.Y. Balance Export: 0.0 C.F., 0.00 C.Y. Area: 195419.8 Sq.Ft., 4.486 Acres



Horizontal Scale = 1:100 Vertical Scale = 1:5



eog resources, inc.

1400 EVERMAN PARKWAY, Ste. 197 • FT. WORTH, TEXAS 76140 TELEPHONE: (817) 744-7512 • FAX (817) 744-7548 TEXAS FIRM REGISTRATION NO. 10042504 WWW.TOPOGRAPHIC.COM

Michael Blake Brown, P.S. No. 18329 JULY 26, 2016

	REVISION:		
CALM BREEZE 2 FED COM CTB SITE PRO	INT	DATE	
01001121110			
DATE: 07/26/16			
FILE; CD_CALMBREEZE2FEDCOM_CTB_SITE_PRO			
DRAWN BY: MML			
SHEET: 1 OF 1			

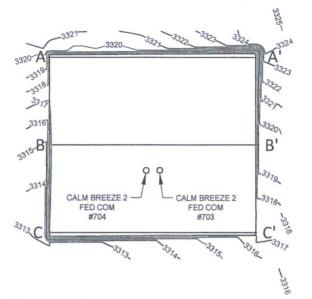
NOTES:

ORIGINAL DOCUMENT SIZE: 8.5" X 11"
ALL BEARINGS, DISTANCES, AND COORDINATE VALUES CONTAINED HEREIN ARE GRID BASED UPON THE NEW MEXICO STATE PLANE
COORDINATE SYSTEM, EAST ZONE, U.S. SURVEY FEET, NORTH AMERICAN DATUM 1927.
CERTIFICATION IS MADE ONLY TO THE LOCATION OF THIS EASEMENT, IN RELATION TO THE EVIDENCE FOUND DURING A FIELD SURVEY,
MADE ON THE GROUND, UNDER MY SUPERVISION, AND USING DOCUMENTATION PROVIDED BY EOG RESOURCES, INC. ONLY
UTILITIES/EASEMENTS THAT WERE VISIBLE ON THE DATE OF THIS SURVEY, WITHIN/ADJOINING THIS EASEMENT, HAVE BEEN LOCATED AS
SHOWN HEREON OF WHICH I HAVE KNOWLEDGE. THIS CERTIFICATION IS LIMITED TO THOSE PERSONS OR ENTITIES SHOWN ON THE
FACE OF THIS PLAT AND IS NON-TRANSFERABLE, AND MADE FOR THIS TRANSACTION ONLY.

EXHIBIT 6


SCALE: 1" = 200' 100 200

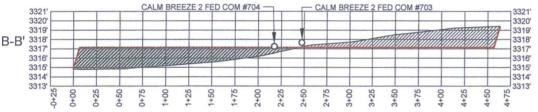
SECTION 2, TOWNSHIP 26-S, RANGE 33-E, N.M.P.M. LEA COUNTY, NEW MEXICO




Top of pad elevation: 3317.1609 Cut Slope: 33.33% 3.00:1 18.43° Fill Slope: 33.33% 3.00:1 18.43° Balance Tolerance (C.Y.): 0.00 Cut Swell Factor 1 00 Fill Shrink Factor, 1.00

Pad Earthwork Volumes Cut: 176,024.8 C.F., 6,519.44 C.Y. Fill: 176,024.8 C.F., 6,519.44 C.Y. Balance Export: 0.0 C.F., 0.00 C.Y. Area: 191249.6 Sq.Ft., 4.390 Acres







Horizontal Scale = 1:100 Vertical Scale = 1:5



eoa resources. inc.

1400 EVERMAN PARKWAY, Ste. 197 • FT, WORTH, TEXAS 76140 TELEPHONE: (817) 744-7512 • FAX (817) 744-7548 TEXAS FIRM REGISTRATION NO. 10042504 WWW.TOPOGRAPHIC.COM

Michael Blake Brown, P.S. No. 18329 JULY 26, 2016

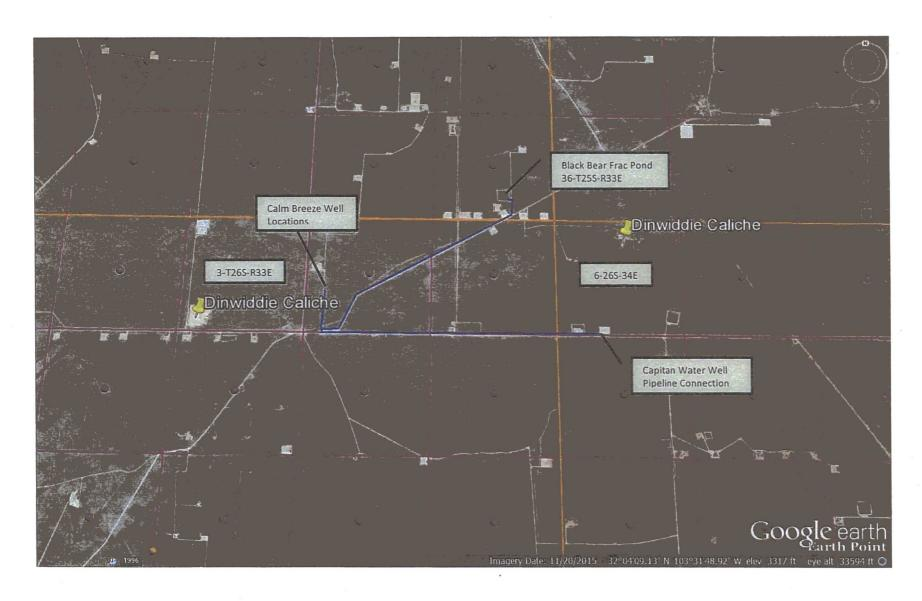
	REVISION:		
CALM BREEZE 2 FED COM 703H-704H SITE PRO	INT	DATE	1
70011-70411-0112-1110			1
DATE: 07/26/16			1
FILE: CD_CALMBREEZE2FEDCOM_703H-704H_SITE_PRO			
DRAWN BY: MML			
SHEET: 1 OF 1			

ORIGINAL DOCUMENT SIZE: 8.5" X 11"

CONDINATE SYSTEM, EAST ZONE, U.S. SURVEY FEET, NORTH AMERICAN DATUM 1927.

CERTIFICATION IS MADE ONLY TO THE LOCATION OF THIS EASEMENT, IN RELATION TO THE EVIDENCE FOUND DURING A FIELD SURVEY, MADE ON THE GROUND, UNDER MY SUPERVISION, AND USING DOCUMENTATION PROVIDED BY EOG RESOURCES, INC. ONLY UTILITIES/EASEMENTS THAT WERE VISIBLE ON THE DATE OF THIS SURVEY, WITHINADJOINING THIS EASEMENT, HAVE BEEN LOCATED AS SHOWN HEREON OF WHICH I HAVE KNOWLEDGE. THIS CERTIFICATION IS LIMITED TO THOSE PERSONS OR ENTITIES SHOWN ON THE FACE OF THIS PLAT AND IS NON-TRANSFERABLE, AND MADE FOR THIS TRANSACTION ONLY.

S:SURVEYLEOG_MIDIANDICALM_BREEZE_Z_FED_COM/FINAL_PRODUCTS/CD_CALMBREEZE2FEDCOM_703H-704H_SITE_PRO.DWG 7/28/2016 8:03:58 AM n



Calm Breeze Caliche & Water Source Map Sec 2, T26S, R33E Lea County, NM