## **EXHIBIT 2** VICINITY MAP € PROPOSED ROAD ±1052 era Rd #702H 250' #701H PROPOSED WELL PAD **DETAIL VIEW** NOT TO SCALE

SEE DETAIL 

## Widdle Rd

 LEASE NAME & WELL NO.:
 FOX 30 FED COM #701H

 SECTION \_\_30\_\_ TWP \_\_25-S
 RGE \_\_34-E
 SURVEY \_\_N.M.P.M.

 COUNTY \_\_\_\_ LEA \_\_\_ STATE \_\_\_\_ NM
 NM

 DESCRIPTION \_\_\_\_\_ 2192' FSL & 1998' FEL

eog resources, inc.

FOX 30 FED COM #701H

## **DISTANCE & DIRECTION**

FROM INT, OF NM-18 N & NM-128, GO WEST ON NM-128 ±14.1 MILES. THENCE SOUTH (LEFT) ON BATTLE AXE RD ±10.5 MILES, THENCE NORTHWEST (RIGHT) ON LEASE RD. ±0.9, THENCE EAST (RIGHT) ON LEASE RD. ±0.8 MILES, THENCE SOUTH (RIGHT) ON A PROPOSED ROAD ±1052 FEET TO A POINT ±287 FEET SOUTHEAST OF THE LOCATION.

THIS EASEMENT/SERVITUDE LOCATION SHOWN HEREON HAS BEEN SURVEYED ON THE GROUND UNDER MY SUPERVISION AND PREPARED ACCORDING TO THE EVIDENCE FOUND AT THE TIME OF SURVEY, AND DATA PROVIDED BY EOG RESOURCES, INC. THIS CERTIFICATION IS MADE AND LIMITED TO THOSE PERSONS OR ENTITIES SHOWN ON THE FACE OF THIS PLAT AND IS NON-TRANSFERABLE. THIS SURVEY IS CERTIFIED FOR THIS TRANSACTION ONLY.

ALL BEARINGS, DISTANCES, AND COORDINATE VALUES CONTAINED HEREON ARE GRID BASED UPON THE NEW MEXICO STATE PLANE COORDINATE SYSTEM, EAST ZONE OF THE NORTH AMERICAN DATUM 1927, U.S. SURVEY FEET.





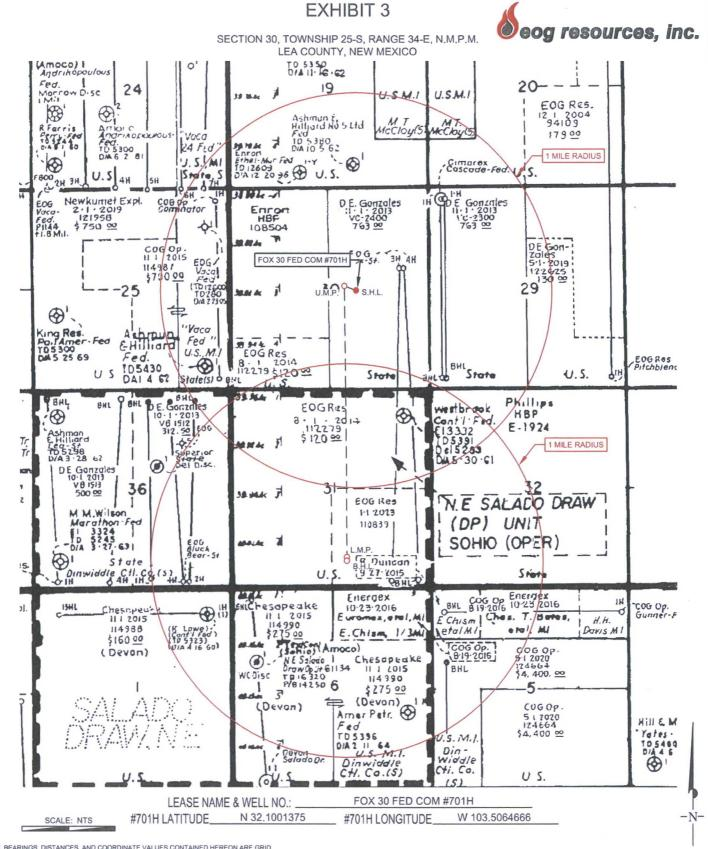
1400 EVERMAN PARKWAY, Ste. 197 • FT. WORTH, TEXAS 76140

TELEPHONE: (817) 744-7512 • FAX (817) 744-7548

2003 NORTH BIG SPRING • MIDLAND, TEXAS 79705

TELEPHONE: (432) 682-1653 OR (800) 767-1653 • FAX (432) 682-1743

WWW.TOPOGRAPHIC.COM

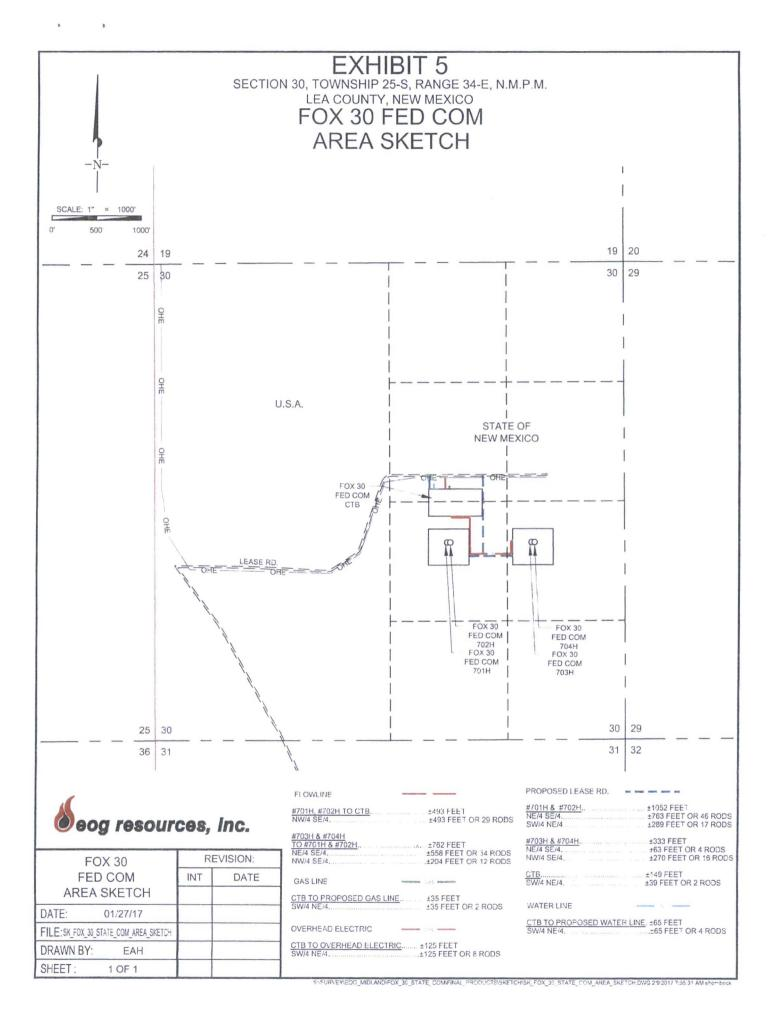


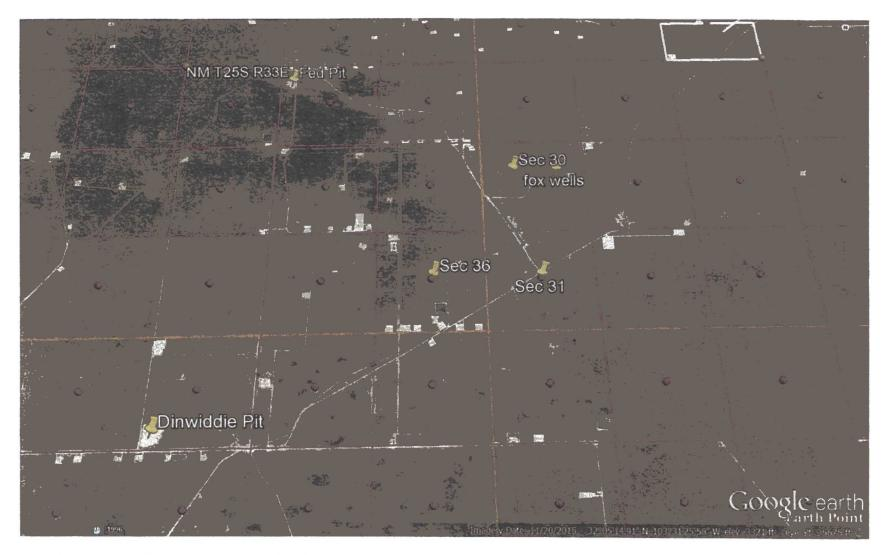
ALL BEARINGS, DISTANCES, AND COORDINATE VALUES CONTAINED HEREON ARE GRID BASED UPON THE NEW MEXICO STATE PLANE COORDINATE SYSTEM, EAST ZONE OF THE NORTH AMERICAN DATUM 1927, U.S. SURVEY FEET

THIS EASEMENT/SERVITUDE LOCATION SHOWN HEREON HAS BEEN SURVEYED ON THE GROUND UNDER MY SUPERVISION AND PREPARED ACCORDING TO THE EVIDENCE FOUND AT THE TIME OF SURVEY, AND DATA PROVIDED BY EOG RESOURCES, INC. THIS CERTIFICATION IS MADE AND LIMITED TO THOSE PERSONS OR ENTITIES SHOWN ON THE FACE OF THIS PLAT AND IS NON-TRANSFERABLE. THIS SURVEY IS CERTIFIED FOR THIS TRANSACTION ONLY.



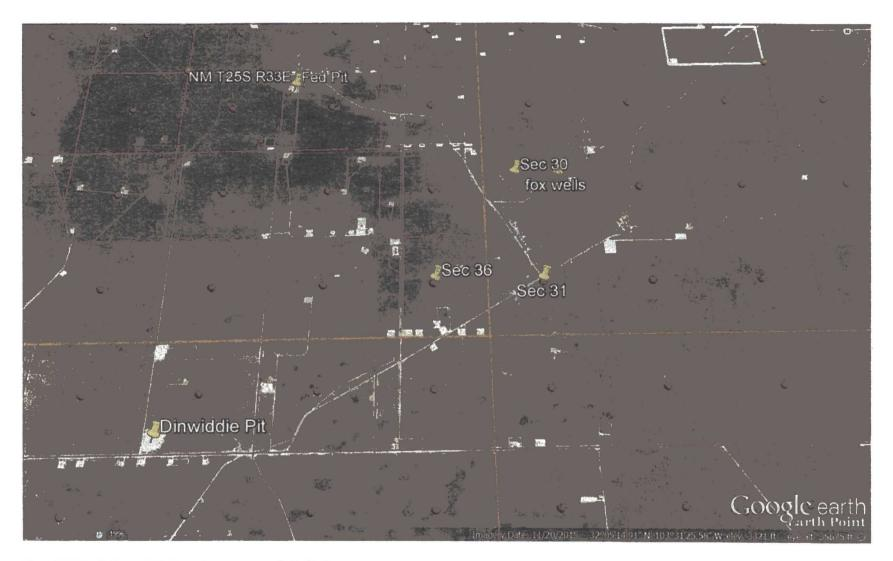
1400 EVERMAN PARKWAY, Sie. 197 · FT. WORTH, TEXAS 76140
TELEPHONE: (817) 744-7512 · FAX (817) 744-7548
2903 NORTH BIG SPRING · MIDLAND, TEXAS 79705
TELEPHONE: (432) 682-1653 OR (800) 767-1653 · FAX (432) 682-1743
WWW.TOPOGRAPHIC.COM





Fox 30 Fed Com Water Source and Caliche map

Sec 30-T25S-R34E Lea County, NM

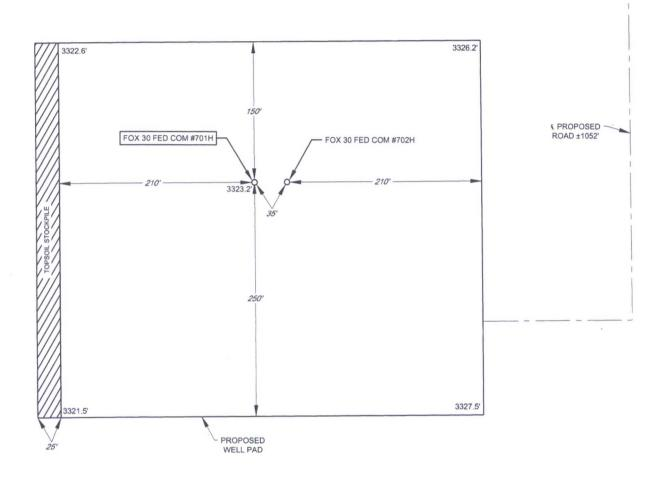


Fox 30 Fed Com Water Source and Caliche map

Sec 30-T25S-R34E Lea County, NM

SECTION 30, TOWNSHIP 25-S, RANGE 34-E, N.M.P.M. LEA COUNTY, NEW MEXICO


DETAIL VIEW SCALE: 1" = 100'



LEASE NAME & WELL NO.: FOX 30 FED COM #701H
#701H LATITUDE N 32.1001375 #701H LONGITUDE W 103.5064666

LEGEND

PROPOSED ROAD



ALL BEARINGS, DISTANCES, AND COORDINATE VALUES CONTAINED HEREON ARE GRID BASED UPON THE NEW MEXICO STATE PLANE COORDINATE SYSTEM, EAST ZONE OF THE NORTH AMERICAN DATUM 1927, U.S. SURVEY FEET

THIS PROPOSED PAD SITE LOCATION SHOWN HEREON HAS BEEN SURVEYED ON THE GROUND UNDER MY SUPERVISION AND PREPARED ACCORDING TO THE EVIDENCE FOUND AT THE TIME OF SURVEY, AND DATA PROVIDED BY EGG RESOURCES, INC. THIS CERTIFICATION IS MADE AND LIMITED TO THOSE PERSONS OR ENTITIES SHOWN ON THE FACE OF THIS PLAT AND IS NON-TRANSFERABLE. THIS SURVEY IS CERTIFIED FOR THIS TRANSACTION ONLY.



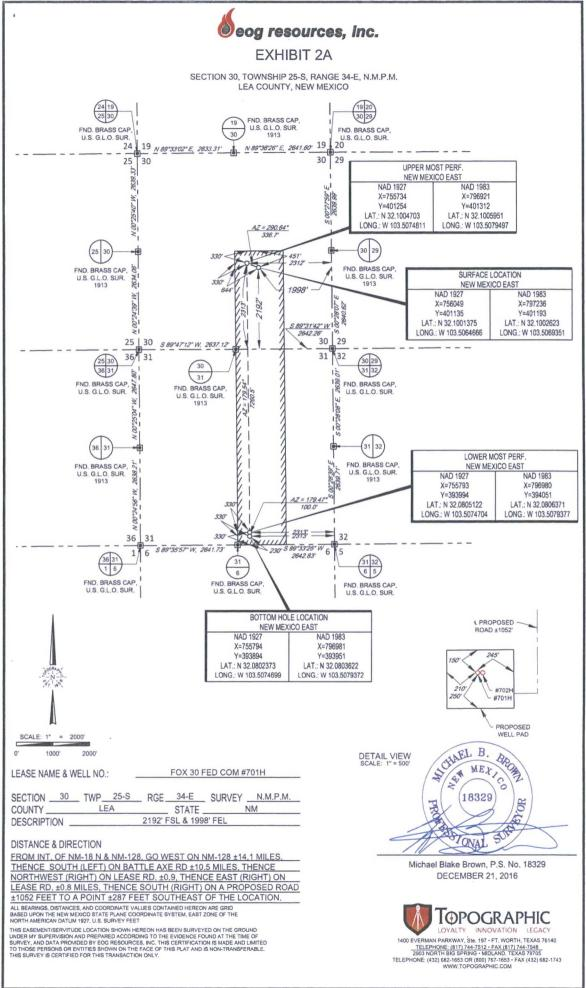
1400 EVERMAN PARKWAY, Ste. 197 • FT. WORTH, TEXAS 76140

TELEPHONE: (817) 744-7512 • FAX (817) 744-7548

2903 NORTH BIG SPRING • MIDLAND, TEXAS 79705

TELEPHONE: (432) 682-1653 OR (800) 767-1653 • FAX (432) 682-1743

WWW.TOPOGRAPHIC.COM



## EXHIBIT 2C RECLAMATION AND FACILITY DIAGRAM - PRODUCTION FACILITIES DIAGRAM

SECTION 30, TOWNSHIP 25-S, RANGE 34-E, N.M.P.M. LEA COUNTY, NEW MEXICO DETAIL VIEW SCALE: 1" = 60"



