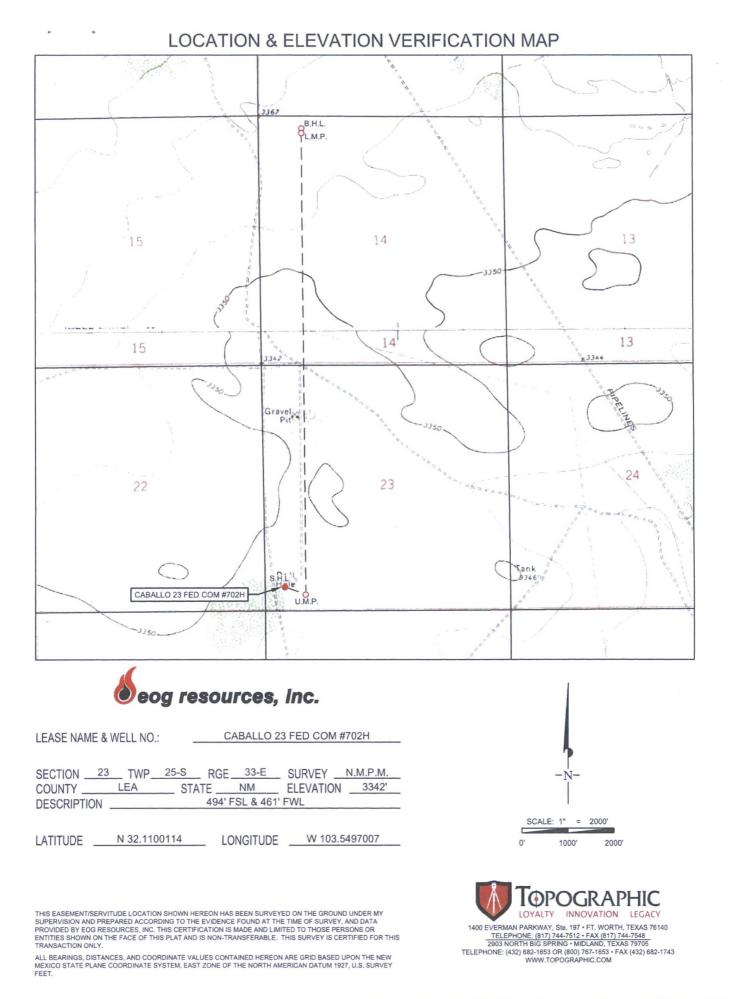
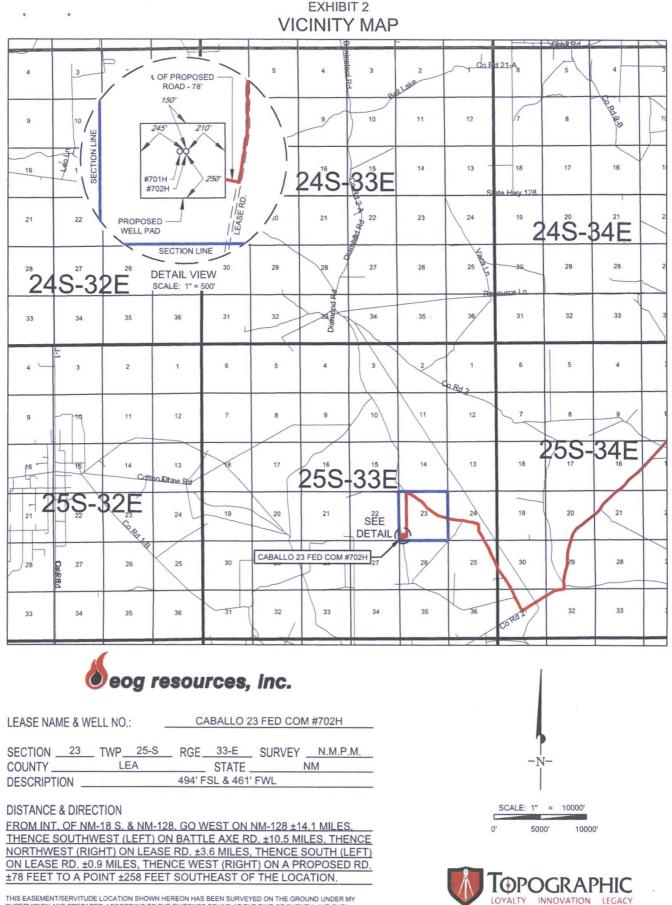


TOPOGRAPHIC LOVALTY INNOVATION LEGACY 1400 EVERNAN PARKWAY, Ste. 197 • FT. WORTH, TEXAS 76140 TELEPHONE: (432) 682-1653 OR (800) 767-1653 • FAX (432) 682-1743 WWW.TOPOGRAPHIC.COM

ALL BEARINGS, DISTANCES, AND COORDINATE VALUES CONTAINED HEREON ARE GRID BASED UPON THE NEW MEXICO STATE PLANE COORDINATE SYSTEM, EAST ZONE OF THE NORTH AMERICAN DATUM 1927, U.S. SURVEY FEET

THIS PROPOSED PAD SITE LOCATION SHOWN HEREON HAS BEEN SURVEYED ON THE GROUND UNDER MY SUPERVISION AND PREPARED ACCORDING TO THE EVIDENCE FOUND AT THE TIME OF SURVEY, AND DATA PROVIDED BY EOG RESOURCES, INC. THIS CERTIFICATION IS MADE AND LIMITED TO THOSE PERSONS OR ENTITIES SHOWN ON THE FACE OF THIS PLAT AND IS NON-TRANSFERABLE. THIS SURVEY IS CERTIFIED FOR THIS TRANSACTION ONLY.



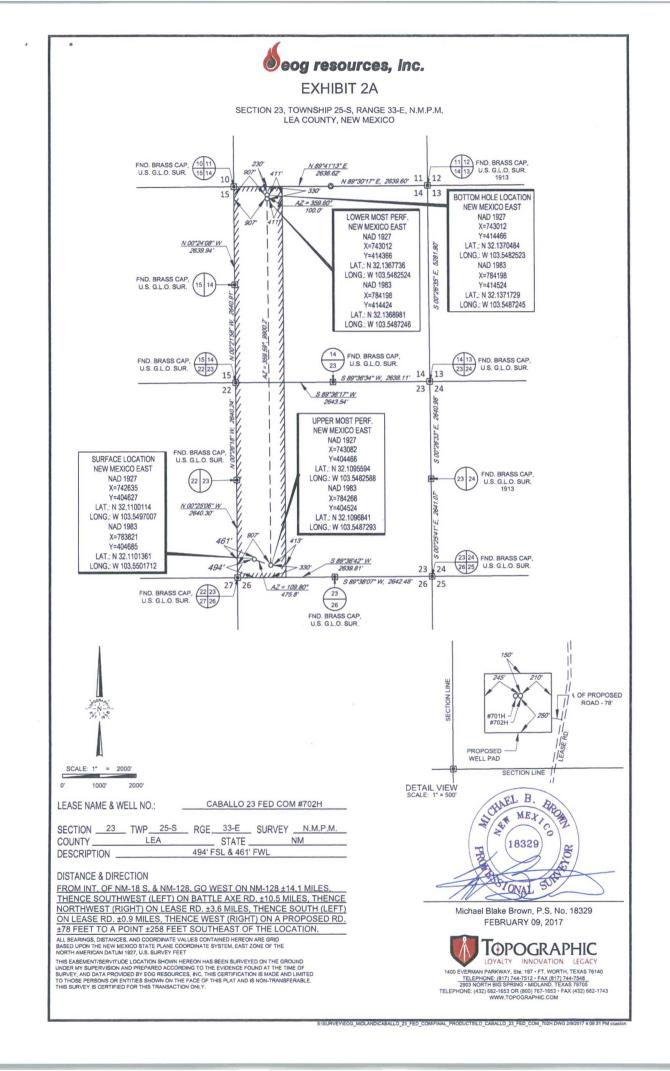


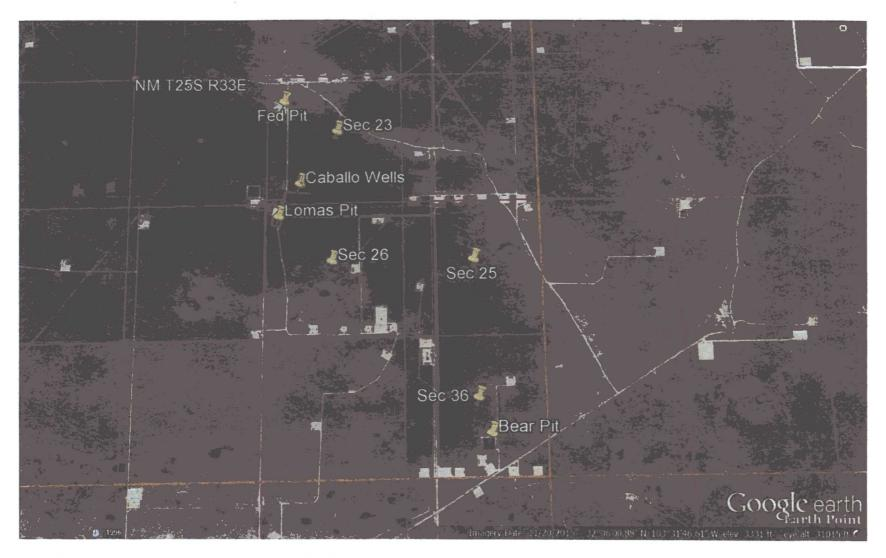
THIS EASEMENT/SERVITUDE LOCATION SHOWN HEREON HAS BEEN SURVEYED ON THE GROUND UNDER MY SUPERVISION AND PREPARED ACCORDING TO THE EVIDENCE FOUND AT THE TIME OF SURVEY, AND DATA PROVIDED BY EOG RESOURCES, INC. THIS CERTIFICATION IS MADE AND LIMITED TO THOSE PERSONS OR ENTITIES SHOWN ON THE FACE OF THIS PLAT AND IS NON-TRANSFERABLE. THIS SURVEY IS CERTIFIED FOR THIS TRANSACTION ONLY.

ALL BEARINGS, DISTANCES, AND COORDINATE VALUES CONTAINED HEREON ARE GRID BASED UPON THE NEW MEXICO STATE PLANE COORDINATE SYSTEM, EAST ZONE OF THE NORTH AMERICAN DATUM 1927, U.S. SURVEY FEET.

S:SURVEY/EOG_MIDLAND/CABALLO_23_FED_COM/FINAL_PRODUCTS/LO_CABALLO_23_FED_COM_702H.DWG 2/9/2017 4:09:26 PM ccaston

1400 EVERMAN PARKWAY, Sie. 197 • FT. WORTH, TEXAS 76140 <u>TELEPHONE:</u> (817) 744-7512 • FAX (817) 744-7548 2900 NORTH BIG SPRING • MIDLAND, TEXAS 78705 TELEPHONE: (432) 682-1653 OR (800) 767-1653 • FAX (432) 682-1743 WWW.TOPOGRAPHIC.COM





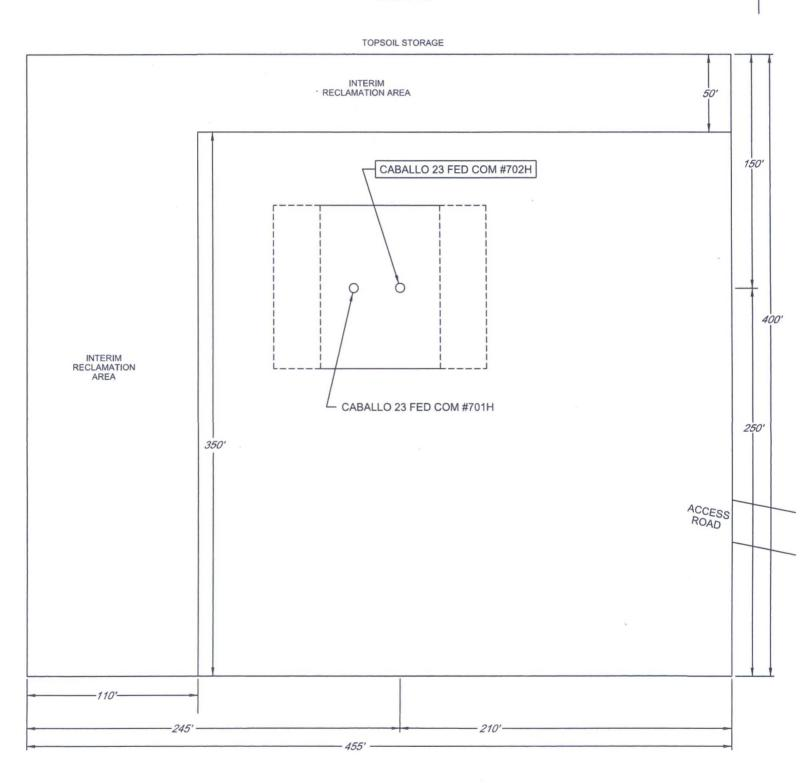
Caballo 23 Fed Com Water Source and Caliche Map Sec 23-T25S-R33E Lea County NM

EXHIBIT 2C RECLAMATION AND FACILITY DIAGRAM - PRODUCTION FACILITIES DIAGRAM

4

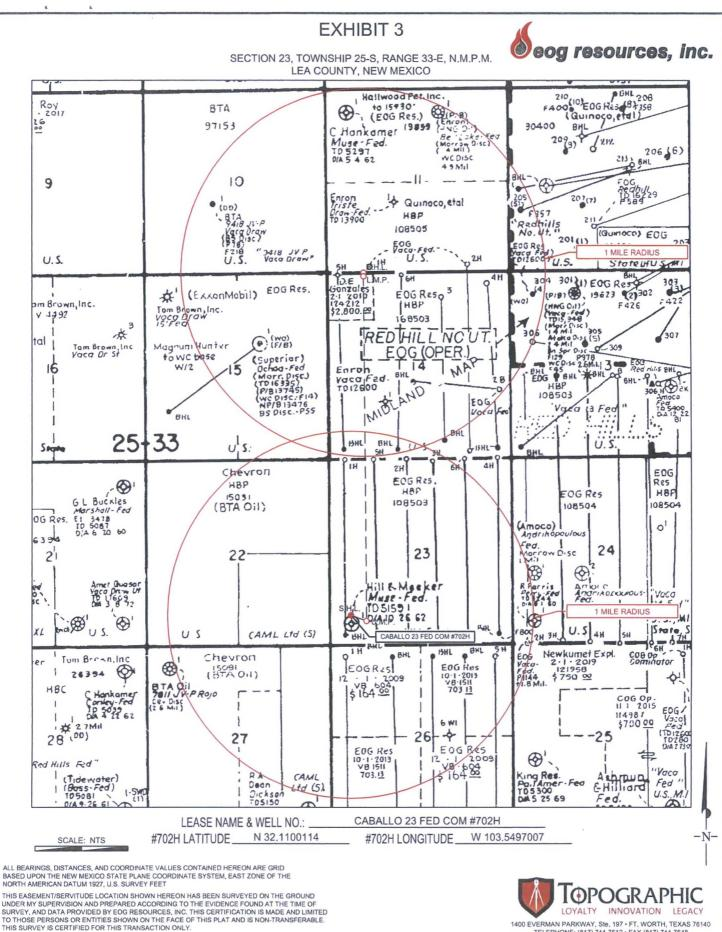
.

SECTION 23, TOWNSHIP 25-S, RANGE 33-E, N.M.P.M. LEA COUNTY, NEW MEXICO DETAIL VIEW SCALE: 1" = 60"



LEASE NAME & WELL NO.: <u>CABALLO 23 FED COM #702H</u> #702H LATITUDE <u>N 32.1100114</u> #702H LONGITUDE <u>W 103.5497007</u>

S:\SURVEY\EOG_MIDLAND\CABALLO_23_FED_COM\FINAL_PRODUCTS\LO_CABALLO_23_FED_COM_702H.DWG 2/9/2017 4:09:41 PM ccaston



TELEPHONE: (817) 744-7512 • FAX (817) 744-7548 2903 NORTH BIG SPRING • MIDLAND, TEXAS 79705 TELEPHONE: (432) 682-1653 OR (800) 767-1653 • FAX (432) 682-1743 WWW.TPPOGRAPHIC.COM

S\SURVEYEOG_MIDLAND\CABALLO_23_FED_COM/FINAL_PRODUCTS\LO_CABALLO_23_FED_COM_702H.DWG 2/9/2017 4:09:47 PM ccar