EXHIBIT 2 VICINITY MAP

h * 1						J., ., .	1717 (1						
		Resour	ce Ln			Bat	tle Axe Rd	X					
35	36	31	32	33	34	35	36 Add	31	32	33	34	35	93
2	1	6	5	4	3	2	Madera Rd	6	5	4	3	2	
11	7/	150' 210'	ION LINE		Co RG 2	11	12	7	8	9	10	11	1
14	7	#704H	29	705H	15	14	13	18	17	250	15	14	
23	-1		250' 35'	/	/34E	23	24	19	20	255·	-35L	23	
26	25	WE WE	DPOSED ELL PAD AIL VIEW :: 1" = 300' =	28	27	26	25	30	29	28	27	26	
35	36	SCALE Battle Ave R	: 1" = 300' — 32	33	34	SEE DETAIL	36	31	32	33	34	35	
2	1	6	5	4	3	2	RUB	Y 2 FED COM	# 704H 5	4	3	2	Antho
Dinwiddie Rd	12	7	8	9	10	11	12		8	9	10	11	
14	13	18	17	16	15	14	13	18	17	26S	15 255	14	
23	24	19	20	205.	34E	23	24	19	20	203	+33E	23	
26	25	30	29	28	27	26	25	30	\$9	28	27	26	

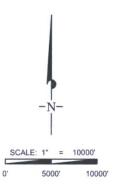
beog resources, inc.

LEASE NAME & WE	ELL NO.:	_	RUBY 2 FED COM #704H						
SECTION2_ COUNTY									
DESCRIPTION		220' FN							
DISTANCE & DIREC		TTLE A	XE RD	GO EAST	ON BATTL	E AXE RD.			

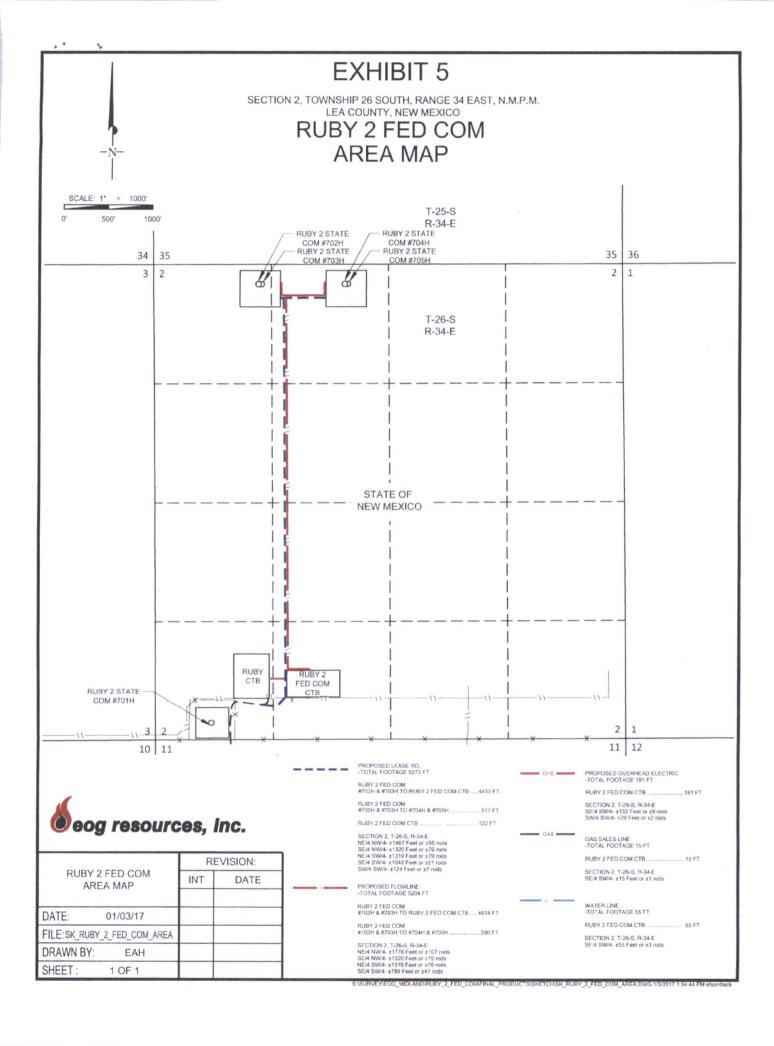
THIS EASEMENT/SERVITUDE LOCATION SHOWN HEREON HAS BEEN SURVEYED ON THE GROUND UNDER MY SUPERVISION AND PREPARED ACCORDING TO THE EVIDENCE FOUND AT THE TIME OF SURVEY, AND DATA PROVIDED BY EOG RESOURCES, INC. THIS CERTIFICATION IS MADE AND LIMITED TO THOSE PERSONS OR ENTITIES SHOWN ON THE FACE OF THIS PLAT AND IS NON-TRANSFERABLE. THIS SURVEY IS CERTIFIED FOR THIS TRANSACTION ONLY.

 ± 0.2 MILES, THENCE CONTINUE EAST ON LEASE RD. ± 6.1 MILES TO A POINT ± 739 FEET SOUTH OF THE LOCATION.

ALL BEARINGS, DISTANCES, AND COORDINATE VALUES CONTAINED HEREON ARE GRID BASED UPON THE NEW MEXICO STATE PLANE COORDINATE SYSTEM, EAST ZONE OF THE NORTH AMERICAN DATUM 1927, U.S. SURVEY FEET.



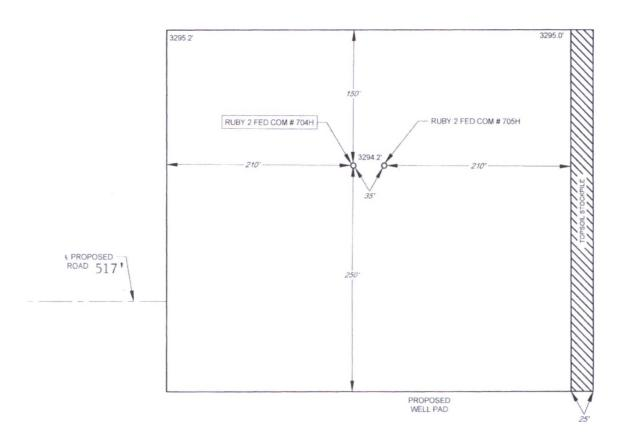






SECTION 2, TOWNSHIP 26-S, RANGE 34-E, N.M.P.M. LEA COUNTY, NEW MEXICO

DETAIL VIEW SCALE: 1" = 100"



LEASE NAME & WELL NO.: ______ RUBY 2 FED COM #704H #704H LATITUDE____ N 32.0789734 #704H LONGITUDE____ W 103.4418610



ALL BEARINGS, DISTANCES, AND COORDINATE VALUES CONTAINED HEREON ARE GRID BASED UPON THE NEW MEXICO STATE PLANE COORDINATE SYSTEM, EAST ZONE OF THE NORTH AMERICAN DATUM 1927, U.S. SURVEY FEET

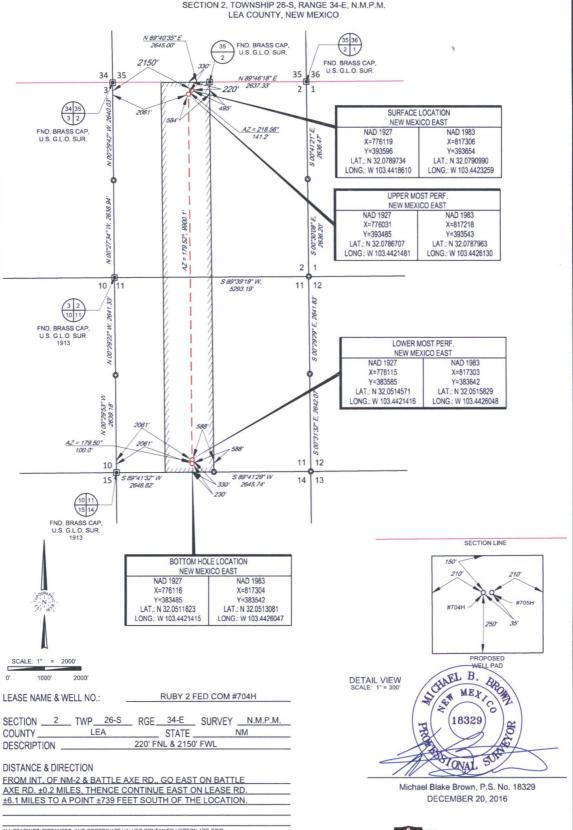
THIS PROPOSED PAD SITE LOCATION SHOWN HEREON HAS BEEN SURVEYED ON THE GROUND UNDER MY SUPERVISION AND PREPARED ACCORDING TO THE EVIDENCE FOUND AT THE TIME OF SURVEY, AND DATA PROVIDED BY EOG RESOURCES, INC. THIS CERTIFICATION IS MADE AND LIMITED TO THOSE PERSONS OR ENTITIES SHOWN ON THE FACE OF THIS PLAT AND IS NON-TRANSFERABLE. THIS SURVEY IS CERTIFIED FOR THIS TRANSACTION ONLY.





EXHIBIT 2A

SECTION 2, TOWNSHIP 26-S, RANGE 34-E, N.M.P.M.



ALL BEARINGS, DISTANCES, AND COORDINATE VALUES CONTAINED HEREON ARE GRID BASED UPON THE NEW MEXICO STATE PLANE COORDINATE SYSTEM, EAST ZONE OF THE NORTH AMERICAN DATUM 1927, U.S. SURVEY FEET

THIS EASEMENT/SERVITUDE LOCATION SHOWN HEREON HAS BEEN SURVEYED ON THE GROUND UNDER MY SUPERVISION AND PREPARED ACCORDING TO THE EVIDENCE FOUND AT THE TIME OF SURVEY, AND DATA PROVIDED BY EOG RESOURCES, INC, THIS CERTIFICATION IS MADE AND LIMITED TO THOSE PERSONS OR ENTITIES SHOWN ON THE FACE OF THIS PLAT AND IS NON-TRANSFERABLE. THIS SURVEY IS CERTIFIED FOR THIS TRANSACTION ONLY.



TELEPHONE: (817) 744-7512 - FAX (817) 744-7548
2903 NORTH BIG SPRING - MIDLAND, TEXAS 79705
HONE: (432) 682-1653 OR (800) 767-1653 - FAX (432) 682-1743
WWW.TOPOGRAPHIC.COM

EXHIBIT 3



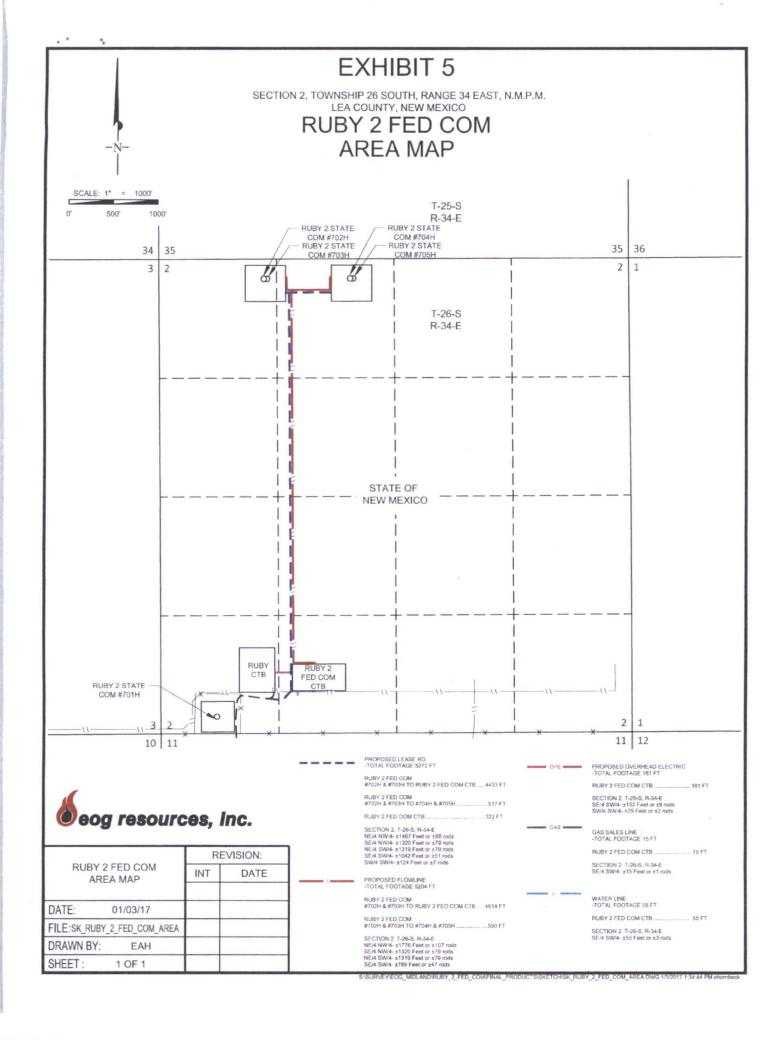
SECTION 2, TOWNSHIP 26-S, RANGE 34-E, N.M.P.M. LEA COUNTY, NEW MEXICO

		LEA COUN	TY, NEW MEXICO		
4.1 USMI 201-	21	22	-23	24 630 29 BHL	
EOG Res.	Continental Eliza Netan-Fad To 5600 DIA 3-13-56	EOG Res.	E00 Res. 12 2004 94111		
y/5 MCCoy/5 179 00	DIA 3-15-56	9411C	680 00		
Coscode-Fed. U.S.	u.s.	U.S.	U. 3.	U.S. Mins. Dinwiddie U.S CFL Co.(3)	
	0.3.	0.3.	0.3.	U.S (72 Co.(3)	
III G Gonunies	EOG Res.	EOG Res.	EOG Res.	EOG Res.	
767 L	EOG Res. 12 · 2004 94:15 330 te	E OG Res. 12 1 - 2004 94:10 480 02 (a) 100 100 100 100 100 100 100 100 100 10	94114	EOG Res. 12-1-2004 94113	
0€ Gon- zoles 51-2019 172425 130 99	3300	O' IN THE STATE OF	445 20	54099	1 MILE RADIUS
122625	_	(Materios) Temeco			
29	28	27 Cont's-Fed 105555	26	Conche Res	
	Amgco	D/A 10-11-64		Concha Res 6 1 2007 96#30 310 95	
	763500 0/44 10 Bi			310 00	\ \ \ \ \ \ \ \ \ \ \ \ \ \ \ \ \ \ \
ayu on Store U.S. 6/9	Prichalende-Fed. U.S. 1-C6	U.S.	U.S.	U. \$.	\
Name and Address of the Owner, where the Party of the Owner, where the Party of the Owner, where the Owner, which is the O	1 0,11			The second name of the last of	\
westbrook Phillips	Mitchell Ener	EOG Res.	EOG Res. 17 - 1 - 1204 April	Poviey Pet 705795	\
(133)2 E-1924	17 · 1 · 2003 92200 4769	44599	Concho Res (Str Ose)	Albuquerque RE. Genteles	\
Cant'l Fed. HBP (133)2 E-1924 (0539) 06/5283 085-30-01		i	12 · 1 7006 (51 0 15) 97906 (51 4 61)	Albuquerque T DE Gonzoles Mart / Brik 78-1-1915 H B P 13-1-1915	\
	- 53		39099 35	A-4096 -36	\
N.E SALADO DRAW		Mitchell Ener	(ntitchell Ener) (we)	HARDÍN YANK	\ \
(DP) UNIT		12 · 1 · 2003 97700 4799	45500 (b)B)	CHARA ISSIAL	32°05
SOHIO (OPER)				Soure Das East	
Stiere	U.S.	U.S. (Chesapeake)	S.H.L. U.S.	S-ur 023 26 46	
COG OF Energes	Nam ()		U.11.L.	Name and Address of the Owner, where the Party of the Owner, where the Party of the Owner, where the Owner, which is	
MI E Chusm Ches. T. Bores, H.A.	COO Op. Gunzer-Fee	Bull Yestes	U.M.P. Sontales	5 OXY 5 12015 13379 2 FED COM # 704H	
		Sulf totes fed =6921 (Devon)	RUBY 2	2 FED COM # 704H	
NA 1006 GP COS OP 51 2070 114464 114664 116664 114664 114664 114664 114664 114664 114664 114664 116664 1166664 1146664 1146664 1146664 114666 114666 114666 114666 1146666		Gulf 1 11490 1577509 114900 1577509 114900 1577509 114900 1577509 1149000 114900 114900 114900 114900 1149000 1149000 114900 114900 114			
5	/4	3 APQ		1	
C0G Op.	/	g.i. Yates Pet	D.E Gonzales 5-1-2015 10-1621 11-960 23 Kirklin Drig.		
S 1 7070 174664 14, 400 =	"Yates Fed"	S.I. Yates Pet Dean-Fed. \$3 Ovec.	fines 25 Kirklin Orlg.		
Din- widdle CN. Co.	Mill & Morker "Yates yeed" TD Sare Did 46 60	ZH APG	voi de la company de la compa	1	\ / -
CH. Co. U S.	U.S.	§ U.S.	Sapata Bill in fil 53	2.0	\vee
BHL COG Up.	\wedge	0xy Devart, etal 12 1 2004 94118		Devon etal	1
COG Up. 5-1-2020 11.464 14.400 ∞	/ \			100567 P1056	/\
1,2.00 =		Concho Res. 12 Sama re Ener. 1/2 6-1-2007 99331 230 20		100567 240 22 F1056	
/		6-1-2007 99931 230 50			
Chiorer & 8	9		11	12	
William I	M.M.Witson Votes-Fed	10 10 10 10 10 10 10 10		Dusty Mac Res	
⊕ BH ⊕ 109450	Yores Fed. TD 8490 WA S-7-63	(Chesopeake)	Santo A	Dusty Mac Res Volden-12 Fed 10 14 9 9 6	
BH & Zylh for 19450 006 09 01 49 84 01 48	500 U.S. ₩	geygn En on	L.M.P. 1312004	1 1	
P ATH OTH O				U S. IN SZH	4 - 1
Chesapeake BHL	7 coo DE Consules Country 10700 9 510 9 5411. gr	Devarietai 12: 2004 94118	DevcB.H.L. 12 1 2004 94118	Devon etal	1 1 1
11 . 2015 114991 \$250 99	107015 Y 0570 P76 \$471. <u>87</u>	94118 85 th	94118	3 1 2008	
(Devon)				190 55	
Poge Prod. Fed 10/15/15/84/17	State		1 14		
1 100 12 1	D.E. Gonzales	15	14	1 / 13	/
	D.E. Gonzales 10 · 1 · 2014 V-0971 \$427.87			Daven	/
2000	\ \ \ 26	34		RMR OF	T /
Mi. Order Murp Green Murp 118-8 U.S. Saven Murp 28-7	Srare	U. S. Rathesingse	U.S. Copies -0	RMR Op- Modern fed	·
- WHT 1 5M 4M 1-3M.	USA(S) S/2 Chesopeoke		Name and Address of the Owner, where the Owner, which is the Owner, where the Owner, which is the Owner,	(Grt West'n) () 3M BUL 0 (Torn Brown, etal) 1900	26 /
Chesapeake	Chesopeake (Devon Enec) 11 14 1016 \$ 850 22		Pure Res 75% Grt Westrn 25% (Devon, et al.) 3 colors	(Tom Brown, etal) page 4 1 95 65441	s / -
114991 M.W. Wilson 250 gg 1500-580	\$ 850.03	\$850 SE FO 3140 AME 12	190348 190348	Pure Res	"/
(Dever) DA 1-15 da			190.55		
Compried 20	8 HL 21	22	23	24	
The	MAT				
ntai Xay	MIDLAND ST			(ACTIVITY)	\ \ \ \ \ \ \ \ \ \ \ \ \ \ \ \ \ \ \ \
Devontner.	MIDLA		Opvorten Devon Alean Oreen	4. S. Cabal En.	1 MILE RADIUS
SIN BUL D U.S. D BIR	U.S	U. S. 04 22.	- Opvorten U S IN :	16Md - # 8HL 2	
Chesapeake Oxy	Chesopeake	11127	Devon, etul @	(Tom Broad To)	1
114 991 1 70 99	Cnesopeake (Devon Ener.) II : 1 : 2014 II : 4 : 850 oo	Devon.etal 3 1 2008 100569	1 / 8	Grt. Wester Drig. O	
\$250 00 L	\$ 850 00	45 22	100568	MONI IN IN CIA	A
(Dulmi				TANDALINE ON	
16-167 (ed 29	28	27	26	25 Grangland	
TO 05 562 an apr Disc				FIR CONTROVER	,
	1510511111	A IMELL NIC	DUDY 0 FEB 00	NA #70411	
	LEASE NAME		RUBY 2 FED CO	JM #/U4H	-
SCALE: NTS	#704H LATITUDE	N 32.0789734	#704H LONGITUE	DE W 103.4418610) -]

ALL BEARINGS, DISTANCES, AND COORDINATE VALUES CONTAINED HEREON ARE GRID BASED UPON THE NEW MEXICO STATE PLANE COORDINATE SYSTEM, EAST ZONE OF THE NORTH AMERICAN DATUM 1927, U.S. SURVEY FEET

THIS EASEMENT/SERVITUDE LOCATION SHOWN HEREON HAS BEEN SURVEYED ON THE GROUND UNDER MY SUPERVISION AND PREPARED ACCORDING TO THE EVIDENCE FOUND AT THE TIME OF SURVEY, AND DATA PROVIDED BY EOG RESOURCES, INC. THIS CERTIFICATION IS MADE AND LIMITED TO THOSE PERSONS OR ENTITIES SHOWN ON THE FACE OF THIS PLAT AND IS NON-TRANSFERABLE. THIS SURVEY IS CERTIFIED FOR THIS TRANSACTION ONLY.

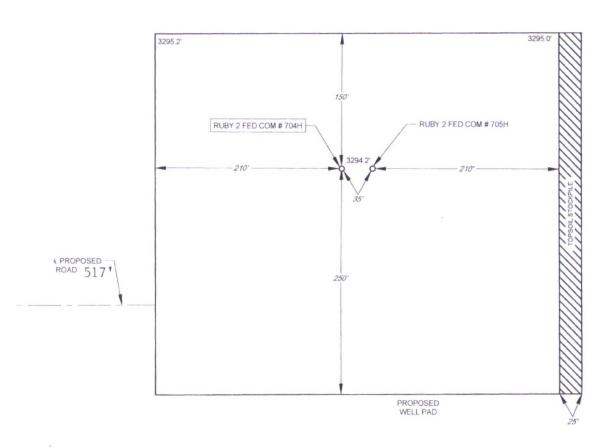






SECTION 2, TOWNSHIP 26-S, RANGE 34-E, N.M.P.M. LEA COUNTY, NEW MEXICO

DETAIL VIEW SCALE: 1" = 100"



LEASE NAME & WELL NO.: _______ RUBY 2 FED COM #704H #704H LATITUDE_____ N 32.0789734 #704H LONGITUDE_____ W 103.4418610

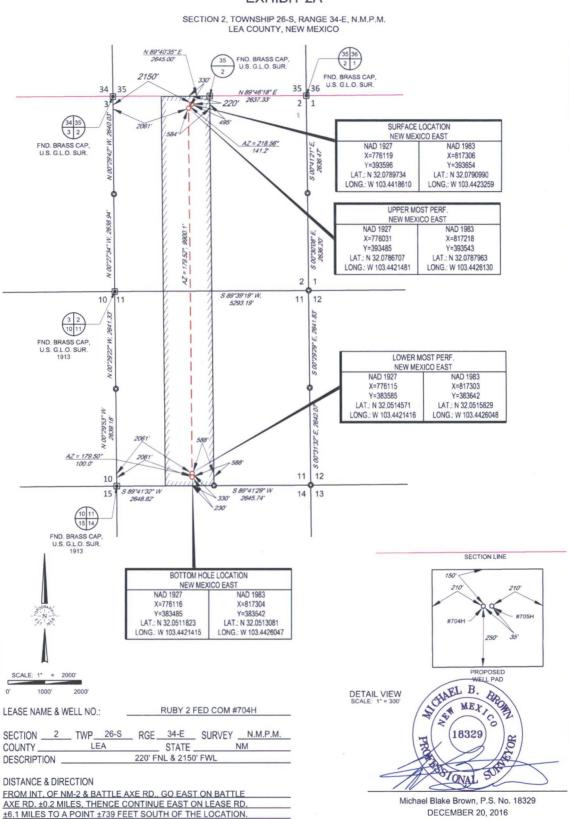


ALL BEARINGS, DISTANCES, AND COORDINATE VALUES CONTAINED HEREON ARE GRID BASED UPON THE NEW MEXICO STATE PLANE COORDINATE SYSTEM, EAST ZONE OF THE NORTH AMERICAN DATUM 1927, U.S. SURVEY FEET

NORTH AMERICAN DATUM 1927, U.S. SURVEY FEET THIS PROPOSED PAD SITE LOCATION SHOWN HEREON HAS BEEN SURVEYED ON THE GROUND UNDER MY SUPERVISION AND PREPARED ACCORDING TO THE EVIDENCE FOUND AT THE TIME OF SURVEY. AND DATA PROVIDED BY EOG RESOURCES, INC. THIS CERTIFICATION IS MADE AND LIMITED TO THOSE PERSONS OR ENTITIES SHOWN ON THE FACE OF THIS PLAT AND IS NON-TRANSFERABLE. THIS SURVEY IS CERTIFIED FOR THIS TRANSACTION ONLY.







ALL BEARINGS, DISTANCES, AND COORDINATE VALUES CONTAINED HEREON ARE GRID BASED UPON THE NEW MEXICO STATE PLANE COORDINATE SYSTEM, EAST ZONE OF THE NORTH AMERICAN DATUM 1927, U.S. SURVEY FEET

THIS EASEMENT/SERVITUDE LOCATION SHOWN HEREON HAS BEEN SURVEYED ON THE GROUND UNDER MY SUPERVISION AND PREPARED ACCORDING TO THE EVIDENCE FOUND AT THE TIME OF SURVEY, AND DATA PROVIDED BY EGO RESOURCES, NO. THIS CERTIFICATION BY ADDE AND ALMITED TO THOSE PERSONS OR ENTITIES SHOWN ON THE FACE OF THIS PLAT AND IS NON-TRANSFERABLE. THIS SURVEY IS CERTIFIED FOR THIS TRANSFORTON ONLY.



Exhibit 4 EOG Resources Ruby 2 Fed Com #704H

Well Site Diagram

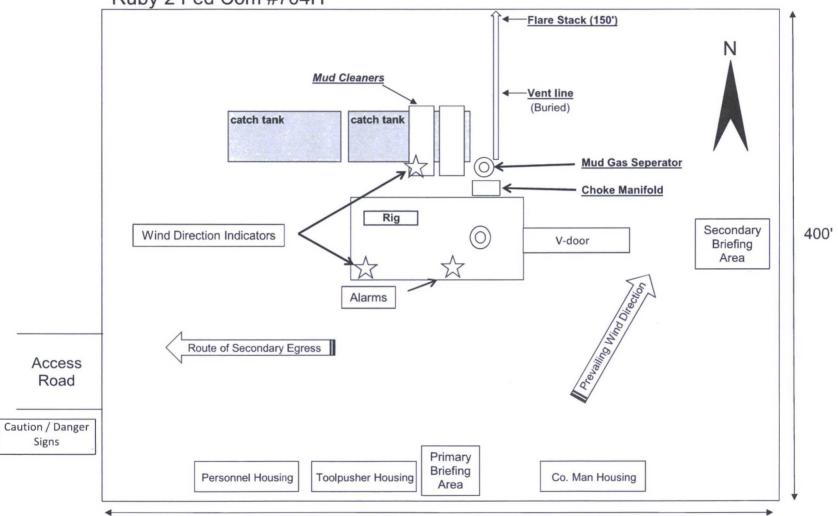
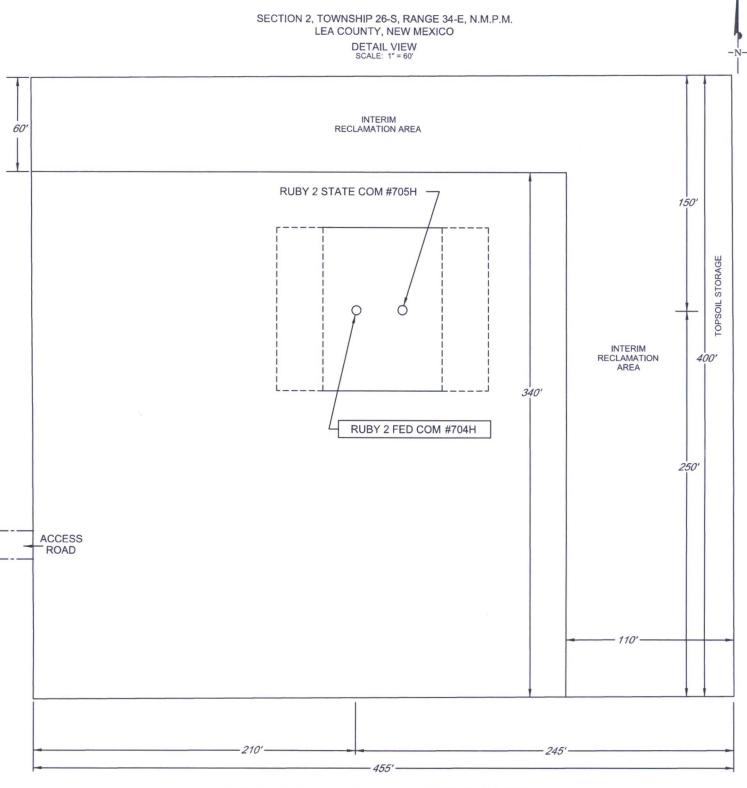
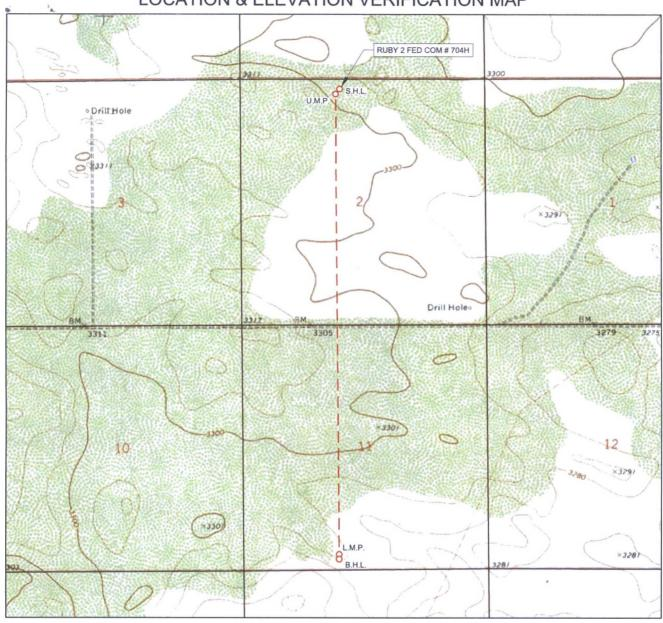


EXHIBIT 2C RECLAMATION AND FACILITY DIAGRAM - PRODUCTION FACILITIES DIAGRAM



LEASE NAME & WELL NO.: _____RUBY 2 FED COM #704H #704H LATITUDE ____N 32.0789734 ____ #704H LONGITUDE ____W 103.4418610

LOCATION & ELEVATION VERIFICATION MAP



eog resources, inc.

LEASE NAME & WELL NO.: RUBY 2 FED COM #704H

 SECTION
 2
 TWP
 26-S
 RGE
 34-E
 SURVEY
 N.M.P.M.

 COUNTY
 LEA
 STATE
 NM
 ELEVATION
 3294'

 DESCRIPTION
 220' FNL & 2150' FWL

LATITUDE ____ N 32.0789734 ____ LONGITUDE ___ W 103.4418610



THIS EASEMENT/SERVITUDE LOCATION SHOWN HEREON HAS BEEN SURVEYED ON THE GROUND UNDER MY SUPERVISION AND PREPARED ACCORDING TO THE EVIDENCE FOUND AT THE TIME OF SURVEY, AND DATA PROVIDED BY EOG RESOURCES, INC. THIS CERTIFICATION IS MADE AND LIMITED TO THOSE PERSONS OR ENTITIES SHOWN ON THE FACE OF THIS PLAT AND IS NON-TRANSFERABLE. THIS SURVEY IS CERTIFIED FOR THIS TRANSACTION ONLY.

ALL BEARINGS, DISTANCES, AND COORDINATE VALUES CONTAINED HEREON ARE GRID BASED UPON THE NEW MEXICO STATE PLANE COORDINATE SYSTEM, EAST ZONE OF THE NORTH AMERICAN DATUM 1927, U.S. SURVEY FEET.



EXHIBIT 2 VICINITY MAP

B													
		Resour	ce Ln			Bar	tle Axe Rd	X					
35	36	31	32	33	34	35	36 Rd	31	32	33	34	35	3
2	1	6	5	4	3	2	Madera Rd	6	5	4	3	2	
11	7/	150' 210'	ION LINE		Co RG 2	11	12	7	8	9	10	11	1
14	7	#704H	29	705H	15	14	13	18	17	16 C	15	14	
23	-1		250' 35'	/	/ 34 E	23	24	19	20	25S.	-35E	23	
26	25	DETA	OPOSED ELL PAD	28	27	26	25	30	29	28	27	26	
35	36	Battle Axe R	:: 1" = 300' =	33	34	SEE DETAIL	36	31	32	33	34	35	
2	1	6	5	4	3	2	RUB	Y 2 FED COM	# 704H 5	4	3	2	Antho
Dimmiddle Rd	12	7	8	9	10	11	12		8	9	10	11	
14	13	18	17	16	15	14	13	18	17	¹⁶ 26S	-35E	14	
23	24	19	20	21	-34E	23	24	19	20	203	+33E	23	
26	25	30	29	28	27	26	25	30	\$9	28	27	26	

eog resources, inc.

LEASE NAME	ELL NO.:	RUBY 2 FED COM #704H					
SECTION						N.M.P.M.	
DESCRIPTIO	N		220' FN	IL & 2150	'FWL		
DISTANCE &	DIRE	CTION					

THIS EASEMENT/SERVITUDE LOCATION SHOWN HEREON HAS BEEN SURVEYED ON THE GROUND UNDER MY SUPERVISION AND PREPARED ACCORDING TO THE EVIDENCE FOUND AT THE TIME OF SURVEY, AND DATA PROVIDED BY EOG RESOURCES, INC. THIS CERTIFICATION IS MADE AND LIMITED TO THOSE PERSONS OR ENTITIES SHOWN ON THE FACE OF THIS PLAT AND IS NON-TRANSFERABLE. THIS SURVEY IS CERTIFIED FOR THIS TRANSACTION ONLY.

FROM INT. OF NM-2 & BATTLE AXE RD., GO EAST ON BATTLE AXE RD.

±0.2 MILES, THENCE CONTINUE EAST ON LEASE RD. ±6.1 MILES TO A

POINT ±739 FEET SOUTH OF THE LOCATION.

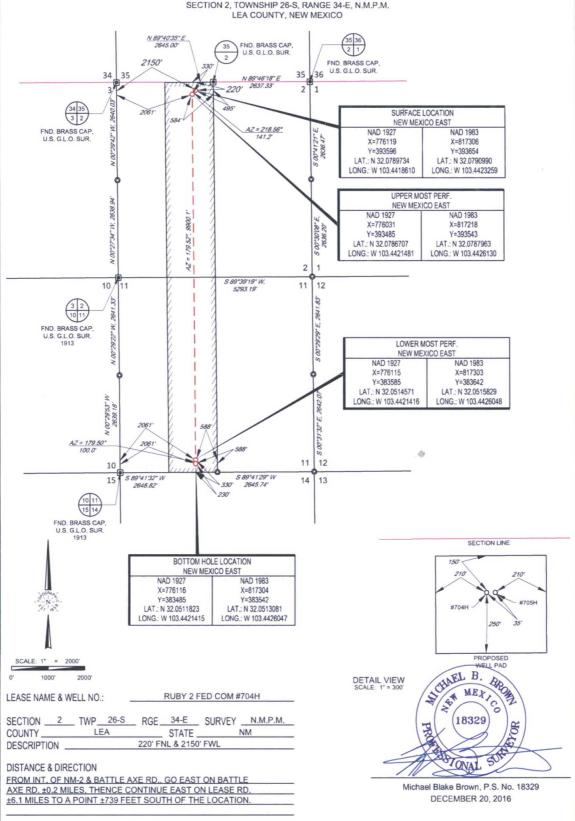
ALL BEARINGS, DISTANCES, AND COORDINATE VALUES CONTAINED HEREON ARE GRID BASED UPON THE NEW MEXICO STATE PLANE COORDINATE SYSTEM, EAST ZONE OF THE NORTH AMERICAN DATUM 1927, U.S. SURVEY FEET.







SECTION 2, TOWNSHIP 26-S, RANGE 34-E, N.M.P.M.



ALL BEARINGS, DISTANCES, AND COORDINATE VALUES CONTAINED HEREON ARE GRID BASED UPON THE NEW MEXICO STATE PLANE COORDINATE SYSTEM, EAST ZONE OF THE NORTH AMERICAN DATUM 1927, U.S. SURVEY FEET

THIS EASEMENT/SERVITUDE LOCATION SHOWN HEREON HAS BEEN SURVEYED ON THE GROUND UNDER MY SUPERVISION AND PREPARED ACCORDING TO THE EVIDENCE FOUND AT THE TIME OF SURVEY, AND DATA PROVIDED BY EOG RESOURCES, INC. THIS CERTIFICATION IS MADE AND LIMITED TO THOSE PERSONS OR ENTITIES SHOWN ON THE FACE OF THIS PLAT AND IS NON-TRANSFERABLE. THIS SURVEY IS CERTIFICATION ONLY.

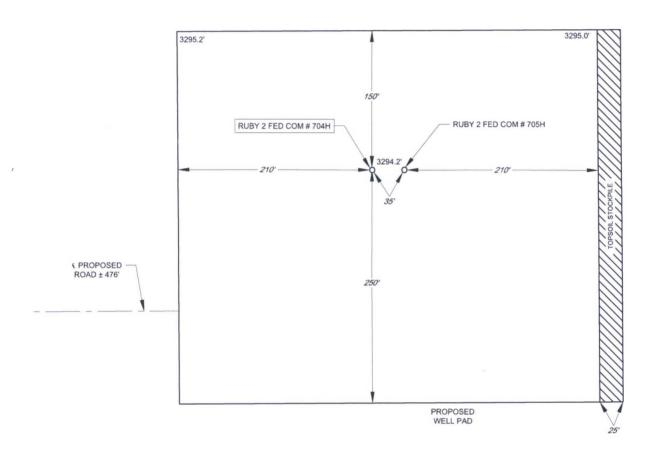


1400 EVERMAN PARKWAY, Ste. 197 • FT. WORTH, TEXAS 76140 EVERMAN PARKWAT, 38, 197 * 11, WORTH, IEANS 76140 TELEPHONE: (817) 744-7512 * FAX (817) 744-7548 2903 NORTH BIG SPRING * MIDLAND, TEXAS 79705 PHONE: (432) 682-1653 OR (800) 767-1653 * FAX (432) 682-1743 WWW.TOPOGRAPHIC.COM



SECTION 2, TOWNSHIP 26-S, RANGE 34-E, N.M.P.M. LEA COUNTY, NEW MEXICO

DETAIL VIEW SCALE: 1" = 100'




LEASE NAME & WELL NO.: ____

RUBY 2 FED COM #704H

#704H LATITUDE N 32.0789734

#704H LONGITUDE W 103.4418610

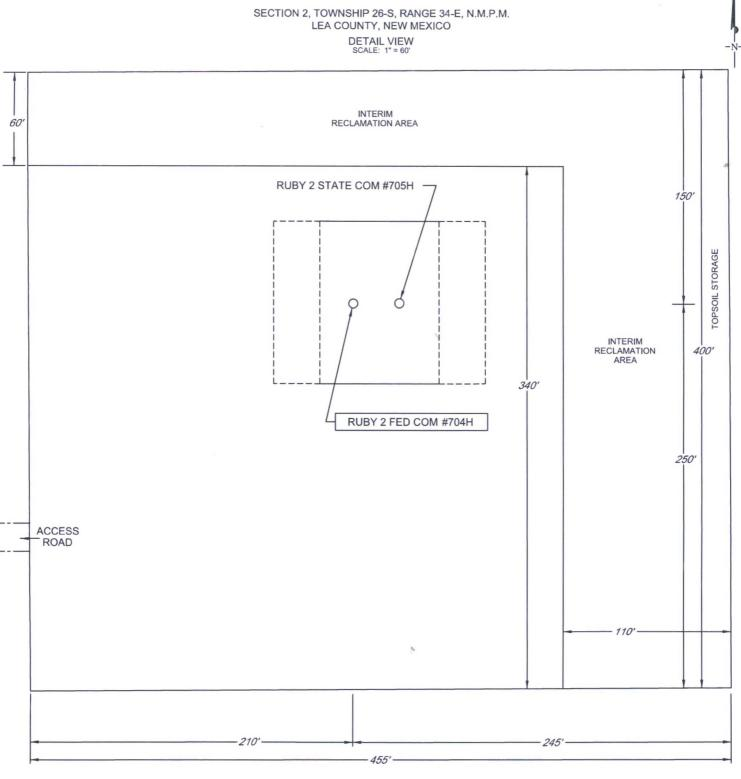


ALL BEARINGS, DISTANCES, AND COORDINATE VALUES CONTAINED HEREON ARE GRID BASED UPON THE NEW MEXICO STATE PLANE COORDINATE SYSTEM, EAST ZONE OF THE NORTH AMERICAN DATUM 1927, U.S. SURVEY FEET

THIS PROPOSED PAD SITE LOCATION SHOWN HEREON HAS BEEN SURVEYED ON THE GROUND UNDER MY SUPERVISION AND PREPARED ACCORDING TO THE EVIDENCE FOUND AT THE TIME OF SURVEY, AND DATA PROVIDED BY EGG RESOURCES, INC. THIS CERTIFICATION IS MADE AND LIMITED TO THOSE PERSONS OR ENTITIES SHOWN ON THE FACE OF THIS PLAT AND IS NON-TRANSFERABLE. THIS SURVEY IS CERTIFIED FOR THIS TRANSACTION ONLY.



EXHIBIT 2C RECLAMATION AND FACILITY DIAGRAM - PRODUCTION FACILITIES DIAGRAM



LEASE NAME & WELL NO.: _____RUBY 2 FED COM #704H #704H LATITUDE ___ N 32.0789734 #704H LONGITUDE ___ W 103.4418610

EXHIBIT 3



SECTION 2, TOWNSHIP 26-S, RANGE 34-E, N.M.P.M. LEA COUNTY, NEW MEXICO

		LEA COUN	TY, NEW MEXICO		
201-	21	22-	23	24 630 99 BHL	
EOG Res.	Continental Ethel Neton-Fed To Seco DIA 3-19-36	EOG Res.	500 Res 12 1 2004 9 4111		
y/5 ACCOUS 179 09	0/A 3-19-36	94HC 48C X	94111		1 1 1
Comerce		480.00	660.5	U.S. Mins.	
Cascade-Fed. U.S.	U.S.	U.S.	U. 7.	U.S CFL Co.(3)	
III GD-III Gooranies	500.844	roc 0	****		
763 22	EOG Res. 12 : 2004 94115	EOG Res. 12 1 · 2004 94110	EOG Res. 12 2004 94114	EOG Res. 12-1- 2004 94113	
06 Gon- zoles 5-1-2019 172445 29	330 %	480 00	445 00	540 92	1 MILE RADIUS
51-2019 172625		() () () () () () () ()			
29,30	28	27 Cont 1- Fed 105555	26	25	
	Amoco	D/A 10-11-64		Concho Res 6 1 2007 96830 310 00	
	4765500 OIA4 10 BI			310 00	l V
ant to Store U.S. of	Prichage de-Fed. U.S. 1-C6				
	0,5.	U.S.	U. S.	U. \$.	
westbrook Phillips	Mitchell Ener.	EOG Res.	EOG Res. 12 · 1 · 2004 Anchaldende 9 4114 Geof Let. Concho Res (5r Chisc) 12 · 1 · 2006 (5r Chisc) 17 1906 (5r Chisc) 17 1908 (5r Chisc)	Pauley Pet 7 M. 69 TD5795 0/18 3-17.66	\
Cant'l Fed. E-1924 (1332) (1539) (1615283) (1615283) (1615283)	92200 47 00	94114 445 <u>99</u>	9 4114 Feed (At. 4-45 95 WC Disc.	Albuquerque 7 RE Gonzales	
0615263	/ 4/2		Concho Res (5tr 0.5c) 12 1 2006 (5 tr 0.5c) 97906 (7 1.5c) 77 5,997	Albuquerque DE Gontales Stat / Brk Verleis H B P 3315	\
Q	. 53			A-4096 16	\
THE SALADO DRAW	33	Mitchell Ener	(ntitchell Ener)		1 11
(DP) UNIT		12 · 1 · 2003 98200 4799	(ntitchell Ener) (wo)	HARONIANK	32°05
SOHIO (OPER)		/		CIL Pet	
Stiene	U.S.	U.S. (Chesapeake)	S.H.L. <u>U.S.</u>	Start OAS START	
			Cartie	AND REAL PROPERTY AND REAL PRO	1
MI E Chusm Ches. T. Bates, H.H.	COO Op. Gunner-Fee	Port etcal 11 1 (015	U.M.P. Gonzales	5 · 1 · 2015	
Teroras and India		Gulf John fed -6921 (Deyon)	RUBY 2	FED COM # 704H	
144 1706 09 1 200 09 1 200 174 174 174 174 174 174 174 174 174 174		Gulf 16490 Sulf-rotes-fed 27 (Dexpn) 2 3313 15 5306 aa 5-9-51			
5	/ 4	3 o APG 5-1 · Yales Pp. Yales Pp. Conv. Pd. B. Torse.		1	
CUG OF		S.I. Yates Pet	0.6 Gonzales 5-1-2015 10-1621 11-960 15 Kirklin Drlg.		
5 1 1000 124664 14.400 €	Hill C. Mark ker "Yestes af ed" TO sage Off 40 80	\$5 Orse.	volument of the state of the s		
Din- Widdle Cti. Co.	014 4/6 60	TH AFG	10 33 01 11V	1	\
(S) U S.	U.S.	EN APG U.S.	Styre Bill in fic 89	2.0	.
BML P33A C.OG U.e.		0xy Devun, etal 8 2013 12 2004 110840 94118		Devon etal	\
733A COG Up. 51:2020 12.466A 14.460 om				100567 240 99 F1056	/\
, , , , , ,		Concho Res.	i	240 00	
Shrows -1 0		Concho Rts. Same FE Ener. 1/2 6-1-2007 98931 280 000			
Chi orer ⊕' 8	9	2 2015 2 2015 13 421 425 80	"	12	
// //	M.M.Wilson Yafes-Fed.	113421 425 <u>0</u> 2	8 10	Dusty Mac Res Todfog 12 Few TO 12 5 96	
Ø 1 Gulf for	Yafes-Fed. TD 3-490 NA 5-7-63	(Chesopeake) 1	5anto 6	0A5 9 96	
H- 01000 - 014 4 9 84	COD U.S.	U.S. gergii En SH		U S. III	
THE ASIN OSM O			DevcB.H.L.	ORML BULL BEH	1 111
Chesapeake BML	7 500 D.E Contales Gunner 10 1 2014 10708 9 6570 1417. <u>61</u>	Devari, etai 12 : 2004 94118	12 1 2CC4 94118	Devon, etal	
114 79 1 \$750 <u>00</u>	P/6 427. <u>61</u>	85 €	85 00	3 1 · 2008 100568	1 1 1
(Devon) Pago Prod.					/ .
Page Prod. Feb. 10818-158417	State	15	14	13	/
Ø151	D.E. Gonzales 10 · 1 · 2014 V · 8 571 \$427. <u>67</u>				/
	\$427. 87			Berno France	_ /
M.: Devon Wasy Peron	l 26	U.S. Rothesticke (6)	Devon En	RMR Op.	T /
TELL U.S. COMMON	USA(S) S/2			EM DO IN U.S. / O BHL	26 /
0 BHL 1 2H 2H - 3H	(Deven Ener.)	Chesopeake (Devon Ener) 11 :142 2014 Am:12	Pure Res 75% BAL O	(Tom Brown etgi)	
11 1 2015 1 7(9)	\$ 850°2	11 12 41 2014 (Am: 2) 1850 SA 50 50 50 50 50 50 50 50 50 50 50 50 50	Grt Ws+rn 25% (Devon, etal) 3 : 01 : 1008 19039	65441	s / 1
14991 M.W.Wilson 250 90 To 8900 (Dever) Dia 1-15 65		5A 9 9 91	190568	Pure Res	
Prese Free!	BHL 21	22	23	24	
10 10 00	MAP	22	23	24	
	70 0			SHYRD,	
otal nevertor	MIDLAND S		Devon		1 MILE RADIUS
OPVONENT.	Mis U.S	U. S. 1H 22	- OpvortEn US IN:	U.S. Cobal En. Algoraro-Fact P1212 16Mil - 東 BNL	14
9110,200		18 27	Devon, etul D	(ARCO) QM	
Chesapedke a 1-1-10-10-10-10-10-10-10-10-10-10-10-10-	Chesopeake (Devon Ener.) 11 - 1 - 2014 11394 485000	Devon.etal 3 1 2008 100569	Devon, etul	Grt. West n. Drig. O	1111
\$250 00 L	\$ 850,50	100569 45 22	100360 A WATER	Madera	1 1 1
(DESON)			844.75		
William Fed 29	28	27	26	25 Gright	.1
In Spr Diec				Fre Com Brown	n)
•			BUBNIC	I WIT - S EAST	<u> </u>
	LEASE NAME	& WELL NO.:	RUBY 2 FED CO)M #704H	_
	WELCH A TITLIDE	N 22 0700724	#704LLLONGITUE	OF W 103,441861	0 -N-
SCALE: NTS	#/U4H LATITUDE	N 32.0789734	#/U4H LUNGITUI	JE W 103.441001	
SCALE: NTS	#704H LATITUD <u>E</u>	N 32.0769734	_ #704H LONGITUI	<u>VV 103.4410011</u>	1

ALL BEARINGS, DISTANCES, AND COORDINATE VALUES CONTAINED HEREON ARE GRID BASED UPON THE NEW MEXICO STATE PLANE COORDINATE SYSTEM, EAST ZONE OF THE NORTH AMERICAN DATUM 1927, U.S. SURVEY FEET

THIS EASEMENT/SERVITUDE LOCATION SHOWN HEREON HAS BEEN SURVEYED ON THE GROUND UNDER MY SUPERVISION AND PREPARED ACCORDING TO THE EVIDENCE FOUND AT THE TIME OF SURVEY, AND DATA PROVIDED BY EOG RESOURCES, INC. THIS CERTIFICATION IS MADE AND LIMITED TO THOSE PERSONS OR ENTITIES SHOWN ON THE FACE OF THIS PLAT AND IS NON-TRANSFERABLE. THIS SURVEY IS CERTIFIED FOR THIS TRANSACTION ONLY.

