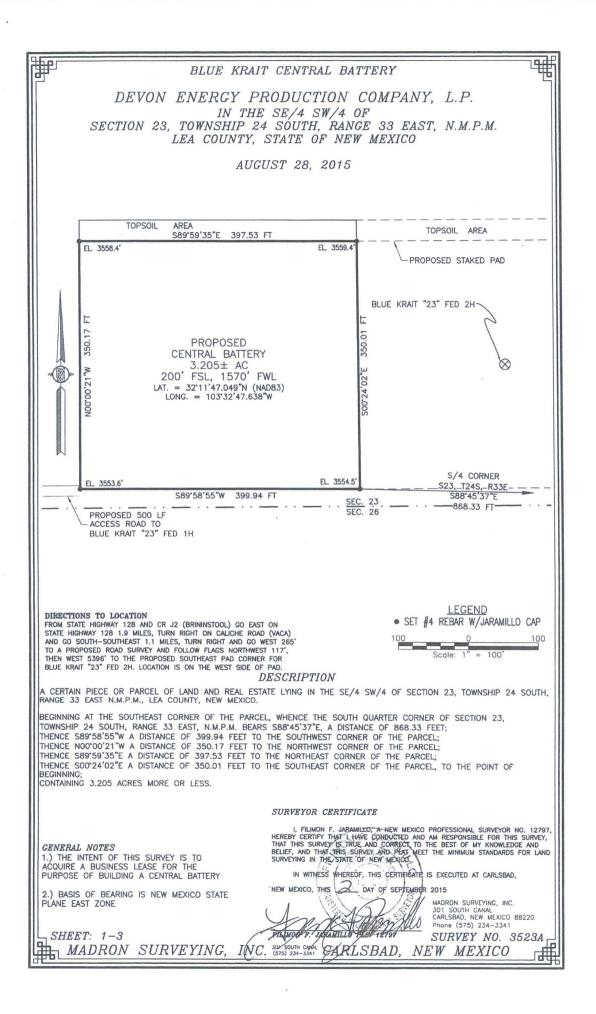
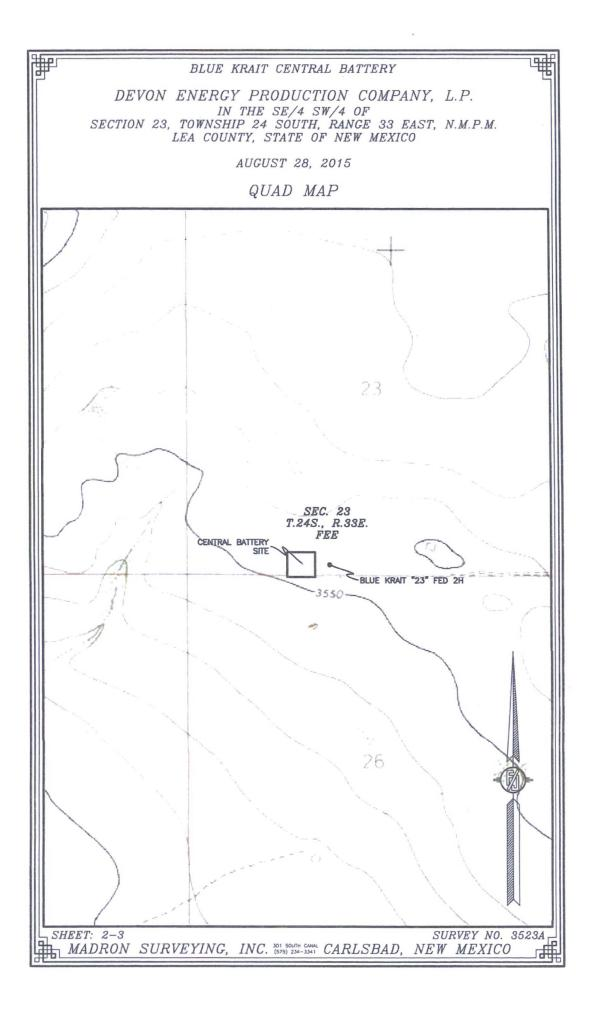
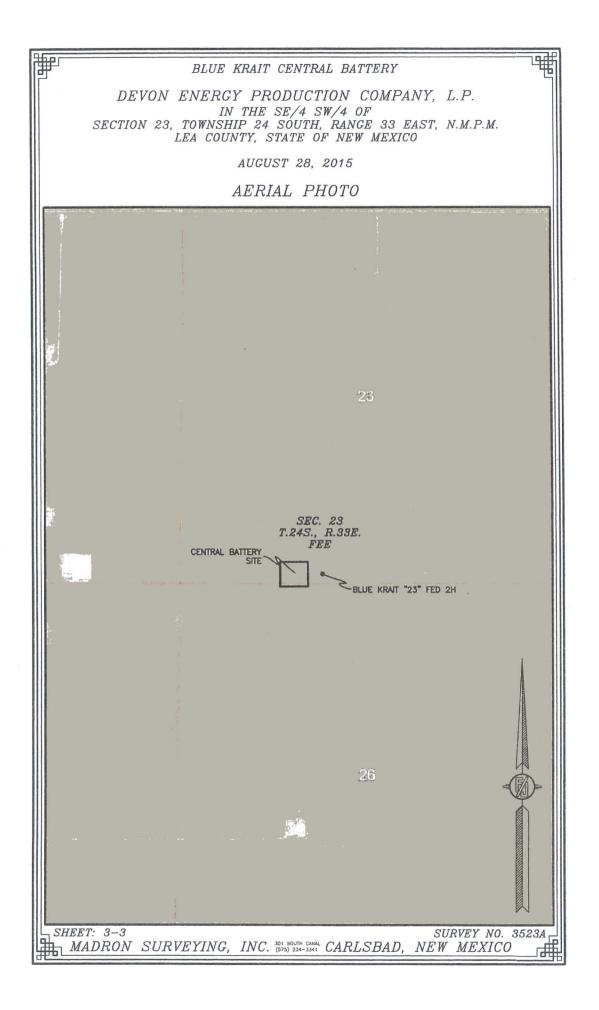
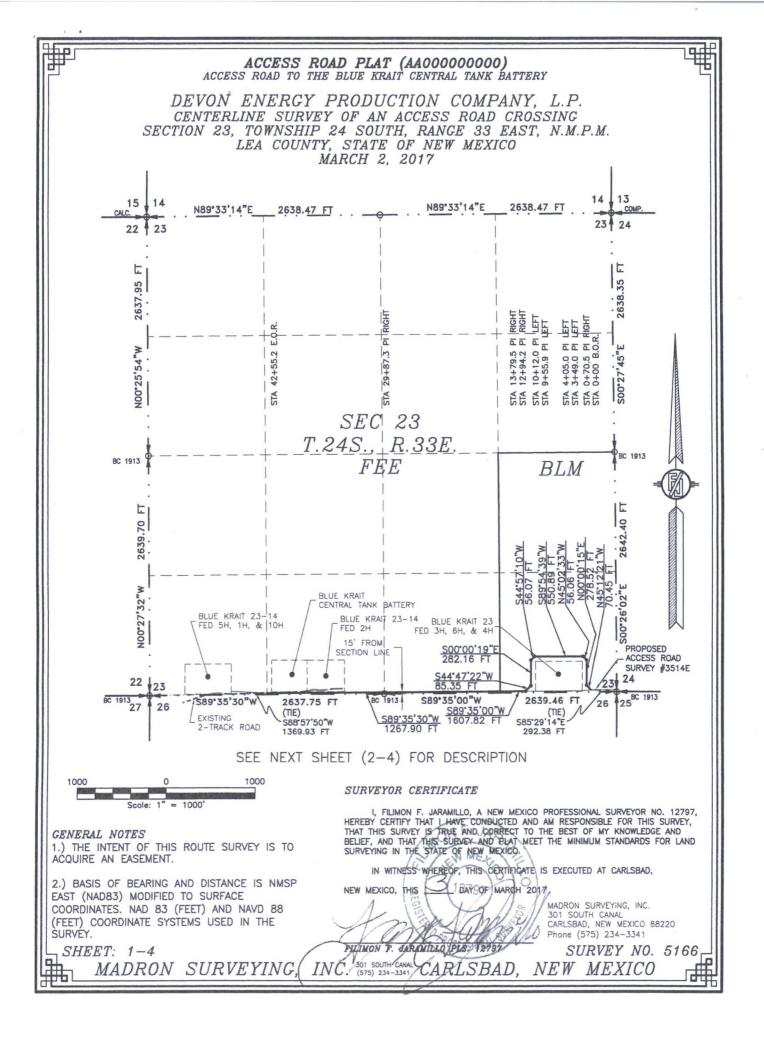
Form 3160-5 (June 2015)	UNITED STATES		OCD Hol	obs		APPROVED 0. 1004-0137		
BI	EPARTMENT OF THE I UREAU OF LAND MANA NOTICES AND REPO	GEMENT	HOBB	SOCI	5. Lease Serial No.	nuary 31, 2018		
Do not use thi	NOTICES AND REPO is form for proposals to	drill or to re	-enter an	7 2017	NMLC063798 6. If Indian, Allottee or	Tribe Name		
	II. Use form 3160-3 (AP							
SUBMIT IN T	TRIPLICATE - Other ins	tructions on	page 2 REC	EIVED	7. If Unit or CA/Agree	ment, Name and/or No.		
1. Type of Well ☑ Oil Well □ Gas Well □ Oth			8. Well Name and No. BLUE KRAIT 23-14 FED 2H					
2. Name of Operator DEVON ENERGY PRODUCT	DEAL COM		9. API Well No. 30-025-43236-00	0-X1				
3a. Address 6488 SEVEN RIVERS HIGHV ARTESIA, NM 88211	o. (include area code) 28-8429		10. Field and Pool or E RED HILLS	xploratory Area				
4. Location of Well (Footage, Sec., T	., R., M., or Survey Description)			11. County or Parish, S	State		
Sec 23 T24S R33E SESW 20			LEA COUNTY, NM					
12. CHECK THE AL	PPROPRIATE BOX(ES)	TO INDICA	TE NATURE O	F NOTICE,	REPORT, OR OTH	ER DATA		
TYPE OF SUBMISSION			TYPE OF	FACTION				
Notice of Intent	Acidize	Dee	epen	Product	ion (Start/Resume)	UWater Shut-Off		
□ Subsequent Report	Alter Casing		Iraulic Fracturing	C Reclam		Well Integrity		
	Casing Repair	_	v Construction	Recomp		Other Change to Original A		
☐ Final Abandonment Notice	 Change Plans Convert to Injection 	_	g and Abandon g Back	U Vater I	rarily Abandon Disposal	PD		
testing has been completed. Final Abandonment Notices must be filed only after all requirements, including reclamation, have been completed and the operator has determined that the site is ready for final inspection. Devon Energy Production Co., L.P. respectfully requests approval to change the access road. The proposed access road incudes a temporary road going around the Blue Krait 23 Fed 3H / 4H / 6H pad. The currently approved road passes through the Blue Krait 23 Fed 3H / 4H / 6H pad. This would be a safety issue during drilling process as traffic would have to drive through the pad to access the CTB to the west. The proposed temporary road that wraps around the pad would resolve the safety issue. Please see attached revised plats for CTB and CTB access road.								
14. I hereby certify that the foregoing is	s true and correct.	VSE	Existing	Qr.	4)			
	Electronic Submission # For DEVON ENER	GY PRODUCT	ION COM LP, ser	nt to the Hob	bs			
Name (Printed/Typed) REBECC/	nmitted to AFMSS for proc A DEAL	essing by PRI		ATORY AN				
Signature (Electronic Submission)			Date 03/06/2017					
	THIS SPACE FO	OR FEDER/	AL OR STATE					
_Approved By	Myb-T		Title far	FIELD M	ANAGER	Date		
Conditions of approval, if any, are attache certify that the applicant holds legal or equivalent which would entitle the applicant to condu-	d. Approval of this notice does uitable title to those rights in th act operations thereon.	s not warrant or e subject lease	Office C	ARLSBAD	FIELD OFFICE			
Title 18 U.S.C. Section 1001 and Title 43 States any false, fictitious or fraudulent				willfully to m	ake to any department or	agency of the United		
(Instructions on page 2) ** BLM REV	ISED ** BLM REVISE	D ** BLM R	EVISED ** BLN	I REVISE	O ** BLM REVISE	D**		
					١			









ACCESS ROAD PLAT (AA000000000) ACCESS ROAD TO THE BLUE KRAIT CENTRAL TANK BATTERY

DEVON ENERGY PRODUCTION COMPANY, L.P. CENTERLINE SURVEY OF AN ACCESS ROAD CROSSING SECTION 23, TOWNSHIP 24 SOUTH, RANGE 33 EAST, N.M.P.M. LEA COUNTY, STATE OF NEW MEXICO MARCH 2, 2017

DESCRIPTION

A STRIP OF LAND 20 FEET WIDE CROSSING BUREAU OF LAND MANAGEMENT AND FEE LAND IN SECTION 23, TOWNSHIP 24 SOUTH, RANGE 33 EAST, N.M.P.M., LEA COUNTY, STATE OF NEW MEXICO AND BEING 10 FEET EACH SIDE OF THE FOLLOWING DESCRIBED CENTERLINE SURVEY:

BEGINNING AT A POINT WITHIN THE SE/4 SE/4 OF SAID SECTION 23, TOWNSHIP 24 SOUTH, RANGE 33 EAST, N.M.P.M., WHENCE THE SOUTHEAST CORNER OF SAID SECTION 23, TOWNSHIP 24 SOUTH, RANGE 33 EAST, N.M.P.M. BEARS S85'29'14"E, A DISTANCE OF 292.38 FEET:

292.38 FEET; THENCE N45'12'21"W A DISTANCE OF 70.45 FEET TO AN ANGLE POINT OF THE LINE HEREIN DESCRIBED; THENCE N45'02'33"W A DISTANCE OF 278.52 FEET TO AN ANGLE POINT OF THE LINE HEREIN DESCRIBED; THENCE N45'02'33"W A DISTANCE OF 56.06 FEET TO AN ANGLE POINT OF THE LINE HEREIN DESCRIBED; THENCE S89'54'39"W A DISTANCE OF 550.89 FEET TO AN ANGLE POINT OF THE LINE HEREIN DESCRIBED; THENCE S44'57'10"W A DISTANCE OF 56.07 FEET TO AN ANGLE POINT OF THE LINE HEREIN DESCRIBED; THENCE S00'00'19"E A DISTANCE OF 282.16 FEET TO AN ANGLE POINT OF THE LINE HEREIN DESCRIBED; THENCE S44'47'22"W A DISTANCE OF 282.16 FEET TO AN ANGLE POINT OF THE LINE HEREIN DESCRIBED; THENCE S44'47'22"W A DISTANCE OF 85.35 FEET TO AN ANGLE POINT OF THE LINE HEREIN DESCRIBED; THENCE S44'47'22"W A DISTANCE OF 1607.82 FEET TO AN ANGLE POINT OF THE LINE HEREIN DESCRIBED; THENCE S89'35'00"W A DISTANCE OF 1607.82 FEET TO AN ANGLE POINT OF THE LINE HEREIN DESCRIBED; THENCE S89'35'00"W A DISTANCE OF 1267.90 FEET THE TERMINUS OF THIS CENTERLINE SURVEY, WHENCE THE SOUTHWEST CORNER OF SAID SECTION 23, TOWNSHIP 24 SOUTH, RANGE 33 EAST, N.M.P.M. BEARS S88'57'50"W, A DISTANCE OF 1369.93 FEET;

SAID STRIP OF LAND BEING 4255.22 FEET OR 257.89 RODS IN LENGTH, CONTAINING 1.954 ACRES MORE OR LESS AND BEING ALLOCATED BY FORTIES AS FOLLOWS:

SE/4 SE/4	1667.59 L.F.	101.07 RODS	0.766 ACRES	BLM
SW/4 SE/4	1319.73 L.F.	79.98 RODS	0.606 ACRES	FEE
SE/4 SW/4	1267.90 L.F.	76.84 RODS	0.582 ACRES	FEE

l	SURVEYOR CERTIFICATE	
	GENERAL NOTES 1.) THE INTENT OF THIS ROUTE SURVEY IS TO ACQUIRE AN EASEMENT. I, FILMON F. JARAMILLO, A NEW MEXICO PROFESSIONAL SURVEYOR NO. 12797, HEREBY CERTIFY THAT I HAVE CONDUCTED AND AM RESPONSIBLE FOR THIS SURVEY, THAT THIS SURVEY IS TRUE AND CORRECT TO THE BEST OF MY KNOWLEDGE AND BELIEF, AND THAT THIS SURVEY AND PLAT MEET THE MINIMUM STANDARDS FOR LAND SURVEYING IN THE STATE OF NEW MEXICO. IN WITNESS WHEREOF, THIS CERTIFICATE IS EXECUTED AT CARLSBAD,	
	2.) BASIS OF BEARING AND DISTANCE IS NMSP EAST (NAD83) MODIFIED TO SURFACE COORDINATES. NAD 83 (FEET) AND NAVD 88 (FEET) COORDINATE SYSTEMS USED IN THE SURVEY.	
	SHEET: 2-4 FILMON P. JARAMICHO FIS. (2797 SURVEY NO. 5166	
	MADRON SURVEYING, INC. 1575) 234-3341 CARLSBAD, NEW MEXICO	

