District I 1625 N. French Dr., Hobbs, NM 88240 Phone: (575) 393-6161 Fax: (575) 393-0720 District II 811 S. First St., Artesia, NM 88210 Phone: (575) 748-1283 Fax: (575) 748-9720 District III 1000 Rio Brazos Road, Aztec, NM 87410 Phone: (505) 334-6178 Fax: (505) 334-6170 District IV 1220 S. St. Francis Dr., Santa Fe, NM 87505 Phone: (505) 476-3460 Fax: (505) 476-3462

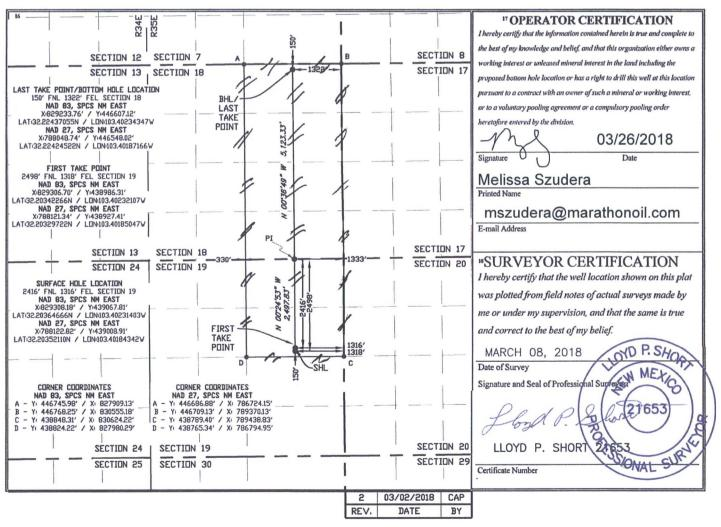
State of New Mexico Energy, Minerals & Natural Resources Department OIL CONSERVATION DIVISION 1220 South St. Francis Dr. Santa Fe, NM 87505

Form C-102 Revised August 1, 2011 Submit one copy to appropriate District Office

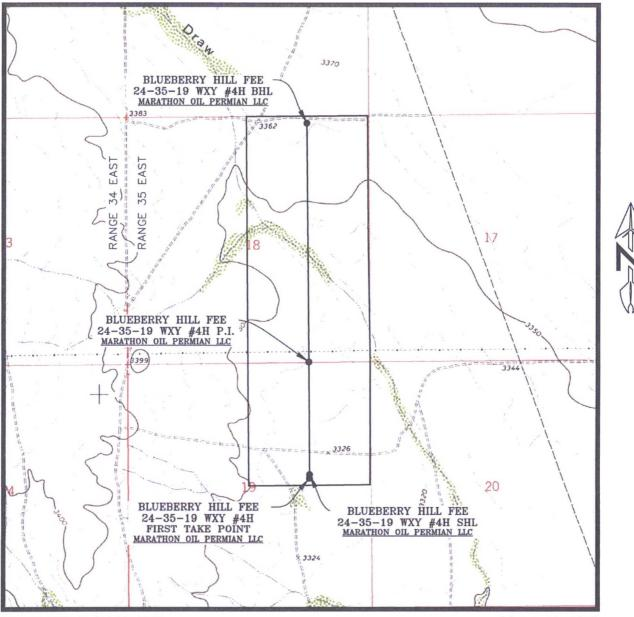
AMENDED REPORT

WELL LOCATION AND ACREAGE DEDICATION PLAT											
		-	² Pool Code		³ Pool Name						
10-015- 4466B				98098	3	WC-025 G-09 5243532M; \				FBONE	
⁴ Property Code				⁵ Property Name					9 Well Number		
32110	68	BLUEBERRY HILL FEE 24-35-19 WXY						4H			
⁷ OGRID		[#] Operator Name							⁹ Elevation		
37209		MARATHON OIL PERMIAN LLC						3337'			
Surface Location											
UL or lot no.	Section	Township	Range	Lot Idn	Feet from the	North/South line	Feet from the	East	/West line	County	
Н	19	24S	35E		2416	NORTH	1316	EAS	ST	LEA	
"Bottom Hole Location If Different From Surface											
UL or lot no.	Section	Township	Range	Lot Idn	Feet from the	North/South line	Feet from the	East	/West line	County	
В	18	24S	35E		150	NORTH	1322	EAS	ST	LEA	
¹² Dedicated Acres	13 Joint of	r Infill ¹⁴ C	onsolidation	ation Code ¹⁵ Order No.							
480.00											

No allowable will be assigned to this completion until all interests have been consolidated or a non-standard unit has been approved by the division.

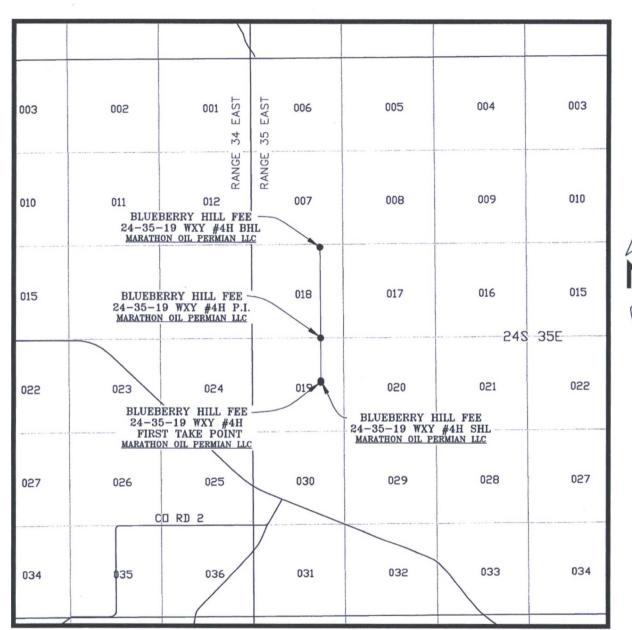


LOCATION VERIFICATION MAP



SEC. 19 TWP. 24-S RGE. 35-E SURVEY: N.M.P.M. COUNTY: LEA DESCRIPTION: 2416' FNL & 1316' FEL ELEVATION: 3337' OPERATOR: MARATHON OIL PERMIAN LLC LEASE: BLUEBERRY HILL FEE 24-35-19 U.S.G.S. TOPOGRAPHIC MAP: WOODLEY FLATS, N.M. SCALE: 1" = 2000' CONTOUR INTERVAL = 10'

PREPARED BY: R-SQUARED GLOBAL, LLC 1309 LOUISVILLE AVENUE, MONROE, LA 71201 318-323-6900 OFFICE JOB No. R3837_003



VICINITY MAP

SEC. 19 TWP. 24-S RGE. 35-E SURVEY: N.M.P.M. COUNTY: LEA DESCRIPTION: 2416' FNL & 1316' FEL ELEVATION: 3337' OPERATOR: MARATHON OIL PERMIAN LLC LEASE: BLUEBERRY HILL FEE 24-35-19 U.S.G.S. TOPOGRAPHIC MAP: WOODLEY FLATS, N.M. SCALE: 1" = 1 MILE

PREPARED BY: R-SQUARED GLOBAL, LLC 1309 LOUISVILLE AVENUE, MONROE, LA 71201 318-323-6900 OFFICE JOB No. R3837_003